

Agreement No. CE 60/2017 (EP)

Environmental Team for Tung Chung New Town Extension (East) -Design and Construction

Monthly Environmental Monitoring & Audit Report for May 2019

June 2019

ERM

2507, 25/F One Harbourfront 18 Tak Fung Street Hunghom, Kowloon Hong Kong T: 2271 3000 F: 2723 5660 www.erm.com



Agreement No. CE60/2017 (EP) Environmental Team for Tung Chung New Town Extension (East) – Design and Construction

Monthly Environmental Monitoring & Audit Report for May 2019

Revision 1

Document Code: 0445700_Monthly EM&A May 19_v1.docx

Environmental Resources Management

2507, 25/F, One Harbourfront 18 Tak Fung Street Hunghom, Kowloon Hong Kong

Telephone: (852) 2271 3000 Facsimile: (852) 2723 5660 E-mail: post.hk@erm.com http://www.erm.com

Client:		Projec	t No:			
Civil Enç	gineering and Development Department	0445	700			
Summary		Date:				
· · · · · · · · · · · · · · · · ·			ne 201	a		
			ved by:			
		Аррго	ved by.	. /	7	
This docu	ument presents the Monthly EM&A Report for May 2019 for	1				
	nental Team for Tung Chung New Town Extension (East) –					
	nd Construction (Agreement No. CE 60/2017 [EP]).					
	(· g. · · · · · · · · · · · · · · · · ·	Craig A. Reid				
		_		ג		
		Partne	er	-		
1	Monthly EM&A Report (for May 2019)	Var	RC/	'JT	CAR	14/6/19
Revision	Description	Ву	Chec	ked	Approved	Date
This report has been prepared by Environmental Resources Management the trading name of 'ERM Hong-Kong, Limited', with all reasonable skill, care and diligence within the terms		Distrib	ution			BSI ~
	act with the client, incorporating our General Terms and Conditions of Business account of the resources devoted to it by agreement with the client.		lt			
and taking a	coount of the resources devoted to it by agreement with the client.	Ш	Interna	I		AS 18001:2007 e No. OHS 515956
We disclaim any responsibility to the client and others in respect of any matters outside the scope of the above.		\boxtimes	Public			BSI
This report is confidential to the client and we accept no responsibility of whatsoever nature to third parties to whom this report, or any part thereof, is made known. Any such party relies on the report at their own risk.			Confide	entia		9 9001 : 2008 ate No. FS 32515
	·					





Tung Chung New Town Extension

Environmental Certification Sheet for Environmental Permit No. EP-519/2016

Reference Document/Plan

Document/Plan to be Certified: Monthly Environmental Monitoring & Audit Report for

May 2019 (Revision 1)

Date of Report: 14 June 2019

Reference EP Condition

Environmental Permit Condition: Condition 3.5

The Permit Holder shall submit 4 hard copies and 1 electronic copy of Monthly EM&A Reports for the construction stage of the Project to the Director, within 2 weeks after the end of the reporting month. The monthly EM&A Reports shall include an executive summary of all environmental audit results, together with actions taken in the event of non-compliance (exceedances) of the environmental quality performance limits (Action and Limit Levels), complaints received and emergency events relating to violation of environmental legislation (such as illegal dumping and landfilling). The submissions shall be certified by the ET Leader and verified by the IEC as having complied with the requirements as set out in the updated EM&A Manual before submission to the Director. Additional copies of the Monthly EM&A Reports shall be provided upon request by the Director.

ET Certification

I hereby certify that the above referenced document/plan complies with the above referenced condition of EP-519/2016

/we

Jovy Tam

Environmental Team Leader

Date:

14 June 2019





43/F, AIA Kowloon Tower, 100 How Ming Street, Kwun Tong, Hong Kong 博威工程顧問有限公司

> 香港九龍觀塘巧明街 100號友邦九龍大樓 43樓 Tel 電話 +852 2601 1000 • Fax 傳真 +852 2601 3988 Email 電郵 bvhk@bv.com

OUR REF 198377-0140

YOUR REF

DATE 14 June 2019

Sustainable Lantau Office Civil Engineering and Development Department 13/F, North Point Government Offices 333 Java Road, North Point Hong Kong

For the attention of Mr. S.K. LO / Mr. K.T. WO

Dear Sir,

Agreement No. CE 59/2017 (EP)
Independent Environmental Checker for Tung Chung New Town Extension – Investigation

Monthly Environmental Monitoring & Audit Report for May 2019

We refer to the Monthly Environmental Monitoring & Audit Report for May 2019 for Tung Chung New Town Extension (East) dated 14 June 2019 and certified by the Environmental Team Leader on 14 June 2019. Please note the submission is hereby verified, in accordance with the requirement stipulated in Condition 3.5 of EP-519/2016.

Should you have any query, please feel free to contact the undersigned at 2608 7314 (chuawo@bv.com) or our Ivan Ting at 9222 9490 (iec.tcnte@gmail.com).

Yours faithfully, for and on behalf of BLACK & VEATCH HONG KONG LIMITED

MANUEL CHUA

INDEPENDENT ENVIRONMENTAL CHECKER

cc: ET Leader – ERM (Attn: Mr. Jovy Tam) [by Email: jovy.tam@erm.com]

Project Manager / TCE - AECOM (Attn: Mr. Chris Cheung) [by Email: sreg1@tce-

aecom.com



CONTENTS

	ABBREVIATIONS	1
	EXECUTIVE SUMMARY	1
1	INTRODUCTION	1
1.1	BACKGROUND	1
1.2	SCOPE OF THE EM&A REPORT	2
1.3	ORGANIZATION STRUCTURE	2
1.4	SUMMARY OF CONSTRUCTION WORKS	3
1.5	SUMMARY OF EM&A PROGRAMME REQUIREMENTS	5
1.6	STATUS OF STATUTORY ENVIRONMENTAL COMPLIANCE WITH THE	
	Environmental Permit	7
1.7	STATUS OF OTHER STATUTORY ENVIRONMENTAL REQUIREMENTS	7
2	EM&A RESULTS FOR TUNG CHUNG EAST	8
2.1	AIR QUALITY	8
2.2	Noise Monitoring	9
2.3	WATER QUALITY MONITORING	11
2.4	SOFT SHORE ECOLOGICAL MONITORING	14
2.5	EM&A SITE INSPECTION	14
2.6	Waste Management Status	15
2.7	IMPLEMENTATION STATUS OF ENVIRONMENTAL MITIGATION MEASURES	16
2.8	SUMMARY OF EXCEEDANCES OF THE ENVIRONMENTAL QUALITY PERFORMAN	NCE
	LIMIT	16
2.9	SUMMARY OF COMPLAINTS, NOTIFICATION OF SUMMONS AND SUCCESSFUL	
	Prosecutions	16
3	FUTURE KEY ISSUES	19
3.1	CONSTRUCTION PROGRAMME FOR THE COMING MONTH	19
3.2	MONITORING SCHEDULE FOR THE COMING MONTH	20
4	CONCLUSION AND RECOMMENDATION	21

ANNEXES

ANNEX A	PROJECT ORGANISATION
ANNEX B	ENVIRONMENTAL MITIGATION IMPLEMENTATION SCHEDULE
ANNEX C	STATUS OF SUBMISSIONS AND IMPLEMENTATION STATUS OF MITIGATION MEASURES UNDER EP
ANNEX D	STATUS OF STATUTORY ENVIRONMENTAL REQUIREMENTS
ANNEX E	AIR QUALITY
ANNEX E1	CALIBRATION CERTIFICATES
ANNEX E2	MONITORING SCHEDULE
ANNEX E3	MONITORING RESULTS
ANNEX E4	EVENT AND ACTION PLAN
ANNEX F	NOISE
ANNEX F1	CALIBRATION CERTIFICATES
ANNEX F2	MONITORING SCHEDULE
ANNEX F3	MONITORING RESULTS
ANNEX F4	EVENT AND ACTION PLAN
ANNEX G	WATER QUALITY
ANNEX G1	CALIBRATION CERTIFICATES
ANNEX G2	MONITORING SCHEDULE
ANNEX G3	MONITORING RESULTS
ANNEX G4	EVENT AND ACTION PLAN
ANNEX H	CUMULATIVE STATISTICS ON EXCEEDANCES, ENVIRONMENTAL COMPLAINTS, NOTIFICATION OF SUMMONS AND STATUS OF PROSECUTIONS

ANNEX I MONITORING SCHEDULE FOR THE NEXT REPORTING PERIOD

ABBREVIATIONS

C&D	Construction and Demolition
CAP	Contamination Assessment Plan
CEDD	Civil Engineering and Development Department
CWD	Chinese White Dolphin
DCM	Deep Cement Mixing
DO	Dissolved Oxygen
EIA	Environmental Impact Assessment
EIAO	Environmental Impact Assessment Ordinance
EIS	Ecologically Important Stream
EM&A	Environmental Monitoring and Audit
EP	Environmental Permit
EPD	Environmental Protection Department
ER	Engineer's Representative
ERM	ERM-Hong Kong, Limited
ET	Environmental Team
HVS	High Volume Sampler
IEC	Independent Environmental Checker
PDA	Planned Development Area
PME	Powered Mechanical Equipment
QPME	Quality Powered Mechanical Equipment
RAP	Remediation Action Plan
RR	Remediation Report
SS	Suspended Solid
TCB	Tung Chung Bay
TCE	Tung Chung East
TCNTE	Tung Chung New Town Extension
TCW	Tung Chung West
The Project	Tung Chung New Town Extension (East)
THW	Tai Ho Wan
TSP	Total Suspended Particulate
	Updated Environmental Monitoring and Audit Manual
Updated	for Tung Chung New Town Extension prepared by ERM
EM&A Manual	under Agreement No. CE 60/2017 (EP) and deposited to
	EPD under Environmental Permit No. EP-519/2016

EXECUTIVE SUMMARY

Tung Chung New Town Extension (TCNTE) is one of the major initiatives under the Government's multi-pronged approach to increase land supply to meet Hong Kong's medium- to long-term needs for housing, economic and social developments. The Environmental Impact Assessment (EIA) Report for TCNTE (Register No. AEIAR-196/2016) was approved on 8 April 2016 and the Environmental Permit (EP) No. EP-519/2016, covering the construction and operation of TCNTE, was granted on 9 August 2016. The EIA Report and EP cover both Tung Chung East (TCE) and Tung Chung West (TCW). ERM-Hong Kong, Limited (ERM) is commissioned to undertake the role of Environmental Team (ET) for the construction and operation of TCE Project ("the Project") in accordance with the requirements specified in the EP, Updated Environmental Monitoring and Audit (EM&A) Manual, EIA Report of the TCNTE project and other relevant statutory requirements. The construction of the Project commenced on 9 July 2018.

This is the Monthly EM&A report presenting the EM&A works carried out during the period from 1 to 31 May 2019 for the Project in accordance with the Updated EM&A Manual.

A summary of monitoring and audit activities conducted in the reporting period is listed below:

Air Quality Monitoring 5 sessions

Noise Monitoring 5 sessions

Water Quality Monitoring 14 sessions

Environmental Site Inspection 4 sessions

Environmental Management Meeting 1 session

Environmental auditing works, including weekly site inspections of construction works conducted by the ET, audit of works vessels, audit of implementation of Dolphin Watching Plan, Works Vessel Travel Route Plan, Silt Curtain Deployment Plan, Spill Response Plan and Waste Management Plan were conducted in the reporting period. Based on the audit results and the observation for the reporting period, environmental pollution control and mitigation measures for the Project were properly implemented.

Breaches of Action and Limit Levels for Air Quality

No exceedance of Action and Limit Levels was recorded for construction air quality monitoring in the reporting period.

Breaches of Action and Limit Levels for Noise

No exceedance of Limit Levels was recorded for construction noise monitoring in the reporting period. However, one (1) Action Level was triggered from one (1) environmental complaint related to noise disturbance in the reporting period. Investigation was conducted for the exceedance in accordance with the Event and Action Plan.

Breaches of Action and Limit Levels for Water Quality

The water quality monitoring results obtained during the reporting period generally complied with the corresponding Action and Limit Levels stipulated in the Baseline Monitoring Report. Relevant investigation and follow-up actions were conducted according to the EM&A programme when the water quality in terms of Dissolved Oxygen (DO), Turbidity and Suspended Solids (SS) exceeded the corresponding Action/Limit Levels. Investigations were conducted for the exceedances during reporting period in accordance with the Event and Action Plan.

Environmental Complaints, Non-compliance & Summons

There was no notification of summons or prosecution recorded in the reporting period.

One (1) environmental complaint related to noise disturbance from Tung Chung East Reclamation Project and one (1) environmental complaint related to dark smoke emission by barge at the sea area between Tung Chung New Development Ferry Pier and Century Link were received during the reporting period. Investigations were conducted for each of the environmental complaints in accordance with the complaint handling process as stated in the Complaint Management Plan.

Reporting Change

The updated Silt Curtain Deployment Plan was submitted to EPD during the reporting period.

Key Issues For The Coming Month

Potential environmental impacts arising from the upcoming construction activities in the next reporting period of June 2019 are mainly associated with noise from barge and plant operation during normal working hours and restricted hours, elevation in SS due to sediment loss from sand blanket laying and marine filling works, disturbance to Chinese White Dolphin (CWD) during marine works, handling and storage of C&D materials generated from construction activities, efficiency of wastewater and drainage management, efficiency of flood management for rainy season and dust emission. The ET will keep track on the construction works to confirm compliance of environmental requirements and the proper implementation of all necessary mitigation measures. The ET will also recommend to the Contractor about

the environme coming month	ntal toolbox topics on the abovementioned key issues for the .

1 INTRODUCTION

1.1 BACKGROUND

Tung Chung New Town Extension (TCNTE) is one of the major initiatives under the Government's multi-pronged approach to increase land supply to meet Hong Kong's medium- to long-term needs for housing, economic and social developments. The Environmental Impact Assessment (EIA) Report for TCNTE (Register No. AEIAR-196/2016) was approved on 8 April 2016 and the Environmental Permit (EP) No. EP-519/2016, covering the construction and operation of TCNTE, was granted on 9 August 2016. The EIA Report and EP cover both Tung Chung East (TCE) and Tung Chung West (TCW).

ERM-Hong Kong, Limited (ERM) is commissioned to undertake the role of Environmental Team (ET) for the construction and operation of TCE Project ("the Project") in accordance with the requirements specified in the EP, Updated Environmental Monitoring and Audit (EM&A) Manual ⁽¹⁾, EIA Report of the TCNTE project ⁽²⁾ and other relevant statutory requirements.

The TCE Project ("the Project") comprises the following elements:

- 1. Reclamation of the seabed by a non-dredged method at TCE to form a total of about 130 hectares of land;
- 2. Construction of about 4.9 kilometres of seawalls, with an eco-shoreline, three drainage box culvert outfalls, three circulation drains and a seawater intake at TCE:
- 3. Construction of a 470-metre (m) long multi-cell drainage box culvert at TCE;
- 4. Provision of infrastructure for Tung Chung Area 58, including construction of a single two-lane road with a footpath of about 270 m in length and the associated utility works;
- 5. Construction of roads, footbridges, drainage, sewerage, waterworks, sewage and salt water pumping stations, fresh water and salt water service reservoirs, and flood protection measures;
- 6. Provision of new cycle tracks connecting to the existing cycle track network;
- 7. Landscaping, reprovisioning and ancillary works; and

ERM (2018a). Updated Environmental Monitoring and Audit Manual for Tung Chung New Town Extension.
 Deposited to EPD under EP-519/2016

⁽²⁾ Arup (2015). Environmental Impact Assessment Report for Tung Chung New Town Extension. Deposited to EPD under Register No. AEIAR-196/2016

8. Implementation of environmental mitigation measures and environmental monitoring and audit works.

The location of the Project, including the associated infrastructure works, is shown in *Figure 1.1*. The construction and the reclamation related marine works of the Project commenced on 9 and 13 July 2018, respectively.

1.2 Scope of the EM&A Report

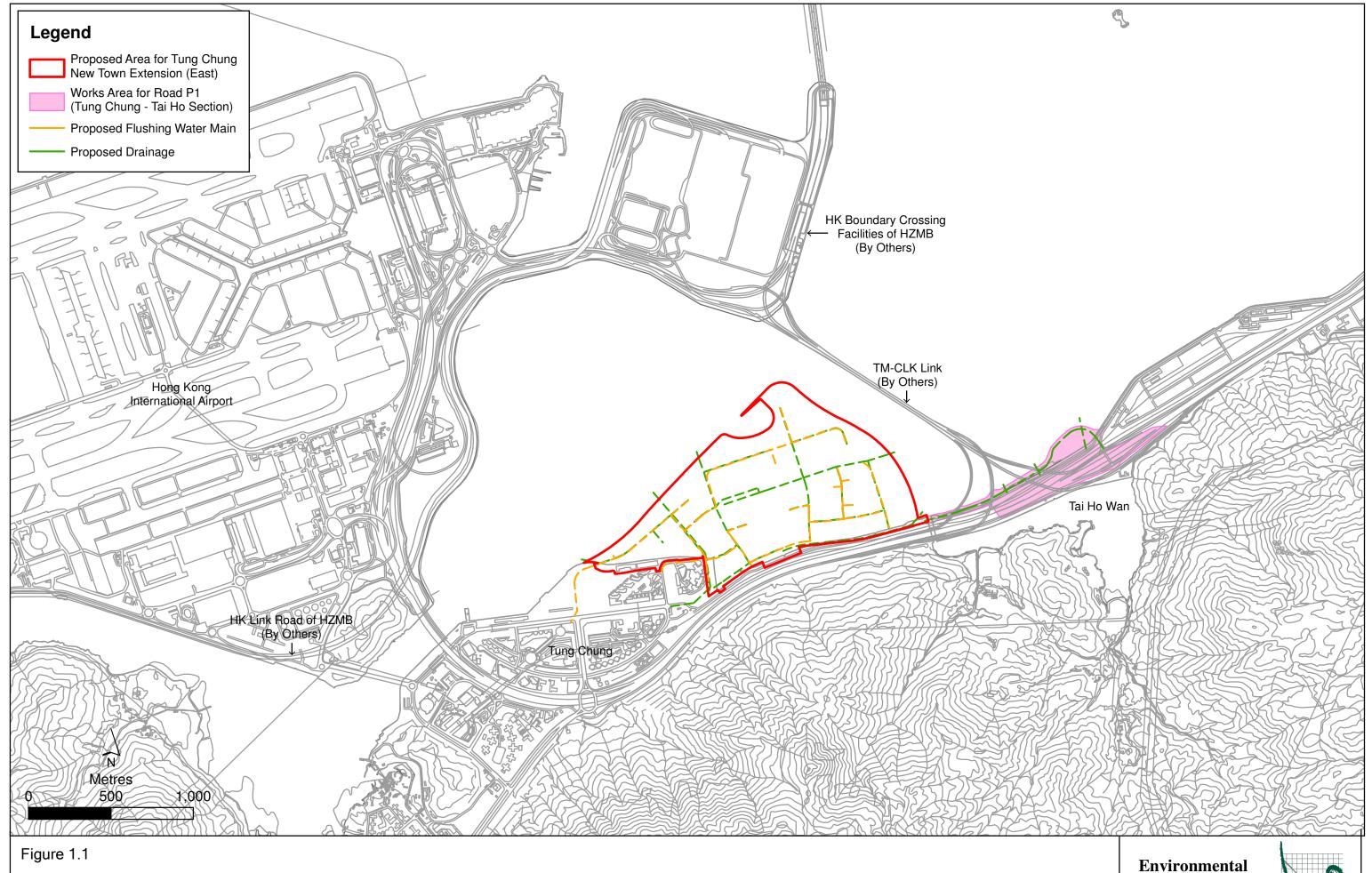
This is the Monthly EM&A Report for the Project which summarises the key findings of the EM&A programme during the reporting period from 1 to 31 May 2019 for the construction works.

1.3 ORGANIZATION STRUCTURE

The organization structure of the Project is shown in *Annex A*. The key personnel contact names and contact details are summarized in *Table 1.1* below.

Table 1.1 Contact Information of Key Personnel

Party	Position	Name	Telephone
Civil Engineering and	Senior Engineer	Lo Siu Keung	2231 4530
Development	Marine Conservation	Wo King Tai	3894 9707
Department	Officer		
Engineer's	Principal Resident	Frankie Fan	3894 9403
Representative	Engineer		
(ER) (AECOM Asia Company	Chief Resident Engineer	Dennis Leung	3894 9404
Limited)	Senior Resident Engineer	Chris Cheung	3894 9605
	Resident Engineer	Vincent Leung	3894 9645
	Senior Inspector of Works	C K Liu	3894 9733
Environmental Team	ET Leader	Jovy Tam	3894 9507
(ET) (ERM-Hong Kong, Limited)	Deputy ET Leader	Raymond Chow	3894 9504
Independent	IEC	Manuel Chua	3894 9501
Environmental Checker (IEC) (Black & Veatch Hong Kong Limited)	Deputy IEC	Ivan Ting	3894 9502
Contractor (Contract No.	_	Keith Tse	9383 6173
NL/2017/03 TCNTE - Reclamation and	Construction Team Leader	Lee Wai Man	9481 6024
Advance Works)	Environmental Officer	Edward Tam	9287 8270



File: T:\GIS\CONTRACT\0445700\mxd\0445700_Infrastructure_Works.mxd Date: 11/10/2018

Location of the Tung Chung New Town Extensions (East) and its Associated Infrastructure Works

Environmental Resources Management



Party	Position	Name	Telephone
(Build King - SCT Joint	24-hour Complaint	-	9862 2910
Venture)	Hotline		

1.4 SUMMARY OF CONSTRUCTION WORKS

As informed by the Contractor, details of the major works carried out in this reporting period are listed below:

Table 1.2 Major Activities in the Reporting Period

Activities	Key Issues	Key Mitigation Measures
Land-based Works		
 Roads, drainage, sewerage works and backfilling work at Area 58 (near Man Tung Road) Diversion of existing box culvert Land-based ground investigation works Installation of prefabricated vertical drain Land DCM works Placing of sorted public fill Marine-based Works 	 Dust emission Handling and storage of C&D materials generated from construction activities Noise from plant operation Emission of dark smoke from PMEs Efficiency of wastewater and drainage management Efficiency of flood management for rainy season 	 Good site practices Regular water spraying on stockpiles, unpaved haul road and land filling area Sorting and reuse of C&D materials as far as practicable Use of QPME and noise barrier/acoustic mat Regular maintenance of PMEs Implementation of wastewater and drainage management
	• Floration in impact on	Provision of nonimator sile
 Laying of geotextile and sand blanket for reclamation works and DCM works Placing of sorted public fill DCM works Marine ground investigation works Installation of prefabricated vertical drain 	 Elevation in impact on Water Quality due to sediment loss from sand blanket laying and marine filling works Potential filling material drop from barges Disturbance to Chinese White Dolphin Noise from marine vessels and plant operation during normal working hours or restricted hours Dust emission during storage and transfer of sand/ sorted public fill Emission of dark smoke from marine vessel Potential surface runoff 	 Provision of perimeter silt curtain Implementation of Dolphin Watching for the marine-based works Provision of a leading seawall of at least 200m before marine filling works Strictly follow requirement under CNP for the use of PMEs and works within restricted period Regular water spraying and provide tarpaulin sheets coverage on stockpiles Regular maintenance of engines and mechanical equipment Use of acoustic mat and other noise mitigation measures when necessary Regular cleaning of accumulated sand/fill materials at the edge of the barges

The environmental mitigation implementation schedule is presented in Annex B.

1.5 SUMMARY OF EM&A PROGRAMME REQUIREMENTS

The status for all environmental aspects are presented in *Table 1.3*. The EM&A requirements remained unchanged during the reporting period.

Table 1.3 Summary of Status for the Environmental Aspects under the Updated EM&A Manual

Parameters	Status
Air Quality	Status
Baseline Monitoring	The results of baseline air quality monitoring for TCE were reported in Baseline Monitoring Report and submitted to EPD under EP Condition 3.4
Impact Monitoring	On-going for TCE, monitoring conducted three times every six days
Noise Baseline Monitoring	The results of baseline noise monitoring for TCE were reported in Baseline Monitoring Report and submitted to EPD under EP Condition 3.4
Impact Monitoring	On-going for TCE, monitoring conducted once per week
Impact Monitoring for Road Traffic Noise during Operational Phase	To be conducted during operational phase
Fixed Noise Commissioning Test	To be implemented by the Contractor before operation of TCNTE
Water Quality Baseline Monitoring	The results of baseline water quality monitoring for TCE were reported in Baseline Monitoring Report and submitted to EPD under EP Condition 3.4
Impact Monitoring	On-going for TCE, monitoring conducted three times per week
Waste Management Waste Monitoring	On-going
Land Contamination Contamination Assessment Plan (CAP), Remediation Action Plan (RAP) and Remediation Report (RR)	Pending environmental site investigation and lab testing works for TCW
Ecology Monitoring for Compensation Woodland	To be conducted when compensation woodland are planted
Monitoring for Emergent Plant inside the future River Park	To be conducted in the future River Park
Monitoring for Translocated Amphibians of Conservation Importance	To be conducted after translocation

Parameters	Status
Monitoring for	To be conducted after preservation/ transplantation
Preserved/Transplanted Plant	
Species of Conservation Importance	
Monitoring for Tung Chung Stream	To be conducted under TCW
EIS and Wong Lung Hang EIS	
Eco-shoreline Monitoring	To be conducted when eco-shoreline at TCE PDA and Road P1 is built
Tung Chung Bay and Tai Ho Wan Baseline Monitoring	The results of baseline soft shore ecological monitoring at Tung Chung Bay and Tai Ho Wan were reported in Baseline Monitoring Report and submitted to EPD under EP Condition 3.4
Tung Chung Bay and Tai Ho Wan Impact Monitoring	On-going for TCE, monitoring conducted quarterly
Landscape and Visual Baseline Monitoring	The results of baseline landscape and visual monitoring were reported in Baseline Monitoring Report and submitted to EPD under EP Condition 3.4
Site Environmental Audit Regular Site Inspection	On-going
Dolphin Watching Plan implementation measures	Under implementation by the Contractor
Works Vessel Travel Route Plan implementation measures	Under implementation by the Contractor
Silt Curtain Deployment Plan implementation measures	Under implementation by the Contractor
Spill Response Plan implementation measures	Under implementation by the Contractor
Waste Management Plan implementation measures	Under implementation by the Contractor
Complaint Hotline and Email Channel	Under implementation by the Contractor
Environmental Log Book	On-going

Taking into account the construction works, impact monitoring of air quality, noise, water quality and waste management were carried out in the reporting period. The monitoring schedule of air quality, noise and water quality are provided in *Annex E2*, *Annex F2* and *Annex G2*, respectively.

The EM&A programme also involved environmental site inspections and related auditing conducted by the ET for checking the implementation of the required environmental mitigation measures recommended in the approved EIA Report and relevant EP submissions, including Dolphin Watching Plan,

Works Vessel Travel Route Plan, Silt Curtain Deployment Plan, Spill Response Plan and Waste Management Plan.

To promote the environmental awareness and enhance the environmental performance of the contractors, environmental trainings and regular environmental management meetings were conducted during the reporting period, which are summarized as below:

- One (1) environmental management committee meeting was held with the Contractor, ER, ET, IEC and CEDD on 23 May 2019; and
- Environmental toolbox trainings on construction noise permit, oil spill procedures, checking on silt curtain, dust control measures, real time tracking and monitoring of marine vessels, prevention of dark smoke emissions and chemicals management on 3, 14, 15, 16, 21, 24 and 31 May 2019.

1.6 STATUS OF STATUTORY ENVIRONMENTAL COMPLIANCE WITH THE ENVIRONMENTAL PERMIT

The status of statutory environmental compliance with the EP conditions under the EIAO, submission status under the EP and implementation status of mitigation measures are presented in *Annex C*.

1.7 STATUS OF OTHER STATUTORY ENVIRONMENTAL REQUIREMENTS

The environmental licenses and permits, including environmental permit, waste discharge license, registration as chemical waste producer and construction noise permit, which are valid in the reporting period are presented in *Annex D*. No non-compliance with environmental statutory requirements was recorded.

2 EM&A RESULTS FOR TUNG CHUNG EAST

The EM&A programme for the Project required environmental monitoring for air quality, noise, water quality and marine ecology as well as environmental site inspections for air quality, noise, water quality, waste management, marine ecology and landscape and visual impacts. The EM&A requirements and related findings for each component are summarized in the following sections.

2.1 AIR QUALITY

2.1.1 Monitoring Requirements and Equipment

According to the Updated EM&A Manual ⁽¹⁾ of the Project, impact air quality monitoring in terms of 1-hour Total Suspended Particulate (TSP) was conducted three (3) times every six (6) days when the highest dust impact was expected. The Action and Limit Levels of the air quality monitoring is provided in *Table 2.1* below.

Table 2.1 Action and Limit Levels for 1-hour TSP

Location	Action Level, μg/m ³	Limit Level, μg/m ³
Monitoring station for Tung	279	500
Chung East	2/9	300

Portable direct reading dust meters were used to measure 1-hour TSP levels in undertaking the air quality monitoring for the Project. The proposed use of portable direct reading dust meters was submitted to IEC and obtained agreement from the IEC as stated in Section 5.5 of the Updated EM&A Manual. With the use of direct reading dust meter, it can allow prompt and direct results for the EM&A reporting and the implementation of the event and action plan. The portable direct reading dust meter would be calibrated every year against High Volume Sampler (HVS) to check the validity and accuracy of the results measured by direct reading method.

The monitoring location and equipment used in the impact air quality monitoring programme are summarized in *Table 2.2* and illustrated in *Figure 2.1*. Copies of the calibration certificates for the equipment are presented in *Annex E1*, which showed that the portable direct reading dust meter is capable of providing comparable results with that provided by a HVS.

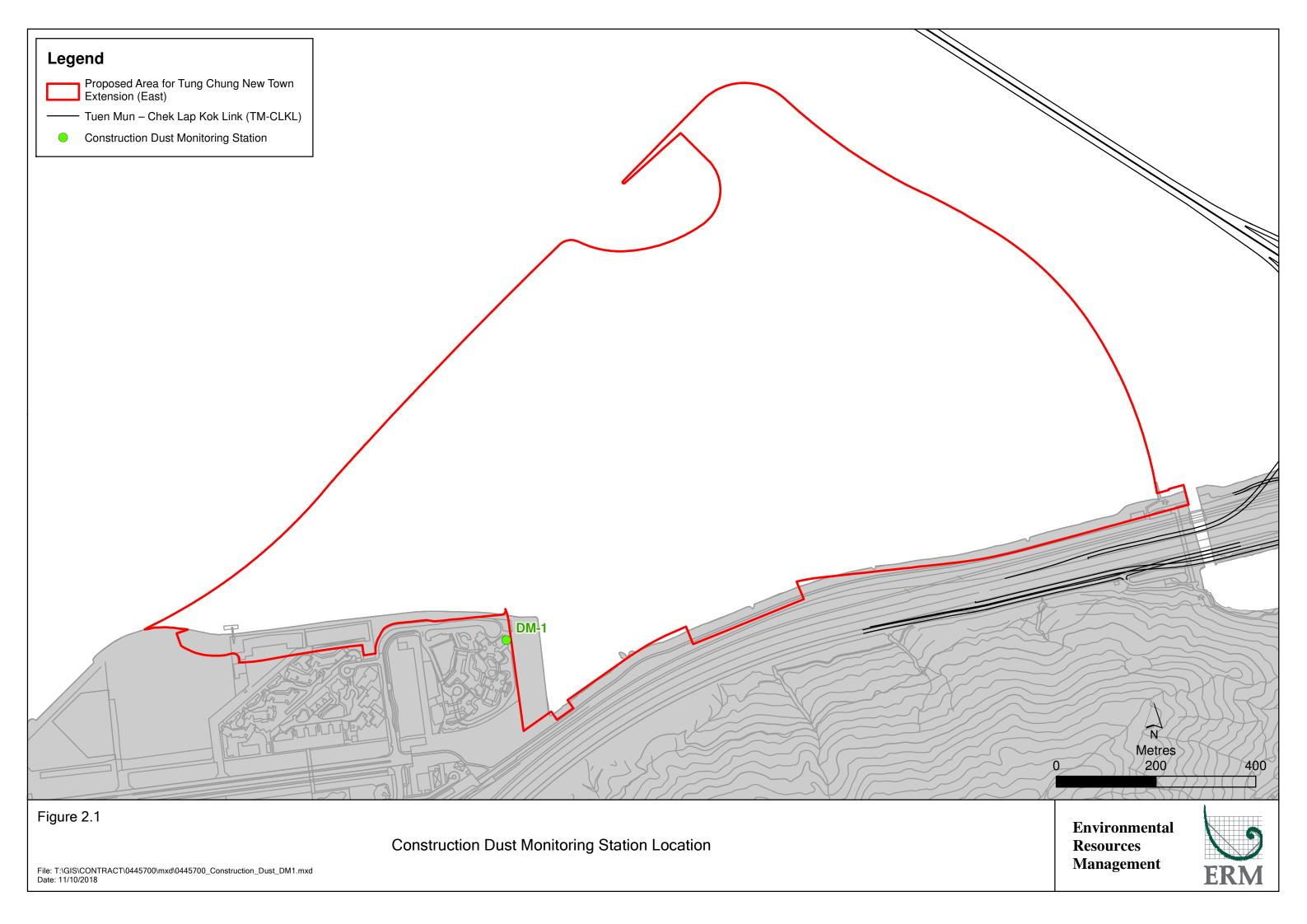


Table 2.2 Air Quality Monitoring Details

Monitoring	Location	Parameter	Frequency	Monitoring	Equipment
Station			and Duration	Dates	
DM-1	Tung Chung	1-hour TSP	Three times	6, 11, 17, 23	1-hour TSP
	Area 56 -		per six days	and 29 May	Dust Meter
	Ying Tung		during the	2019	SIBATA LD-
	Estate		construction		3B (S/N:
			period of the		235780
			Project		

Remark

It should be noted that impact monitoring at other construction dust monitoring locations at TCE as stated in the Updated EM&A Manual will commence after the flat intake (for Monitoring Stations DM-2, DM-3 and DM-4).

2.1.2 Monitoring Schedule for the Reporting Month

The schedule for air quality monitoring during the reporting period is provided in *Annex E2*.

2.1.3 Results and Observations

The monitoring results for 1-hour TSP are summarized in *Table 2.3*. The monitoring data and the graphical presentation are provided in *Annex E3*.

Table 2.3 Summary of 1-hour TSP Monitoring Results in the Reporting Period

Monitoring Station	Average (μg/m³)	Range (µg/m³)	Action Level (μg/m³)	Limit Level (μg/m³)
DM-1	28	20-48	279	500

The major dust sources in the reporting period included haul road traffic, unloading of sand/fill material, filling works and operation of marine vessels under the Project as well as nearby traffic emissions.

No exceedance of Action and Limit Levels was recorded for construction air quality monitoring in the reporting period. No action is thus required to be undertaken in accordance with the Event and Action Plan presented in *Annex E4*.

2.2 Noise Monitoring

2.2.1 Monitoring Requirements and Equipment

According to the Updated EM&A Manual ⁽¹⁾ of the Project, impact noise monitoring was conducted once per week during the construction phase of the Project. The Action and Limit Level for construction noise of the Project is provided in *Table 2.4* below.

Table 2.4 Action and Limit Levels for Construction Noise

Time Period	Action Level	Limit Level	
0700 - 1900 hours on normal	When one documented	75 dB(A) *	
weekdays	complaint is received		

Notes:

Limit level is exceeded when $L_{eq} \ge 75$ dB(A). If works are to be carried out during restricted hours, the conditions stipulated in the construction noise permit issued by the Noise Control Authority have to be followed.

Noise monitoring was performed using sound level meter at the designated monitoring stations NMS-CA-1A (1) (2) and NMS-CA-4 (*Figure 2.2; Table 2.5*) in accordance with the requirements stipulated in the Updated EM&A Manual. Acoustic calibrator was deployed to check the sound level meters at a known sound pressure level. Details of the deployed equipment are provided in *Table 2.5*. Copies of the calibration certificates for the equipment are presented in *Annex F1*.

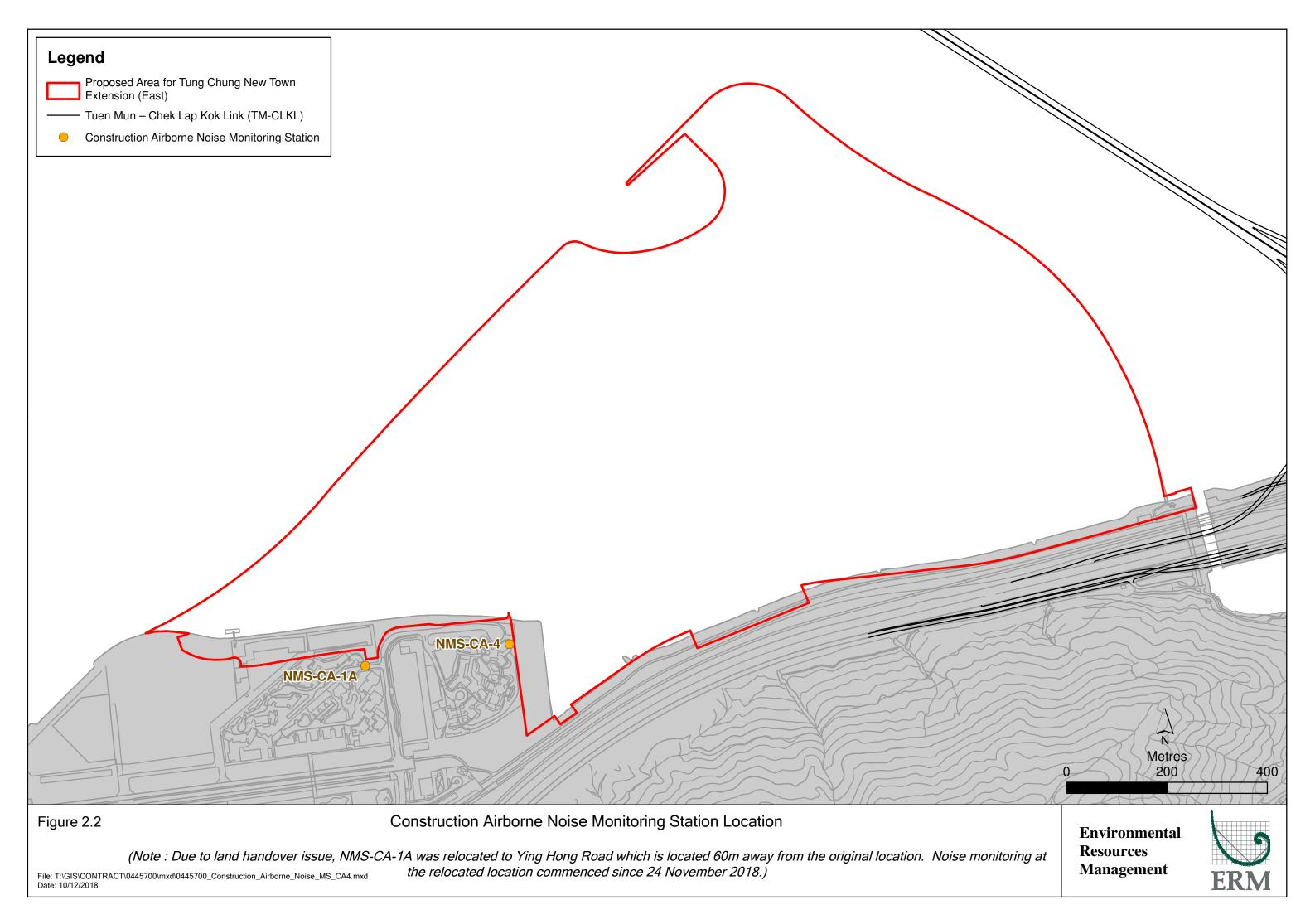
Table 2.5 Noise Monitoring Details

Monitoring	Location	Parameter	Frequency	Monitoring	Equipment
Station (a)			and Duration	Dates	
NMS-CA-1A (b)	Tung Chung	•	Once per week for 30 mins during the construction period of the Project	6, 11, 17, 23 and 29 May 2019	Sound Level Meter: Rion NL-52 (S/N: 00331805) Acoustic Calibrator:
NMS-CA-4	Residential premise in the reclamation area next to Tung Chung East – Ying Tung Estate	Saturday). L_{eq} , L_{10} and L_{90} would be recorded.	Troject		LARSON DAVIS CAL200 (S/N: 11333)

Remarks:

- (a) It should be noted that impact monitoring at other construction noise monitoring locations at TCE as stated in the Updated EM&A Manual will commence after the flat intake of residential premise in TCE (for Monitoring Station NMS-CA-1) and operation of schools (for Monitoring Stations NMS-CA-2 and NMS-CA-3).
- (b) Impact monitoring at monitoring station NMS-CA-1A commenced on 19 September 2018 in view of the close vicinity of the construction works near the residential area at Century Link.
- (c) Due to land handover issue, NMS-CA-1A was relocated to Ying Hong Road which is located 60m away from the original location. Proposal on the relocation of NMS-CA-1A was approved by IEC on 23 November 2018. Noise monitoring at the relocated location commenced since 24 November 2018.
- Impact monitoring at monitoring station NMS-CA-1A commenced on 19 September 2018 in view of the close vicinity of the construction works near the residential area at Century Link.
- (2) Due to land handover issue, NMS-CA-1A was relocated to Ying Hong Road which is located 60m away from the original location. Proposal on the relocation of NMS-CA-1A was approved by IEC on 23 November 2018. Noise monitoring at the relocated location commenced since 24 November 2018.

^{*} Reduce to 70 dB (A) for schools and 65 dB (A) during school examination periods.



2.2.2 Monitoring Schedule for the Reporting Month

The schedule for noise monitoring during the reporting period is provided in *Annex F2*.

2.2.3 Results and Observations

Results for noise monitoring are summarized in *Table 2.6*. The monitoring data and the graphical presentation are provided in *Annex F3*.

Table 2.6 Summary of Construction Noise Monitoring Results in the Reporting Period

Monitoring Station	Average , dB(A),	Range, dB(A),	Limit Level, dB(A),
	Leq (30mins)	$L_{eq~(30 mins)}$	L _{eq (30mins)}
NMS-CA-1A	66.7	65.2-68.1	75
NMS-CA-4	65.8	64.2-67.3	75

Major noise sources during the noise monitoring included noise from barge and plant operation, DCM works, craning, haul road traffic and nearby traffic noise and aircraft noise.

No Limit Level exceedance was recorded for construction noise monitoring in the reporting period. However, one (1) Action Level was triggered from one (1) environmental complaint related to noise disturbance received in the reporting period. Investigation was conducted for the complaint in accordance with the Event and Action Plan (*Annex E4*) and the details are provided in Section 2.9.

2.3 WATER QUALITY MONITORING

2.3.1 Monitoring Requirements and Equipment

Impact water quality monitoring was carried out to ensure that any deterioration of water quality was detected, and that timely action was taken to rectify the situation. Impact water quality monitoring was undertaken three days per week since the commencement of marine works during the reporting period in accordance with the Updated EM&A Manual. Each impact water quality monitoring was scheduled such that the interval between two impact water quality monitoring was more than 36 hours to record representative water quality data throughout the week during the marine works.

Two (2) replicate *in-situ* measurements and samples were collected at each monitored water depth of each designated monitoring stations. Dissolved Oxygen (DO), pH value, salinity, temperature and turbidity were measured *in-situ* whereas the level of suspended solids (SS) were determined by ALS Technichem (HK) Pty Ltd which is a HOKLAS accredited laboratory.

The Action and Limit Levels of the water quality monitoring are provided in *Table 2.7*.

Table 2.7 Action and Limit Levels for Water Quality

Parameters	Action Level	Limit Level	
DO in mg/L	Surface and Middle	Surface and Middle	
(Surface, Middle & Bottom)	$5.9\mathrm{mg/L^{[1]}}$	$4 \text{ mg/L}^{[1]}$	
	Bottom 5.6 mg/L	Bottom 2 mg/L	
SS in mg/L (Depth-averaged)	station at the same tide of the	23.5 mg/L or 130% of upstream control station at the same tide of the same day, whichever is higher.	
Turbidity in NTU (Depthaveraged)	17.1 NTU or 120% of upstream control station at the same tide of the	23.5 NTU or 130% of upstream control station at the same tide of the same day, whichever is higher. [2]	

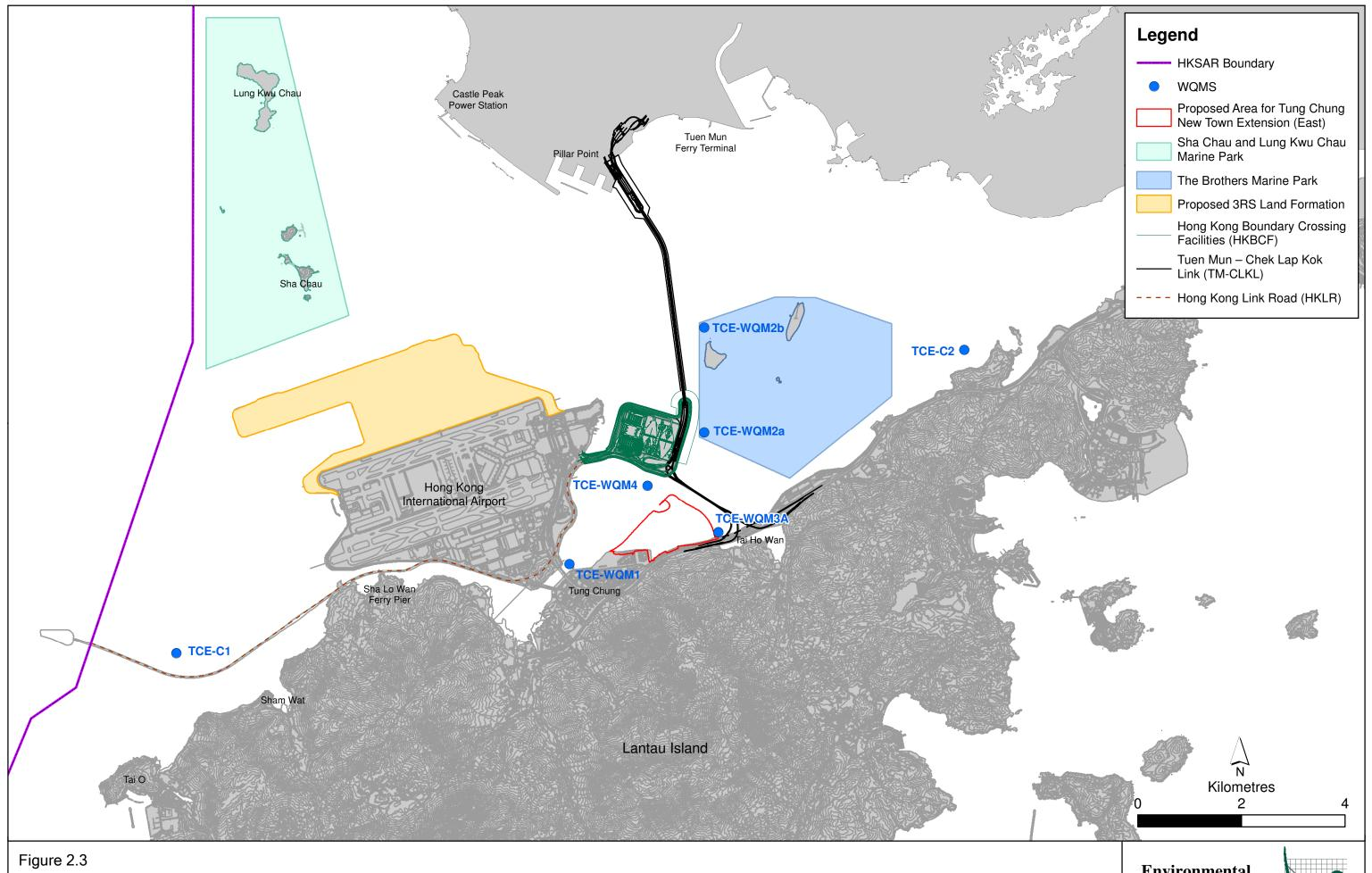
Notes:

- (1) For DO, non-compliance occurs when monitoring results is lower than the limits.
- (2) For SS and Turbidity, non-compliance occurs when monitoring results is larger than the limits

The locations of the monitoring stations under the Project are shown in *Figure 2.3* and *Table 2.8*.

Table 2.8 Locations of Impact Water Quality Monitoring Stations and the Corresponding Monitoring Requirements

Monitoring Station	Description	Coordinates		escription Coordinates Parameters (a) Frequency			Frequency	Monitoring Dates	Depth
		Easting	Northing						
TCE-WQM1	Near Airport	811838	817341	• Dissolved	Impact	1, 3, 6, 8, 10,	3 water		
	Channel			Oxygen	monitoring:	13, 15, 17,	depths: 1m		
				(DO) (mg/L	3 days per	20, 22, 24,	below sea		
				and %	week, at	27, 29 and	surface, mid-		
				saturation)	mid-flood	31 May	depth and		
				 Temperatur 	and mid-ebb	2019	1m		
TCE-WQM2a	Marine Park	814439	819879	e (°C)	tides during		above		
	1			 Turbidity 	the		seabed. If		
TCE-WQM2b	Marine Park	814439	821905	(NTU)	construction		the water		
	2			 Salinity 	period of the		depth is less		
TCE-WQM3A	Outlet of Tai	814705	817859	(ppt)	Project		than 3m,		
	Ho Wan			• pH			mid-depth		
TCE-WQM4	HKBCF	813344	818849	• Water depth			sampling		
TCE-C1	Control	804247	815620	(m)			only. If		
	Station -			 Suspended 			water depth		
	Outside			Solid (SS)			less than 6m,		
	Airport			(mg/L)			mid-depth		
	Channel						may be		
TCE-C2	Control	819460	821473				omitted		
	Station -								
	Sunny Bay								



Water Quality Monitoring Locations

Environmental Resources Management



Monitoring	Description	Coordinates	Parameters (a)	Frequency	Monitoring	Depth
Station					Dates	
	•	Easting Northing	<u></u>			
	Notes:					
	(a) In addition to the abovementioned parameters, other relevant data shall also be recorded, including					d, including
	monitoring location / position, time, water depth, tidal stages, weather conditions and any special					
	phenomena or work underway at the construction site.					

Table 2.9 summarizes the equipment used in the impact water quality monitoring works. Copies of the calibration certificates are attached in *Annex G1*.

Table 2.9 Water Quality Monitoring Equipment

Equipment	Model
Water Sampler	Kahlsico Water Samplers
Multi-parameter Water	YSI ProDSS (S/N: 17E100747)
Quality System (measurement	YSI 6920 v2 (S/N: 00019CB2)
of DO, Temperature,	
Turbidity, Salinity and pH)	
(Note 1)	

Note 1: One multi-parameter water quality system was used at each monitoring station during each survey day.

2.3.2 Monitoring Schedule for the Reporting Month

The schedule for water quality monitoring during the reporting period is provided in *Annex G2*.

2.3.3 Results and Observations

A total of 14 monitoring events for impact water quality monitoring were conducted at all designated monitoring stations during the reporting period. Impact water quality monitoring results and graphical presentations are provided in *Annex G3*.

Action level exceedances were recorded for water quality impact monitoring in the reporting period and the event and action plan (*Annex G4*) was undertaken. Investigations on the action level exceedances were conducted and summarized in *Table 2.10* below.

Table 2.10 Details of Exceedances Recorded for Water Quality Monitoring

Date	Tide	Parameter	Station	Type Justification	
3 May 2019	MF	SS	TCE-WQM2a	Action	(a)
6 May 2019	ME	SS	TCE-WQM1	Action	(a)
15 May 2019	ME	SS	TCE-WQM1	Action	(a) (b) (c)
	MF	SS	TCE-WQM2a	Action	
	MF	SS	TCE-WQM2b	Action	
	MF	DO (B)	TCE-WQM2b	Action	
	ME	SS	TCE-WQM4	Action	
	MF	SS	TCE-WQM3A	Action	
	MF	SS	TCE-WQM4	Action	
17 May 2019	MF	SS	TCE-WQM4	Action	(b) (c)
24 May 2019	MF	DO (B)	TCE-WQM2b	Action	(a)
27 May 2019	ME	SS	TCE-WQM4	Action	(b) (c)

Remarks:

- (a) The exceedance was not considered as caused by the construction of the Project due to the monitoring stations are located upstream/further away from the Project works area.
- (b) The exceedance was not considered as caused by the construction of the Project due to areas of reclamation related marine works undertaken under the Project were surrounded by silt curtain which were inspected daily by the Contractor and inspected periodically by ER. The silt curtain nearby the water quality monitoring stations was observed to be in good condition/well-functioning.
- (c) The exceedance was not considered as caused by the construction of the Project due to no sediment plume was observed nearby the water quality monitoring station during the sampling in mid-ebb/mid-flood tide.

Based on the preliminary investigation conducted for each of the monitoring day with potential action level exceedances with the Contractor, the ER and the IEC, there is no evidence showing the exceedances were related to the Project. Nevertheless, the Contractor was reminded to implement all relevant mitigation measures for the marine works, including regular checking of silt curtain integrity, provide periodic maintenance and maintain good site practice. The ET will keep on checking monitoring data, plant, equipment and Contractor's working methods. The ET will also conduct further investigation, with a view to ascertaining the cause of exceedance.

2.4 SOFT SHORE ECOLOGICAL MONITORING

No impact soft shore ecological monitoring at Tung Chung Bay and Tai Ho Wan was scheduled during the reporting period. The impact soft shore ecological monitoring at Tung Chung Bay and Tai Ho Wan is scheduled to be conducted in June 2019 in accordance with the Updated EM&A Manual.

2.5 EM&A SITE INSPECTION

Site inspections were carried out on a weekly basis with the Contractor and ER to monitor the implementation of proper environmental pollution control and mitigation measures for air quality, noise, water quality, waste management, marine ecology and landscape and visual impacts under the Project. In the reporting period, four (4) site inspections were carried out on 8, 14, 23 and 30 May 2019.

Key observations during the site inspections are summarized in *Table 2.13*.

Table 2.13 Key Observations Identified during the Site Inspection in this Reporting Month

Inspection Date	Environmental Observations	Recommendations/ Remarks
8 May 2019	Tung Chung East Reclamation Area	Tung Chung East Reclamation Area
	 Defects observed on silt curtain. 	 The Contractor was reminded to provide
		maintenance on the silt curtain.
14 May 2019	Site office near Ying Tung Estate	Site office near Ying Tung Estate
	 Dust was observed on the unpaved road. 	 The Contractor was reminded to provide
	Tung Chung East Reclamation Area	watering on unpaved road for dust
	 Defects observed on silt curtain. 	suppression.
		Tung Chung East Reclamation Area
		 The Contractor was reminded to provide
		maintenance on the silt curtain.
23 May 2019	Anchor boat (CXL7)	Anchor boat (CXL7)
	 Black smoke was observed from the barge. 	The Contractor was reminded to review the
		machinery and provide maintenance. The
		Contractor advised that the repair of
		machinery on the concerned work vessel
		was completed on 26 May 2019.
30 May 2019	Site office near Ying Tung Estate	Site office near Ying Tung Estate
	 Chemicals were not properly placed. 	 The Contractor was reminded to place
		chemicals in the drip tray.

The Contractor has rectified all of the observations identified during environmental site inspections in the reporting period. The Contractor was reminded to implement all relevant mitigation measures outlined in the EIA Report and EM&A Manual.

2.6 WASTE MANAGEMENT STATUS

The Contractor has registered as chemical waste producer under the Contract. Sufficient numbers of receptacles were available for general refuse collection and sorting.

All dump trucks engaged on site was equipped with GPS during the reporting period. The Surveillance Team of the ET conducted regular site inspection on the dump trucks and their track records. No illegal dumping and landfilling of C&D materials was found during the reporting period.

Wastes generated during this reporting period include mainly non-inert construction wastes and recyclable materials. The Project imports fill materials including mainly sand and public fill. In addition, the Project reuses inert construction materials from other projects which are not generated by the Project for reclamation activities i.e. imported fill (sand) for sand blanket. Reference has been made to the waste flow table prepared by

the Contractor. The quantities of different types of wastes and imported fill materials are summarised in *Table 2.14*.

Table 2.14 Quantities of Different Waste Generated and Imported Fill Materials

Month / Year	Inert C&D Materials ^(a) (m ³)	Imported Fill (d) (e) (sand) (m ³)	Imported Fill (d) (public fill) (m³)	Inert Construction Waste Re- used (m³)	Non-inert Construction Waste (b) (m³)	Recyclable Materials (c) (kg)	Chemical Wastes (kg)
1 to 31 Mar 19	0	96,846	136,899	3770	67.0	21,515	0
1 to 30 Apr 19	0	130,365	80,926	2810	44.0	104	0
1 to 31 May 19	0	127,752	31,669	13,703	53.0	70	0

Notes:

- (a) Inert construction wastes include hard rock and large broken concrete, and materials disposed as public fill.
- (b) Non-inert construction wastes include general refuse disposed at landfill.
- (c) Recyclable materials include metals, paper, cardboard, plastics and others.
- (d) Imported fill materials include sand and public fill.
- (e) Imported fill materials (sand) included 37,362 m³ glass cullet in the reporting period.

2.7 IMPLEMENTATION STATUS OF ENVIRONMENTAL MITIGATION MEASURES

A summary of the Environmental Mitigation Implementation Schedule is presented in *Annex B*. The necessary mitigation measures were implemented properly for the Project.

2.8 SUMMARY OF EXCEEDANCES OF THE ENVIRONMENTAL QUALITY PERFORMANCE LIMIT

The monitoring results for air quality monitoring (1-hour TSP) complied with the Action/Limit Levels in the reporting period. One (1) Action level exceedance for construction noise monitoring was recorded from one (1) environmental complaint related to noise disturbance. The monitoring results for construction noise monitoring complied with the Limit levels in the reporting period. No Project-related Action/Limit level exceedances were recorded for water quality after preliminary investigation.

Cumulative statistics on exceedances is provided in *Annex H*.

2.9 SUMMARY OF COMPLAINTS, NOTIFICATION OF SUMMONS AND SUCCESSFUL PROSECUTIONS

There was no notification of summons or prosecution recorded in the reporting period.

Two environmental complaints were received in the reporting period. Investigations conducted for each of the environmental complaints in

accordance with the complaint handling process as stated in the Complaint Management Plan. Environmental complaints in the reporting period are summarized below.

Complaint(s) Investigation/Follow up action(s) 1 Environmental complaint related to Based on the information provided by the ER and noise disturbance from Tung Chung the Contractor, supplemented results of noise Reclamation Project was received on measurement and ad-hoc site inspections, there 25 May 2019. was no non-compliance observed. Nevertheless, the Contractor was reminded to further review the work sequence of work vessels. In addition, the Contractor was also reminded to implement noise mitigation measures outlined in the EIA Report and EM&A Manual (e.g. use of QPME and use of noise barrier). Based on the information provided by the ER and Environmental complaint related to dark smoke emission by barge at the the Contractor, supplemented results of air quality sea area between Tung Chung New monitoring, no indication of dust generation of Development Ferry Pier and Century particular concern was noticed. The concerned Link was received on 27 May 2019. barge which emitted dark smoke was removed from site. Nevertheless, the Contractor was reminded to provide adequate mitigation measures (e.g. toolbox training to the workers, regular inspection, replacement of filter) and regular maintenance to all construction vessel to prevent dark smoke emission. In addition, the Contractor was reminded to review the exhaust treatment system on the barges.

The monitoring results for air quality monitoring (1-hour TSP) complied with the Action/Limit Levels in the reporting period. One (1) Action level exceedance for construction noise monitoring was recorded from one (1) environmental complaint related to noise disturbance. The monitoring results for construction noise monitoring complied with the Limit levels in the reporting period.

Based on the information provided by the ER and the Contractor, supplemented results of water quality monitoring and ad-hoc site inspection, there was no project-related exceedance recorded for water quality after preliminary investigation. The Contractor was reminded to implement all relevant mitigation measures outlined in the EIA Report and EP submissions, in particular, the Contractor was reminded to strictly implement the mitigation measures specified in the Silt Curtain Deployment Plan. In addition, the Contractor was reminded to further review the work sequence during the morning period to avoid starting up of multiple work vessels at the same time that located near resident and implement noise mitigation measures to reduce noise nuisance to the nearby residential area. The ET will continue to check the implementation status of the mitigation measures.

Statistics on complaints, notifications of summons, successful prosecutions are summarised in <i>Annex H</i> .

3.1 CONSTRUCTION PROGRAMME FOR THE COMING MONTH

Works to be undertaken in the next monitoring period of June 2019 are summarized in *Table 3.1* below, together with the key issues and the key mitigation measures:

Table 3.1 Major Activities for the Next Reporting Period

Activities	Key Issues	Key Mitigation Measures
Land-based Works	-	
 Roads, drainage, sewerage works and backfilling work at Area 58 (near Man Tung Road) Diversion of existing box culvert Land-based ground investigation works Installation of prefabricated vertical drain Land DCM works Placing of sorted public fill 	 Dust emission Handling and storage of C&D materials generated from construction activities Noise from plant operation Emission of dark smoke from PMEs Efficiency of wastewater and drainage management Efficiency of flood management for rainy season 	 Good site practices Regular water spraying on stockpiles, unpaved haul road and land filling area Sorting and reuse of C&D materials as far as practicable Use of QPME and noise barrier/acoustic mat Regular maintenance of PMEs Implementation of wastewater and drainage management
Marine-based Works		
 Laying of geotextile and sand blanket for reclamation works and DCM works Placing of sorted public fill DCM works Marine ground investigation works Installation of prefabricated vertical drain 	 Elevation in impact on Water Quality due to sediment loss from sand blanket laying and marine filling works Potential filling material drop from barges Disturbance to Chinese White Dolphin Noise from marine vessels and plant operation during normal working hours or restricted hours Dust emission during storage and transfer of sand/ sorted public fill Emission of dark smoke from marine vessel Potential surface runoff 	 Provision of perimeter silt curtain Implementation of Dolphin Watching for the marine-based works Provision of a leading seawall of at least 200m before marine filling works Strictly follow requirement under CNP for the use of PMEs and works within restricted period Regular water spraying and provide tarpaulin sheets coverage on stockpiles Regular maintenance of engines and mechanical equipment Use of acoustic mat and other noise mitigation measures when necessary Regular cleaning of accumulated sand/fill

Activities	Key Issues	Key Mitigation Measures
		materials at the edge of
		the barges

The ET will keep track on the construction works to confirm compliance of environmental requirements and the proper implementation of all necessary mitigation measures. The ET will also recommend to the Contractor about the environmental toolbox topics on the abovementioned key issues for the next reporting period.

3.2 MONITORING SCHEDULE FOR THE COMING MONTH

The tentative schedules for environmental monitoring in June 2019 are provided in *Annex I*.

4 CONCLUSION AND RECOMMENDATION

This EM&A Report presents the findings of the EM&A activities undertaken during the period from 1 to 31 May 2019 in accordance with the Updated EM&A Manual and the requirements of the Environmental Permit (*EP*-519/2016).

Air quality (1-hour TSP), noise and water quality (DO, turbidity and SS) were carried out in the reporting period.

The monitoring results for air quality monitoring (1-hour TSP) complied with the Action/ Limit levels in the reporting. One (1) Action level exceedance for construction noise monitoring was recorded from one (1) environmental complaint related to noise disturbance. The monitoring results for construction noise monitoring complied with the Limit levels in the reporting period. No Project-related Action/ Limit level exceedances were recorded for water quality after preliminary investigation.

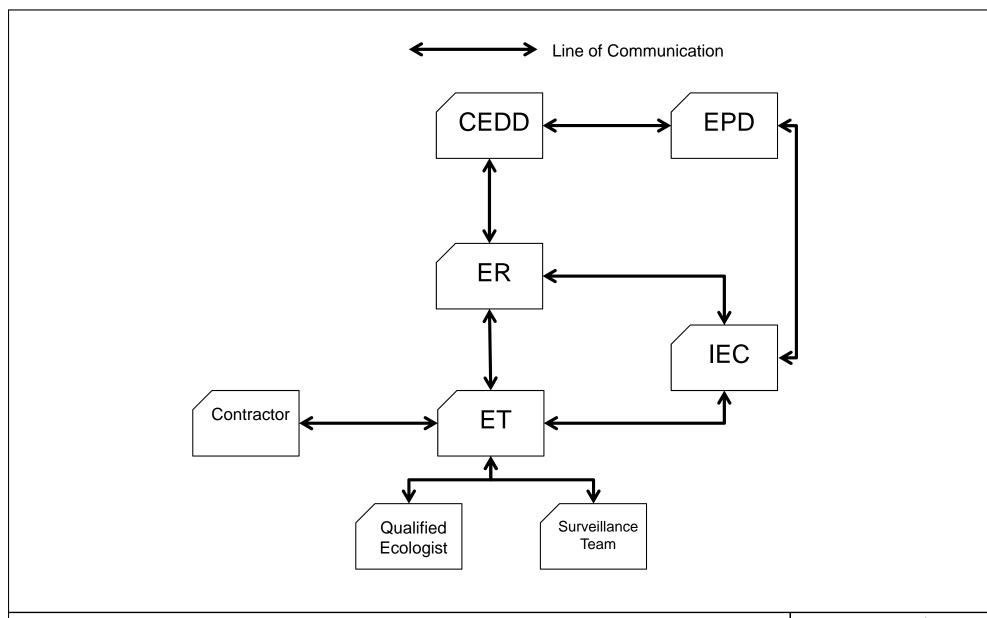
Environmental site inspections were carried out during the reporting period. Recommendations on remedial actions were given to the Contractor for the deficiencies identified during the site inspections.

There was no notification of summons or prosecution recorded in the reporting period. One environmental complaint related to noise disturbance from Tung Chung East Reclamation Project was received on 25 May 2019 and one environmental complaint related to dark smoke emission by barge at the sea area between Tung Chung New Development Ferry Pier and Century Link was received on 27 May 2019. Investigations were conducted for the environmental complaint in accordance with the complaint handling process as stated in the Complaint Management Plan.

The ET will keep track on the construction works to confirm compliance of environmental requirements and the proper implementation of all necessary mitigation measures.

Annex A

Project Organisation



Annex A

Project Organization for Environmental Works

Environmental Resources Management



Annex B

Environmental Mitigation Implementation Schedule

Note: Chapters 1 to 2 of the EIA report present the background information of the Project, identified concurrent projects, objectives and scope for various environmental aspects, and description on alternative options and construction description. Chapters 3 to 12 of the EIA report present the EIA findings and mitigation measures are described below with cross-reference to the EIA report. Chapters 13 to 15 describe the environmental monitoring requirements, summary of environmental outcomes and conclusion.

EIA Ref.	EM&A Log Ref	Recommended Mitigation Measures	Objectives of the Recommended Measures & Main Concerns to address	Implementation Agent	Location / Timing	Implementation Stage	Requirements and / or standards to be achieved
Common	Mitigation	Measures (Applicable to ALL Project Components, including D	Ps and Non-DPs)				
Construc	tion Dust In	npact					
S3.4.6	D1	Water spraying every hour on exposed worksites and haul road.	Minimize dust impact at the nearby sensitive receivers	Contractor	All construction sites	Construction stage	APCO To control the dust impact to meet HKAQO and TM-EIAO criteria
S3.4.6	D2	The contractor shall follow the procedures and requirements given in the Air Pollution Control (Construction Dust) Regulation	Minimize dust impact at the nearby sensitive receivers	Contractor	All construction sites	Construction stage	APCO To control the dust impact to meet HKAQO and TM-EIAO criteria
S3.4.6	D3	The following dust suppression measures should be incorporated to control the dust nuisance throughout the construction phase: • Any excavated or stockpile of dusty material should be covered entirely by impervious sheeting or sprayed with water to maintain the entire surface wet and then removed or backfilled or reinstated where practicable within 24 hours of the excavation or unloading; • Any dusty materials remaining after a stockpile is removed should be wetted with water and cleared from the surface of roads;	Minimize dust impact at the nearby sensitive receivers	Contractor	All construction sites	Construction stage	APCO To control the dust impact to meet HKAQO and TM-EIAO criteria

EIA Ref.	EM&A Log Ref	Recommended Mitigation Measures	Objectives of the Recommended Measures & Main Concerns to address	Implementation Agent	Location / Timing	Implementation Stage	Requirements and / or standards to be achieved
		• A stockpile of dusty material should not be extended beyond the pedestrian barriers, fencing or traffic cones;					
		• The load of dusty materials on a vehicle leaving a construction site should be covered entirely by impervious sheeting to ensure that the dusty materials do not leak from the vehicle;					
		 Where practicable, vehicle washing facilities with high pressure water jet should be provided at every discernible or designated vehicle exit point. The area where vehicle washing takes place and the road section between the washing facilities and the exit point should be paved with concrete, bituminous materials or hardcores; 					
		 When there are open excavation and reinstatement works, hoarding of not less than 2.4m high should be provided as far as practicable along the site boundary with provision for public crossing. Good site practice shall also be adopted by the Contractor to ensure the conditions of the hoardings are properly maintained throughout the construction period; 					
		• The portion of any road leading only to construction site that is within 30m of a vehicle entrance or exit should be kept clear of dusty materials;					
		• Surfaces where any pneumatic or power-driven drilling, cutting, polishing or other mechanical breaking operation takes place should be sprayed with water or a dust suppression chemical continuously;					
		 Any area that involves demolition activities should be sprayed with water or a dust suppression chemical immediately prior to, during and immediately after the activities so as to maintain the entire surface wet; 					
		• Where a scaffolding is erected around the perimeter of a building under construction, effective dust screens,					

EIA Ref.	EM&A Log Ref	Recommended Mitigation Measures	Objectives of the Recommended Measures & Main Concerns to address	Implementation Agent	Location / Timing	Implementation Stage	Requirements and / or standards to be achieved
		sheeting or netting should be provided to enclose the scaffolding from the ground floor level of the building, or a canopy should be provided from the first floor level up to the highest level of the scaffolding;					
		• Any skip hoist for material transport should be totally enclosed by impervious sheeting;					
		• Every stock of more than 20 bags of cement or dry pulverised fuel ash (PFA) should be covered entirely by impervious sheeting or placed in an area sheltered on the top and the 3 sides;					
		• Cement or dry PFA delivered in bulk should be stored in a closed silo fitted with an audible high level alarm which is interlocked with the material filling line and no overfilling is allowed;					
		• Loading, unloading, transfer, handling or storage of bulk cement or dry PFA should be carried out in a totally enclosed system or facility, and any vent or exhaust should be fitted with an effective fabric filter or equivalent air pollution control system; and					
		• Exposed earth should be properly treated by compaction, turfing, hydroseeding, vegetation planting or sealing with latex, vinyl, bitumen, shortcrete or other suitable surface stabiliser within six months after the last construction activity on the construction site or part of the construction site where the exposed earth lies.					
S3.4.6	D4	Implement regular dust monitoring under EM&A programme during the construction stage.	Monitoring of dust impact	Contractor	Selected dust monitoring stations	Construction stage	• TM-EIAO

EIA Ref.	EM&A Log Ref	Recommended Mitigation Measures	Objectives of the Recommended Measures & Main Concerns to address	Implementation Agent	Location / Timing	Implementation Stage	Requirements and / or standards to be achieved
Construc	ction Noise						
S4.3.4	NI	 Implement the following good site management practices: only well-maintained plant should be operated on-site and plant should be serviced regularly during the construction programme; machines and plant (such as trucks, cranes) that may be in intermittent use should be shut down between work periods or should be throttled down to a minimum; plant known to emit noise strongly in one direction, where possible, be orientated so that the noise is directed away from nearby NSRs; silencers or mufflers on construction equipment should be properly fitted and maintained during the construction works; mobile plant should be sited as far away from NSRs as possible and practicable; material stockpiles, site office and other structures should be effectively utilised, where practicable, to screen noise 	Control construction airborne noise	Contractor	All construction sites where practicable	Construction stage	• Annex 5, TM-EIAO
S4.3.4	N2	from on-site construction activities. Use of quiet plant which should be made reference to the Powered Mechanical Equipment (PME) listed in the Technical Memorandum or the Quality Powered Mechanical Equipment (QPME) / other commonly used PME listed in Environmental Protection Department (EPD) web pages as far as possible which includes the Sound Power Level (SWLs) for specific quiet PME.	Reduce the noise levels of plant items	Contractor	All construction sites where practicable	Construction stage	• Annex 5, TM-EIAO
S4.3.4	N3	Install movable temporary noise barriers (typical design is wooden framed barrier with a small-cantilevered upper portion of superficial density no less than 7kg/m² on a skid	Screen the noisy plant items to be used at all	Contractor	All construction sites where	Construction stage	• Annex 5, TM- EIAO

EIA EM&A Ref. Log Ro	Racammandad Mittaatian Magairea	Objectives of the Recommended Measures & Main Concerns to address	Implementation Agent	Location / Timing	Implementation Stage	Requirements and / or standards to be achieved
	footing with 25mm thick internal sound absorptive lining), and full enclosure, screen the noisy plants including air compressors, generators etc.	construction sites		practicable		
S4.3.4 N4	Implement a noise monitoring under EM&A programme.	Monitor the construction noise levels at the selected representative locations	Contractor	Selected noise monitoring stations	Construction stage	• TM-EIAO
Operational Noise	(Road Traffic Noise)					
S4.5.4 N5	Provide a series of noise mitigation measures including low noise surfacing material, noise barriers, facades with no openable window, school boundary walls and architectural fins before occupation of the protected NSRs. Locations of noise mitigation measures are stated as following: Year 2023: • Facade with no openable window at B1-1 and B1-2 for TCE; TCV-6 for TCW • 1.5m long architectural fin at B1-1 and B1-2 for TCE • Approx. 50m long, 4m high school boundary wall at possible school development near Tung Chung Area 39 • Approx. 120m long, 5m high vertical barrier with 3m cantilevered arm at 45° at the corner at junction between Chung Mun Road and Road L24 • Approx. 210m long LNRS along Chung Mun Road • Approx. 160m long LNRS along Road L24 • Approx. 160m long LNRS along Road L30	from road traffic	Relevant government departments / Private developers	Refer to Figure 6.1, Figure 6.1a- b, Figure 6.2, Figures 6.2a-b, Figure 6.3, Figures 6.3a-d, Figure 6.4, and Figures 6.4a-e	of the Project for existing NSRs. While for mitigation measures to protect planned NSRs, it should be constructed before population intake	
	 Approx. 210m long LNRS along Chung Mun Road Approx. 160m long LNRS along Road L24 					

EIA Ref.	EM&A Log Ref	Recommended Mitigation Measures	Objectives of the Recommended Measures & Main Concerns to address	Implementation Agent	Location / Timing	Implementation Stage	Requirements and / or standards to be achieved
		D1-2, D2-3 and D2-4 for TCE; TCV-6 for TCW					
		• 1.5m long architectural fin at B1-1, B1-2 and D2-4 for TCE; TCV-1 for TCW					
		• Approx. 60m long, 5m high school boundary wall along Road L3					
		• Approx. 70m long, 5m high school boundary wall with 3m cantilevered arm at 45° along Road L3					
		• Approx. 50m long, 4m high school boundary wall at possible school development near Tung Chung Area 39					
		 Approx. 120m long, 5m high vertical barrier with 3m cantilevered arm at 45° at the corner at junction between Chung Mun Road and Road L24 					
		Approx. 210m long LNRS along Chung Mun Road					
		Approx. 160m long LNRS along Road L24					
		• Approx. 160m long LNRS along Road L30					
		Year 2027:					
		• Facade with no openable window at A1-1, A1-2, A2-1, A2-2, A2-3, A2-4, B1-1, B1-2, D1-1, D1-2, D2-3 and D2-4 for TCE; TCV-6 for TCW					
		• 1.5m long architectural fin at A2-1, A2-4, B1-1, B1-2 and D2-4 for TCE;					
		• 1.8m long architectural fin at A1-1, A1-2, A2-1 and A2-4					
		• Approx. 60m long, 5m high school boundary wall along Road L3					
		• Approx. 70m long, 5m high school boundary wall with 3m cantilevered arm at 45° along Road L3					
		• Approx. 50m long, 4m high school boundary wall at					

EIA Ref.	EM&A Log Ref	Recommended Mitigation Measures	Objectives of the Recommended Measures & Main Concerns to address	Implementation Agent	Location / Timing	Implementation Stage	Requirements and / or standards to be achieved
		possible school development near Tung Chung Area 39					
		 Approx. 120m long, 5m high vertical barrier with 3m cantilevered arm at 45° at the corner at junction between Chung Mun Road and Road L24 					
		Approx. 210m long LNRS along Chung Mun Road					
		• Approx. 160m long LNRS along Road L24					
		• Approx. 160m long LNRS along Road L30					
		Year 2045:					
		• Facade with no openable window at A1-1, A1-2, A2-1, A2-2, A2-3, A2-4, B1-1, B1-2, C1-1, C2-1, C2-2, D1-1, D1-2, D2-3, D2-4, E1-4 and E1-5 for TCE; TCV-1 and TCV-6 for TCW					
		• 1.5m long architectural fin at A2-1, A2-4, B1-1, B1-2, C1-1 and D2-4 for TCE; TCV-1 for TCW					
		• 1.8m long architectural fin at A1-1, A1-2, A2-1, A2-4 and C1-1					
		• Approx. 100m long, 5m high absorptive vertical barrier along Road D3					
		• Approx. 50m long, 5m high absorptive vertical barrier with 3m cantilevered arm at 45° along Road L7					
		• Approx. 60m long, 5m high school boundary wall along Road L3					
		• Approx. 70m long, 5m high school boundary wall with 3m cantilevered arm at 45° along Road L3					
		• Approx. 80m long, 4m high school boundary wall along Road L2					
		• Approx. 40m long, 3m high school boundary wall along Road L2					

EIA Ref.	EM&A Log Ref	Recommended Mitigation Measures	Objectives of the Recommended Measures & Main Concerns to address	Implementation Agent	Location / Timing	Implementation Stage	Requirements and / or standards to be achieved
		Approx. 50m long, 4m high school boundary wall at possible school development near Tung Chung Area 39					
		• Approx. 120m long, 5m high vertical barrier with 3m cantilevered arm at 45° at the corner at junction between Chung Mun Road and Road L24					
		Approx. 210m long LNRS along Chung Mun Road					
		Approx. 160m long LNRS along Road L24					
		Approx. 160m long LNRS along Road L30					
Operatio	nal Noise (I	Fixed Noise)					
S4.6.4	N6	For existing and planned NSRs which are located near to the proposed noise sources, the following tentative noise mitigation measures are considered: • All the pumps should be enclosed inside building structures; • Proper selection of quiet plant to reduce the tonality at NSRs; • Installation of silencer / acoustic enclosure / acoustic louvers for the exhaust of ventilation system. • For underground train stations, sound attenuators with sufficient attenuations can be installed to the ventilation shafts. • Openings of ventilation system should be located away from NSRs.	Reduce operation fixed noise	Relevant government departments / Future Operator	All plant rooms where practicable	Prior to operation of the Project	Noise Control Ordinance and its TM, TM- EIAO
0	nal Noise (I	D. (1.37. to)					

EIA Ref.	EM&A Log Ref	Recommended Mitigation Measures	Objectives of the Recommended Measures & Main Concerns to address	Implementation Agent	Location / Timing	Implementation Stage	Requirements and / or standards to be achieved
S4.8.4	N7	 Facade with no openable windows for residential block at B1-2 1.5m long architectural fin at B1-2 Before Phase 3 is occupied: It should be noted that Railway Stations at TCE and TCW and its associated railway system is a Designated Project under Item A.2 of Schedule 2 of TM-EIAO. Hence, the proposed mitigation measures are tentative for cumulative assessment purpose in this EIA and all the mitigation measures will be revised by the railway operator during their Schedule 2 EIA. Approx. 325m long, semi enclosure along the tracks of Tung Chung Line facing B0-2 and COM-1 Approx. 210m long, semi enclosure along the tracks of Tung Chung Line facing A1-2 and C1-1 Approx. 390m long, semi enclosure along the track of Tung Chung Line to Tung Chung direction facing C1-1 to C2-1 Approx. 630m long, semi enclosure along the track of Tung Chung Line to Hong Kong direction facing C1-1 and C2-1 	Reduce operation rail noise	government	Refer to Figure 6.1, Figure 6.1a-b, Figure 6.2, Figures 6.2a-b, Figures 6.3a-d, Figure 6.4, and Figures 6.4a-e	population intake	Noise Control Ordinance and its TM, TM- EIAO

EIA Ref.	EM&A Log Ref	Recommended Mitigation Measures	Objectives of the Recommended Measures & Main Concerns to address	Implementation Agent	Location / Timing	Implementation Stage	Requirements and / or standards to be achieved
Water Q	uality (Const	ruction Phase)					
S5.4.3	W1	 General Construction Activities In accordance with the Practice Note for Professional Persons on Construction Site Drainage, Environmental Protection Department, 1994 (ProPECC PNI/94), best management practices should be implemented on site as far as practicable. The best practices are detailed below: At the start of site establishment, perimeter cut-off drains to direct off-site water around the site should be constructed with internal drainage works. Channels, earth bunds or sand bag barriers should be provided on site to direct stormwater to silt removal facilities.; Diversion of natural stormwater should be provided as far as possible. The design of temporary on-site drainage should prevent runoff going through site surface, construction machinery and equipment in order to avoid or minimize polluted runoff. Sedimentation tanks with sufficient capacity, constructed from pre-formed individual cells of approximately 6 to 8 m3 capacities, are recommended as a general mitigation measure which can be used for settling surface runoff prior to disposal. The system capacity shall be flexible and able to handle multiple inputs from a variety of sources and suited to applications where the influent is pumped; The dikes or embankments for flood protection should be implemented around the boundaries of earthwork areas. Temporary ditches should be provided to facilitate the runoff discharge into an appropriate watercourse, through a silt/sediment trap. The silt/sediment traps should be incorporated in the permanent drainage channels to enhance deposition rates; 	To minimize water quality impact from construction site runoff and general construction activities	Contractor	All construction sites where applicable	Construction stage	Water Pollution Control Ordinance ProPECC PN1/94 TM-EIAO TM-DSS
		• The design of efficient silt removal facilities should be					

EIA Ref.	EM&A Log Ref	Recommended Mitigation Measures	Objectives of the Recommended Measures & Main Concerns to address	Implementation Agent	Location / Timing	Implementation Stage	Requirements and / or standards to be achieved
		based on the guidelines in Appendix A1 of ProPECC PN 1/94. The detailed design of the sand/silt traps should be undertaken by the contractor prior to the commencement of construction;					
		Construction works should be programmed to minimize surface excavation works during the rainy seasons (April to September). All exposed earth areas should be completed and vegetated as soon as possible after earthworks have been completed. If excavation of soil cannot be avoided during the rainy season, or at any time of year when rainstorms are likely, exposed slope surfaces should be covered by tarpaulin or other means;					
		All drainage facilities and erosion and sediment control structures should be regularly inspected and maintained to ensure proper and efficient operation at all times and particularly following rainstorms. Deposited silt and grit should be removed regularly and disposed of by spreading evenly over stable, vegetated areas;					
		If the excavation of trenches in wet periods is necessary, it should be dug and backfilled in short sections wherever practicable. Water pumped out from trenches or foundation excavations should be discharged into storm drains via silt removal facilities;					
		All open stockpiles of construction materials (for example, aggregates, sand and fill material) should be covered with tarpaulin or similar fabric during rainstorms. Measures should be taken to prevent the washing away of construction materials, soil, silt or debris into any drainage system;					
		Manholes (including newly constructed ones) should always be adequately covered and temporarily sealed so as to prevent silt, construction materials or debris being washed into the drainage system and storm runoff being					

EIA Ref.	EM&A Log Ref	Recommended Mitigation Measures	Objectives of the Recommended Measures & Main Concerns to address	Implementation Agent	Location / Timing	Implementation Stage	Requirements and / or standards to be achieved
		directed into foul sewers;					
		Precautions to be taken at any time of year when rainstorms are likely, actions to be taken when a rainstorm is imminent or forecasted, and actions to be taken during or after rainstorms are summarized in Appendix A2 of ProPECC PN 1/94. Particular attention should be paid to the control of silty surface runoff during storm events;					
		 All vehicles and plant should be cleaned before leaving a construction site to ensure no earth, mud, debris and the like is deposited by them on roads. An adequately designed and sited wheel washing facilities should be provided at every construction site exit where practicable. Wash-water should have sand and silt settled out and removed at least on a weekly basis to ensure the continued efficiency of the process. The section of access road leading to, and exiting from, the wheel-wash bay to the public road should be paved with sufficient backfall toward the wheel-wash bay to prevent vehicle tracking of soil and silty water to public roads and drains; 					
		Oil interceptors should be provided in the drainage system downstream of any oil/fuel pollution sources. The oil interceptors should be emptied and cleaned regularly to prevent the release of oil and grease into the storm water drainage system after accidental spillage. A bypass should be provided for the oil interceptors to prevent flushing during heavy rain;					
		Construction solid waste, debris and rubbish on site should be collected, handled and disposed of properly to avoid water quality impacts;					
		All fuel tanks and storage areas should be provided with locks and sited on sealed areas, within bunds of a capacity equal to 110% of the storage capacity of the largest tank to prevent spilled fuel oils from reaching water sensitive.					

EIA Ref.	EM&A Log Ref	Recommended Mitigation Measures	Objectives of the Recommended Measures & Main Concerns to address	Implementation Agent	Location / Timing	Implementation Stage	Requirements and / or standards to be achieved
		 Regular environmental audit on the construction site should be carried out in order to prevent any malpractices. Notices should be posted at conspicuous locations to remind the workers not to discharge any sewage or wastewater into the water bodies, mangroves and open sea. 					
S5.4.3	W2	 Sewage from workforce Portable chemical toilets and sewage holding tanks are recommended for handling the construction sewage generated by the workforce. A licensed contractor should be employed to provide appropriate and adequate portable toilets and be responsible for appropriate disposal and maintenance; Notices should be posted at conspicuous locations to remind the workers not to discharge any sewage or wastewater into the nearby environment during the construction phase of the Project; Regular environmental audit on the construction site should be conducted in order to provide an effective control of any malpractices and achieve continual improvement of environmental performance on site. 	To minimize water quality from sewage effluent in construction phase	Contractor	All construction sites where practicable	Construction stage	Water Pollution Control Ordinance TM-DSS
S5.4.3	W3	Construction Works and Bridge Works near Tung Chung Stream • Use precast structures or other similar approaches	To prevent any construction works in river and avoid any direct water quality impact to Tung Chung Stream	Contractor	All construction sites where practicable	Construction stage	• ProPECC PN1/94
S5.4.3	W4	 Construction Works of Sewage Pumping Stations A buffer zone of about 20m or about 30m will be zoned to 	To avoid any direct water quality impact to Tung Chung Stream	Contractor	All construction sites where	Construction stage	• ProPECC PN1/94

EIA Ref.	EM&A Log Ref	Recommended Mitigation Measures	Objectives of the Recommended Measures & Main Concerns to address	Implementation Agent	Location / Timing	Implementation Stage	Requirements and / or standards to be achieved
		prevent any construction works near river.			practicable		
S5.4.3	W5	 Construction Work of Fresh Water and Salt Water Reservoirs Good site management as stipulated in ProPECC PN1/94 will be fully implemented to avoid polluted liquid or solid wastes from falling into the river waters or drainage. 	To avoid water quality impact	Contractor	All construction sites where practicable	Construction stage	• ProPECC PN1/94
S5.4.3	W6	 Construction of Storm Water Management Facilities and Polder Scheme Good site management as stipulated in ProPECC PN1/94 will be fully implemented to avoid polluted liquid or solid wastes from falling into the river waters or drainage. 	To avoid any direct water quality impact to Tung Chung Stream		All construction sites where practicable	Construction stage	• ProPECC PN1/94
S5.4.3	W7	Groundwater and Runoff for Tunnel Works • Cut-and-Cover method for the underpass at Road D1 in Tung Chung East to minimise the intrusion of groundwater. Good site management as stipulated in ProPECC PN1/94 will be fully implemented to avoid polluted liquid or solid wastes from falling into the river waters or drainage.	To avoid water quality impact	Contractor	All construction sites where practicable	Construction stage	• ProPECC PN1/94
S5.5.8	W8	 Good Management Practice in Construction Phase The following good site management practices shall be adopted for the filling works: Water quality monitoring shall be implemented to ensure effective control of water pollution and recommend additional mitigation measures required; The decent speed of grabs shall be controlled to minimize the seabed impact and to reduce the volume of overdredging; A perimeter silt curtain shall be installed during the entire 	To avoid water quality impact	Contractor	All construction sites where practicable	Construction stage	• ProPECC PN1/94

EIA Ref.	EM&A Log Ref	Recommended Mitigation Measures	Objectives of the Recommended Measures & Main Concerns to address	Implementation Agent	Location / Timing	Implementation Stage	Requirements and / or standards to be achieved
		reclamation periods;					
		Barges or hoppers shall not be filled to a level which will cause overflow of materials or pollution of water during loading or transportation;					
		Excess materials shall be cleaned from the decks and exposed fittings of barges before the vessels are moved;					
		Plants should not be operated with leaking pipes and any pipe leakages shall be repaired quickly;					
		Adequate freeboard shall be maintained on barges to reduce the likelihood of decks being washed by wave action;					
		 All vessels should be sized so that adequate clearance is maintained between vessels and the seabed in all tide conditions, to ensure that undue turbidity is not generated by turbulence from vessel movement or propeller wash; and 					
		• The works shall not cause foam, oil, grease, litter or other objectionable matter to be present in the water within and adjacent to the works site.					
S5.5.8	W9	The recovered C&D materials for filling would be ensured no floating or non-inert material by visual inspection, quality assurance, etc.	To avoid water quality impact	Contractor	All construction sites where practicable	Construction stage	• Waste Disposal Ordinance

EIA Ref.	EM&A Log Ref	Recommended Mitigation Measures	Objectives of the Recommended Measures & Main Concerns to address	Implementation Agent	Location / Timing	Implementation Stage	Requirements and / or standards to be achieved
Water Qu	ality (Opera	tional Phase)					
S5.6.10	W10	 The following mitigation measures will be implemented to TCV East, North and West SPS, upgraded CMRSPS, proposed TCE West SPS and TCE East SPS 100% standby pump capacity with spare pump of 50% pump capacity Dual-feed power supply Wet well storage providing up to 6-hours ADWF capacity (equivalent to about 4 hours of response time during peak flow condition); and Emergency communication mechanism amongst relevant government departments. 	To prevent the impact due to the emergency discharge at TCW and TCE	DSD	Proposed Sewage Pumping Station at TCW and TCE	Operational Stage	• DSD's Sewerage Manual
S5.6.10	W11	 The following mitigation measures will be implemented to gravity sewers and rising mains Adopt high density polyethylene (HDPE) pipe for proposed gravity sewers and rising mains. Further protection on proposed rising mains with concrete surround will be provided to mitigate the risk of bursting. 	To minimize the risk of bursting and hence bursting discharge from gravity sewers and rising mains	DSD	Proposed rising mains within TCE and TCW	Operational Stage	-
S5.6.10	W12	Maintenance Dredging for the Proposed Marina Silt curtain should be deployed to reduce the sediment dispersion from the dredging inside the marina.	To reduce the sediment dispersion	Future operator	Proposed marina at TCE	Operational Stage	-

EIA Ref.	EM&A Log Ref	Recommended Mitigation Measures	Objectives of the Recommended Measures & Main Concerns to address	Implementation Agent	Location / Timing	Implementation Stage	Requirements and / or standards to be achieved
Sewage d	and Sewerag	e Treatment Implications					
S6.5.4	SS1	 Emergency Discharge of Proposed TCV West SPS, TCV East SPS, TCV North SPS and Upgraded CMRSPS The following mitigation measures will be implemented to TCV East, North and West SPS, and upgraded CMRSPS: 100% standby pumping capacity within each SPS, with spare pump up to 50% pumping capacity stockpiled in each SPS for any emergency use Twin rising mains Dual-feed power supply Emergency storage facilities up to 6-hours ADWF capacity; and Emergency communication mechanism amongst relevant government departments. 	To prevent the impact due to the emergency discharge at TCW	DSD	Proposed Sewage Pumping Station at TCW	Operational stage	N/A
S6.5.4	SS2	 Emergency Discharge of Proposed TCE West SPS and TCE East SPS In order to minimize the impact due to the emergency discharge, the following precautionary measures shall be included in the design of sewage pumping station: 100% standby pumping capacity within each SPS, with spare pump up to 50% pumping capacity stockpiled in each SPS for any emergency use Twin rising mains Dual-feed power supply Emergency storage facilities up to 6-hours ADWF capacity; and Emergency communication mechanism amongst relevant 	To minimize the impact due to the emergency discharge at TCE	DSD	Proposed Sewage Pumping Station at TCE	Operational stage	N/A

EIA Ref.	EM&A Log Ref	Recommended Mitigation Measures	Objectives of the Recommended Measures & Main Concerns to address	Implementation	Location / Timing	Implementation Stage	Requirements and / or standards to be achieved
		government departments.					
S6.5.4	SS3	The following mitigation measures will be implemented to prevent pipe bursting on Rising Mains within TCE and TCW: • Strong pipe – use HDPE pipe with welded joints • Concrete encasement – concrete surround all rising mains	To minimize the risk of bursting and hence bursting discharge from gravity sewers and rising mains		Proposed rising mains within TCE and TCW		N/A

EIA Ref.	EM&A Log Ref	Recommended Mitigation Measures	Objectives of the Recommended Measures & Main Concerns to address	Implementation Agent	Location / Timing	Implementation Stage	Requirements and / or standards to be achieved
Waste Ma	nagement (Construction Waste)					
S7.4.1	WM1	 Good Site Practices The following good site practices are recommended throughout the construction activities: nomination of an approved personnel, such as a site manager, to be responsible for the implementation of good site practices, arrangements for collection and effective disposal to an appropriate facility, of all wastes generated at the site; training of site personnel in site cleanliness, appropriate waste management procedures and concepts of waste reduction, reuse and recycling; provision of sufficient waste disposal points and regular collection for disposal; imposition of penalty system on Contractors' improper behaviours when illegal dumping and landfilling outside their respective construction sites, i.e. on nearby farmlands and riverbanks, are reported; appropriate measures to minimise windblown litter and dust during transportation of waste by either covering trucks or by transporting wastes in enclosed containers; regular cleaning and maintenance programme for drainage systems, sumps and oil interceptors; and the contractor should prepare a Waste Management Plan (WMP) as part of the Environmental Management Plan (EMP) in accordance with the ETWB TC(W) No. 	Minimize generation during construction	Contractor	All construction sites	Construction stage	Waste Disposal Ordinance
		19/2005 for construction phase. The EMP should be submitted to the Engineer for approval. Mitigation measures proposed in the EIA Report and the EM&A Manual should be adopted.					

EIA Ref.	EM&A Log Ref	Recommended Mitigation Measures	Objectives of the Recommended Measures & Main Concerns to address	Implementation Agent	Location / Timing	Implementation Stage	Requirements and / or standards to be achieved
S7.4.1	WM2	 Waste Reduction Measures Waste reduction is best achieved at the planning and design phase, as well as by ensuring the implementation of good site practices. The following recommendations are proposed to achieve reduction: segregate and store different types of waste in different containers, skip or stockpiles to enhance reuse or recycling of materials and their proper disposal; proper storage and site practices to minimize the potential for damage and contamination of construction materials; plan and stock construction materials carefully to minimize amount of waste generated and avoid unnecessary generation of waste; sort out demolition debris and excavated materials from demolition works to recover reusable/recyclable portions (i.e. soil, broken concrete, metal etc.); provide training to workers on the importance of appropriate waste management procedures, including waste reduction, reuse and recycling. 	Reduce waste generation	Contractor	All construction sites	Construction stage	• Waste Disposal Ordinance
S7.4.1	WM3	 Storage of Waste The following recommendation should be implemented to minimize the impacts: waste such as soil should be handled and stored well to ensure secure containment; and Depends on actual site activities, certain locations within the site area would be used for storage of waste to enhance reuse. However, there would not be any designated location for storage of waste, and the storage locations would need to be adjusted to suite actual site conditions; 	Good site practice to minimize the waste generation and recycle the C&D materials as far as practicable so as to reduce the amount for final disposal		All construction sites	Construction stage	 Land (Miscellaneous Provisions) Ordinance Waste Disposal Ordinance ETWB TCW No. 19/2005

EIA Ref.	EM&A Log Ref	Recommended Mitigation Measures	Objectives of the Recommended Measures & Main Concerns to address	Implementation Agent	Location / Timing	Implementation Stage	Requirements and / or standards to be achieved
S7.4.1	WM4	Collection and Transportation of Waste The following recommendation should be implemented to minimize the impacts: • remove waste in timely manner; • employ the trucks with cover or enclosed containers for waste transportation; • obtain relevant waste disposal permits from the appropriate authorities; and • disposal of waste should be done at licensed waste disposal facilities.	Minimize waste impacts from storage	Contractor	All construction sites	Construction stage	Waste Disposal Ordinance
S7.4.1	WM5	 Excavated and C&D Materials Wherever practicable, C&D materials should be segregated from other wastes to avoid contamination and ensure acceptability at public fill reception facilities or reclamation sites. The following mitigation measures should be implemented in handling the excavated and C&D materials: maintain temporary stockpiles and reuse excavated fill material for backfilling; carry out on-site sorting; make provisions in the Contract documents to allow and promote the use of recycled aggregates where appropriate; and implement a trip-ticket system for each works contract to ensure that the disposal of C&D materials are properly documented and verified, so as to avoid the illegal dumping and landfilling of C&D materials on farmlands/ riverbanks at TCW; The recommended C&D materials handling should include: 	Minimize waste impacts from excavated and C&D materials	Contractor	All construction sites	Construction Stage	 Land (Miscellaneous Provisions) Ordinance Waste Disposal Ordinance ETWB TCW No. 19/2005 Project Administrative Handbook for Civil Engineering Works, 2012 Edition

EIA Ref.	EM&A Log Ref	Recommended Mitigation Measures	Objectives of the Recommended Measures & Main Concerns to address	Implementation Agent	Location / Timing	Implementation Stage	Requirements and / or standards to be achieved
		On-site sorting of C&D materials					
		Reuse of C&D materials					
		Use of Standard Formwork and Planning of Construction Materials purchasing					
S7.4.1	WM6	Provision of Wheel Wash Facilities Wheel wash facilities have to be provided at the site entrance before the trucks leaving the works area. Dust disturbance due to the trucks transportation to the public road network could be minimized by such arrangement.	Minimize waste impacts from trucks transportation	Contractor	All construction sites	Construction Stage	N/A
\$7.4.1	WM7	Excavated Contaminated Soil As a precaution, it is recommended that standard good site practice should be implemented during the construction phase to minimize any potential exposure to contaminated soils or groundwater.	Remediate contaminated soil	Contractor	All construction sites where applicable	Construction stage	 Practice Guide for Investigation and Remediation of Contaminated Land
S7.4.1	WM8	 Excavated Marine Sediments Reference has been made to the sediment testing results. Possible mitigation measures to handle the contaminated/uncontaminated sediment are summarized as follows. All construction plant and equipment shall be designed and maintained to minimise the risk of silt, sediments, contaminants or other pollutants being released into the water column or deposited in the locations other than designated location. All vessels shall be sized such that adequate draft is maintained between vessels and the sea bed at all states of the tide to ensure that undue turbidity is not generated by turbulence from vessel movement or propeller wash. Adequate freeboard shall be maintained on barges to 	Handle excavated sediment	Contractor	All construction sites where applicable	Construction stage	• ETWB-TCW 34/2002

EIA Ref.	EM&A Log Ref	Recommended Mitigation Measures	Objectives of the Recommended Measures & Main Concerns to address	Implementation Agent	Location / Timing	Implementation Stage	Requirements and / or standards to be achieved
		ensure that decks are not washed by wave action.					
S7.4.1	WM9	 Dumping of excavated sediment Keep and produce logs and other records to demonstrate compliance and ensure journeys are consistent with designated locations Comply with the conditions in the dumping permit. All bottom dumping vessels (hopper barges) shall be fitted with tight fittings seals to their bottom openings to prevent leakage of material. The excavated sediment shall be placed into the disposal pit by bottom dumping. Contaminated marine mud shall be transported by split barge of not less than 750m³ capacity and capable of rapid opening and discharge at the disposal site. Discharge shall be undertaken rapidly and the hoppers shall be closed immediately. Sediment adhering to the sides of the hopper shall not be washed out of the hopper and the hopper shall remain closed until the barge returns to the disposal site. For Type 3 special disposal treatment, sealing of contaminant with geosynthetic containment before dropping into designated mud pit. A geosynthetic containment method is a method whereby the sediments are sealed in geosynthetic containers and, the containers would be dropped into the designated contaminated mud pit where they would be covered by further mud disposal and later by the mud pit capping at the disposal site, thereby fulfilling the requirements for fully confined mud disposal. 	Handle excavated sediment	Contractor	All construction sites where applicable	Construction stage	• ETWB-TCW 34/2002
S7.4.1	WM10	Chemical Waste	Control the chemical waste and ensure proper	Contractor	All construction	Construction stage	

EIA Ref.	EM&A Log Ref	Recommended Mitigation Measures	Objectives of the Recommended Measures & Main Concerns to address	Implementation Agent	Location / Timing	Implementation Stage	Requirements and / or standards to be achieved
		If chemical wastes are produced at the construction site, the Contractors should register with EPD as chemical waste producer. Chemical wastes should be stored in appropriate containers and collected by a licensed chemical waste collector. Chemical wastes (e.g. spent lubricant oil) should be	storage, handling and disposal.		sites		(Chemical Waste) General) Regulation
		recycled at an appropriate facility as far as possible, while the chemical waste that cannot be recycled should be disposed of at either the Chemical Waste Treatment Centre, or another licensed facility, in accordance with the Waste Disposal (Chemical Waste) (General) Regulation.					• Code of Practice on the Packaging, Labelling and Storage of Chemical Waste
S7.4.1	WM11	General Refuse General refuse should be stored in enclosed bins separately from construction and chemical wastes. Recycling bins should also be placed to encourage recycling.	Minimize production of the general refuse and avoid odour, pest and litter impacts		All construction sites	Construction stage	Waste Disposal Ordinance
		 Preferably enclosed and covered areas should be provided for general refuse collection and routine cleaning for these areas should also be implemented to keep areas clean. A reputable waste collector should be employed to remove general refuse on a daily basis. 					
S7.4.1	WM12	Floating Refuse accumulated along the seawall The floating refuse along seawall should be collected to avoid accumulation. In addition, proper seawall design should be employed, and regular checking and cleaning of floating refuse should be implemented.	Control floating refuse and ensure proper disposal	Contractor	Construction sites along seawall	Construction stage	Waste Disposal Ordinance
Waste Ma	ınagement (Operational Waste)					
S7.4.2	WM13	Illegal dumping and landfilling	Prevent waste from	Relevant	All	Operational stage	

EIA Ref.	EM&A Log Ref	Recommended Mitigation Measures	Objectives of the Recommended Measures & Main Concerns to address	Implementation Agent	Location / Timing	Implementation Stage	Requirements and / or standards to be achieved
		As a Development Permission Area (DPA) plan will be issued by the Town Planning Board as a temporary measure before the formal Outline Zoning Plan (OZP) for Tung Chung New Town Extension is adopted, statutory right to guide and control the development and use of land would be authorised. Should there be illegal dumping and landfilling observed/ reported on nearby farmlands and riverbanks, the government authority should take all necessary actions including but not limited to prosecution to remediate the circumstances.	illegal dumping and landfilling	government departments	construction		
\$7.4.2	WM14	 Municipal Solid Waste A reputable waste collector should be employed to remove general refuse on a daily basis. A 4-bin recycling system for paper, metals, plastics and glass should be adopted together with a general refuse bin. They should be placed in prominent places to promote waste separation at source. All recyclable materials should be collected by recyclers. 	Remove general refuse generated from the proposed development	FEHD/ Relevant Operators	All construction sites	Operational stage	Waste Disposal Ordinance
S7.4.2	WM15	Chemical Waste Localized chemical waste storage areas should be located close to the source of waste generation for temporary storage. Drum-type containers with proper labelling should be used to collect chemical wastes for storage at the designated areas. A licensed collector should be employed for the chemical waste collection and the chemical wastes	Reduce chemical waste due to waste handling	Contractors/ Relevant Operators	All construction sites	Operational stage	
		 chemical waste collection and the chemical wastes should be disposed at an appropriate facility, such as Chemical Waste Treatment Centre (CWTC) in Tsing Yi. Collection receipts issued by the licensed collector showing the quantities and types of chemical waste taken off-site and details of the treatment facility should be kept for record. 					

EIA Ref.	EM&A Log Ref	Recommended Mitigation Measures	Objectives of the Recommended Measures & Main Concerns to address	Implementation	Location / Timing	Implementation Stage	Requirements and / or standards to be achieved
S7.4.2	WM16	 Floating Refuse accumulated along seawall The floating refuse along seawall should be collected to avoid accumulation. 	Control floating refuse and ensure proper disposal		Along seawall	Operational stage	Waste Disposal Ordinance
S7.4.2	WM17	Floating Refuse inside Marina • Floating refuse at the marina will be collected and disposed by the licensed waste collector and as required.	Reduce floating refuse washing up onto marina by currents and wind	-	Marina	Operational stage	Waste Disposal Ordinance

EIA Ref.	EM&A Log Ref	Recommended Mitigation Measures	Objectives of the Recommended Measures & Main Concerns to address	Implementation Agent	Location / Timing	Implementation Stage	Requirements and / or standards to be achieved
Land Con	tamination						
S8.4.1	LCI	Undertaking environmental Site Inspection (SI) for all potentially contaminated sites as listed in the Contamination Assessment Plan (CAP).	contamination potential before the		All potentially contaminate d sites as listed in the CAP	Prior to the construction stage	 Annex 19 of the TM-EIAO, Guidelines for Assessment of Impact On Sites of Cultural Heritage and Other Impacts (Section 3 : Potential Contaminated Land Issues); Guidance Manual for Use of Risk-Based Remediation Goals (RBRGs) for Contaminated Land Management; Guidance Notes for Contaminated Land Assessment and Remediation; and Practice Guide for Investigation and Remediation of Contaminated Land

EIA Ref.	EM&A Log Ref	Recommended Mitigation Measures	Objectives of the Recommended Measures & Main Concerns to address	Implementation Agent	Location / Timing	Implementation Stage	Requirements and / or standards to be achieved
							• Recommendation s in Health Risk Assessment
S8.4.2	LC2	Re-appraisal would be required for the surveyed sites, other remaining areas of the PDAs and the works areas for the associated infrastructures because the development of these sites/ areas would only commence a number of years later, which may allow changes in the land usage of these sites and may give rise to potential land contamination issues. The Project Proponent's appointed consultant would prepare a supplementary CAP presenting the findings of the reappraisal and strategy of the recommended SI, if required, and submit to EPD for review and approval.	, , ,		All the surveyed sites as listed in the CAP, other remaining areas of the PDAs and works areas for the associated infrastructur es	Prior to the construction stage	Ditto
S8.5	LC3	After approval of the supplementary CAP and upon completion of the SI works, the PP should prepare and submit a Contamination Assessment Report (CAR) for all potentially contaminated sites listed in the CAP to EPD for agreement.	Present the findings of SI and evaluate the level and extent of potential contamination		All the surveyed sites as listed in the CAP, other remaining areas of the PDAs and works areas for the associated infrastructures	Prior to the construction stage	Ditto
S.8.5	LC4	Preparation and submission of Remediation Action Plan (RAP) to EPD for agreement if land contamination is confirmed.	Recommend appropriate mitigation measures for the contaminated soil and groundwater identified in the	Detailed Design	All the surveyed sites as listed in the CAP, other remaining	Prior to the construction stage	Ditto

EIA Ref.	EM&A Log Ref	Recommended Mitigation Measures	Objectives of the Recommended Measures & Main Concerns to address	Implementation Agent	Location / Timing	Implementation Stage	Requirements and / or standards to be achieved
			assessment if remediation is required		areas of the PDAs and works areas for the associated infrastructu res		
S.8.5	LC5	Preparation and submission of Remediation Report (RR) to EPD for agreement.	Demonstrate that the decontamination work is adequate and is carried out in accordance with the endorsed CAR and RAP	Detailed Design Consultant /	All the surveyed sites as listed in the CAP, other remaining areas of the PDAs and works areas for the associated infrastructures	Prior to the construction stage	Ditto

EIA Ref.	EM&A Log Ref	Recommended Mitigation Measures	Objectives of the Recommended Measures & Main Concerns to address	Implementation Agent	Location / Timing	Implementation Stage	Requirements and / or standards to be achieved
Ecology	(Design Ph	ase)					
S9.8.1	EC1	Development under the Project have avoided all the recognised sites of conservation importance, including Country Parks,	To protect the recognised sites of conservation importance and habitats inside	PlanD	TCW	RODP	Not available
S9.8.1	EC2	About 30m buffer zone at the two main branches and the joined outlet section of Tung Chung Stream; and about 20m buffer for the major tributary at Ngau Au of Tung Chung Stream	To protect the Tung Chung Stream	PlanD	Tung Chung Stream	RODP	Not available
S9.8.2	EC3	Detailed designs should avoid the encroachment of important habitats (e.g. Fung Shui Wood) within the Project Site	To protect the important habitats within Project Site	PlanD	TCW	Design Phase	Not available
S9.8.2	EC4	Detailed designs of noise barriers to prevent bird collision	To prevent bird collision	HyD	Noise barriers	Design Phase	• Guidelines on Design of Noise Barriers
S9.8.2	EC5	Measures and suitable designs of sewage pumping stations to prevent emergency discharge accidents in TCE and TCW 100% standby pumping capacity within each SPS, with spare pump up to 50% pumping capacity stockpiled in each SPS for any emergency use Twin rising mains Dual-feed power supply Emergency storage facilities up to 6-hours ADWF capacity; and Emergency communication mechanism amongst relevant government departments.	To protect the water bodies from impacts due to emergency discharge in TCE and TCW	DSD	Proposed and Upgraded Sewage pumping stations at TCE and TCW	Design Phase	• DSD standards

EIA Ref.	EM&A Log Ref	Recommended Mitigation Measures	Objectives of the Recommended Measures & Main Concerns to address	Implementation Agent	Location / Timing	Implementation Stage	Requirements and / or standards to be achieved
Ecology (Construction	on Phase)					
S9.8.2	EC6	Adoption of non-dredged reclamation method	To maintain the marine water quality	Contractor	Reclamation area of TCE and Road P1	Construction phase	• EIA • Contractual requirements
S9.8.3	EC7	Compensation woodland planting	To compensate loss of woodland, fung shui wood and orchard	Contractor	Uphill of Sheung Lei Pai FSW and Tung Chung Road	Construction phase	EIA Contractual requirements
S9.8.3	EC8	Planting of emergent plant	To provide habitats for this Jhora Scrub Hopper, and to compensate the loss of their habitats (wet abandoned agricultural land) in northern section of Fong Yuen	DSD / Contractor	Inside the future River Park	Construction phase	EIA Contractual requirements
S9.8.3	EC9	Capture-and-translocation exercise	Minimize the potential impact to amphibian species of conservation importance including Romer's Tree Frog and Chinese Bullfrog due to site formation	For public works, provided by the government departments responsible for the construction of those public works or the site formation works. For TCV-1 and	Public works near the eastern branch of Tung Chung Stream, in particular 1) the River Park, 2) the Distributor Road along	Capture-and- translocation exercise before commencement of site formation	 EIA Contractual requirements Explanatory statement of the OZP (for private lots)

EIA Ref.	EM&A Log Ref	Recommended Mitigation Measures	Objectives of the Recommended Measures & Main Concerns to address	Implementation Agent	Location / Timing	Implementation Stage	Requirements and / or standards to be achieved
				TCV-5, where the lands within mostly belong to private lots, the future project proponents of those private lots, via the established mechanism for land transaction application.	the eastern branch of Tung Chung Stream, 3) the road upgrade along the existing Shek Mun Kap Road, and 4) the attenuation and treatment ponds in TCV-k, TCV-e, TCV-l, TCV-c, and TCV-n. Also be required in private lands in TCV-1 and TCV-5		
S9.8.3	EC10	Preservation and/or Transplantation of plant species of conservation importance and the following monitoring of preserved/transplanted plant individuals	Protection of plant species of conservation importance	For public works, provided by the government departments responsible for the construction of those public works or the site formation works.	Within construction sites All areas for public works Also be required in private lands	For preservation and/or transplantation, before commencement of site formation.	Contractual requirements

EIA Ref.	EM&A Log Ref	Recommended Mitigation Measures	Objectives of the Recommended Measures & Main Concerns to address	Implementation Agent	Location / Timing	Implementation Stage	Requirements and / or standards to be achieved
				For TCV-1, where the lands within mostly belong to private lots, the future project proponents of those private lots, via the established mechanism for land transaction application.	in TCV-1.		
S9.8.3	EC11	Defining and maintaining construction site boundaries (including erection of site hoarding, fences etc.)	Screen construction disturbance to the nearby habitats	Contractor	Along the boundary of construction sites and buffer zones of Tung Chung Streams, along the boundary of mature woodland and Fung Shui Wood, and along the boundary between TCV-6 and the middle section of Fong Yuen	Before commencement of site formation	• EIA • Contractual requirements
S9.8.3	EC12	Protection of Tung Chung Stream	Minimize the potential water pollution due to	Contractor	Within construction	Construction	• EIA

EIA Ref.	EM&A Log Ref	Recommended Mitigation Measures	Objectives of the Recommended Measures & Main Concerns to address	Implementation Agent	Location / Timing	Implementation Stage	Requirements and / or standards to be achieved
			construction of road crossings or other works near Tung Chung Stream		sites	phase	• Contractual requirements
S9.8.3	EC13	Implementation of standard site practices	Minimize the potential impact due to dust, noise and runoff during construction phase	Contractor	Within construction sites	Construction phase	• EIA • Contractual requirements
S9.8.4	EC14	Adopting Eco-shoreline design	To mitigate the impact of the marine loss	CEDD	Along future seawall	Construction stage	• EIA • Contractual requirements
S9.8.4	EC15	Strict enforcement on no-dumping	Minimise the potential impact to marine habitats	Contractor	In reclamation area as well as all works area and travel route of works vessels	Before and during construction phase	• EIA • Contractual requirements
\$9.8.4	EC16	Spill response plan	Minimise the potential impact to marine habitats	Contractor	In reclamation area as well as all works area and travel route of works vessels	Before and during construction phase	• EIA • Contractual requirements
S.9.8.4	EC17	Control and minimization of marine traffic by including using larger-sized barges, land transportation of materials, reuse of excavation and C&D materials and speed limits &	Reduce marine traffic	Contractor	In reclamation area as well	Construction phase	• EIA • Contractual

EIA Ref.	EM&A Log Ref	Recommended Mitigation Measures	Objectives of the Recommended Measures & Main Concerns to address	Implementation Agent	Location / Timing	Implementation Stage	Requirements and / or standards to be achieved
		regular routes of works vessels			as all works area and travel route of works vessels		requirements
S9.8.4	EC18	Dolphin exclusion zone and dolphin watching plan	Protection of CWD	Contractor	In reclamation area as well as all works area	Construction phase	• EIA • Contractual requirements
S9.8.4	EC19	Speed limits and regular routes of works vessels; Prepare and submit a "Works Vessel Travel Route Plan"	Protection of CWD	Contractor	In reclamation area as well as all works area	Construction phase	EIA Contractual requirements
S9.11.1	EC20	Monitoring of compensatory planting woodland	Monitor the survival of trees and establishment of the woodland	CEDD/ Contractor	Areas of compensator y woodland planting	Quarterly for 3 years after completion of planting works	• EIA • Contractual requirements
S9.11.1	EC21	Monitoring of translocated amphibians	Monitor the effectiveness of the translocation programme	Public works: Responsible government departments / Contractor Private lots: Private developers	Release sites for translocated amphibians	After translocation exercise. At least three surveys in each release site during the breeding season, preferably monthly between April and June,	 EIA Contractual requirements Explanatory statement of the OZP (for private lots)
S9.11.1	EC22	Monitoring of preserved / transplanted plant species	Monitor and evaluate	Public works:	Construction	After	• EIA

EIA Ref.	EM&A Log Ref	Recommended Mitigation Measures	Objectives of the Recommended Measures & Main Concerns to address	Implementation Agent	Location / Timing	Implementation Stage	Requirements and / or standards to be achieved
			the effectiveness of the preservation and transplantation programme.	Responsible government departments / Contractor Private lots: Private developers	sites for preserved plants; recipient sites for transplanted plants	transplantation or preservation. For transplanted individuals, for two years, monthly for the first year, and then quarterly for the second year. For the preserved individuals, monthly throughout the construction.	requirements
S9.11.1	EC23	Monitoring of Tung Chung Stream and Wong Lung Hang Stream EISs	Protect the EISs	Contractor	Tung Chung Stream and Wong Lung Hang Stream	Construction phase and post- construction phase	• EIA • Contractual requirements
9.11.2	EC24	Monitoring of Tung Chung Bay and Tai Ho Wan	Protect Tung Chung Bay and Tai Ho Wan	Contractor	Tung Chung Bay and Tai Ho Wan	Construction phase and post- construction phase	• EIA • Contractual requirements
Ecology (Operationa	l Phase)					
S9.11.1	EC25	Monitoring of emergent plant inside River Park	Monitor the survival of emergent plant	DSD/ Contractor	Three months after completion of planting in future River Park	Quarterly for 2 years after completion of planting works	EIAContractual requirements

EIA Ref.	EM&A Log Ref	Recommended Mitigation Measures		Implementation Agent	Location / Timing	Implementation Stage	Requirements and / or standards to be achieved
9.11.2	EC26	Eco-shoreline monitoring	Monitor the colonisation and establishment of fauna and/or flora, water quality, and recruitments of fisheries species	CEDD/ Contractor	Ecoshoreline at TCE PDA reclamation	phase twice in	• EIA • Contractual requirements

EIA Ref.	EM&A Log Ref	Recommended Mitigation Measures	Objectives of the Recommended Measures & Main Concerns to address	Implementation Agent	Location	Implementation Stage	Requirements and / or standards to be achieved		
Fisheries	sheries								
S10.8	F1	Good Site Practices	To protect the fisheries resources	Contractor	In reclamation area	Construction phase	• EIA • Contractual requirements		
S10.8	F2	No dumping	To protect the fisheries resources	Contractor	In reclamation area	Construction phase	• EIA • Contractual requirements		
S10.8	F3	Spill response plan	To protect the fisheries resources	Contractor	In reclamation area	Construction phase	• EIA • Contractual requirements		
S10.9	F4	Follow the mitigation measures proposed in the water quality assessment for the construction and operation phases of the project.	To protect the fisheries resources	Contractor	Waters in Northern Lantau	Construction phase and operation phase			
S10.9	F5	Follow the mitigation measure of eco-shoreline in ecology chapter for the construction and operation phases of the project.	To enhance the fisheries resources	Contractor	Eco- shorelines	Construction phase and operation phase			

EIA Ref.	EM&A Log Ref	Recommended Mitigation Measures	Objectives of the Recommended Measures & Main Concerns to address	Implementati on Agent	Location	Implementation Stage	Requirements and / or standards to be achieved
Landsca	pe and Visua	al (Construction Phase)					
S11.7 MM1	LV1	Optimisation of Construction Areas & Providing Temporary Landscape on Temporary Construction — Construction areas' control shall be enforced, where possible, to ensure that the landscape and visual impacts arising from the construction activities are minimised. It includes reduction of the extent of working areas and temporary works areas, management on storing and using the construction equipment and materials, and consideration of detailed schedules to shorten the construction period. Temporary landscape treatments are considered to be adopted such as applying hydro-seeding on temporary stockpiles and reclamation areas to alleviate the potential impacts.	Minimise the landscape and visual impacts arising from the construction activities	Relevant Government Departments / Private Sector	Through-out Tung Chung West (TCW) area and Tung Chung East (TCE) area	Construction Phase	
S11.7 MM2	LV2	Minimize Topographical Change – The footprint of construction elements and temporary works areas should be optimised to reduce topographical/landform changes, as well as reduce land take and interference with natural terrain. Where there is a need to significantly cut into the existing landform, retaining walls and cut slopes should be considered as appropriate. To minimize landform changes and land resumption, earthworks and engineered slopes should be designed to be a visually interesting, compatible with the surrounding landscape and to mimic the natural contouring and terrain as appropriate.	Reduce topographical changes and minimize land resumption	Relevant Government Departments / Private Sector	Through-out TCW area	Prior to Construction & Construction Phase	• GEO Publication No/1/2011, Technical Guidelines on Landscape Treatment for Slopes
S11.7 MM3	LV3	Preservation of Potentially Registerable OVTs, Rare and Protective Vegetation – Exiting trees to be retained within the Project Site should be carefully protected during construction. In particular Potentially Registerable OVTs are considered to be preserved according to ETWB	Protect and Preserve Trees	Relevant Government Departments / Private Sector	Onsite, particularly for TCW area	Prior to Construction & Construction Phase	• ETWB TC(W) No.29/2004 and DEVB TC(W)

EIA Ref.	EM&A Log Ref	Recommended Mitigation Measures	Objectives of the Recommended Measures & Main Concerns to address	Implementati on Agent	Location	Implementation Stage	Requirements and / or standards to be achieved
		Technical Circular (Works) No. 29/2004. Rare and Protective Vegetation shall be protected following Forestry Regulations (Cap.96) and Protection of Endangered Species of Animals and Plants Ordinance (Cap.586). Detailed Tree Protection Specification shall be provided in the Contract Specification according to DEVB TCW No. 10/2013 Tree Preservation. Following DEVB (GLTM) Guidelines for Tree Preservation during Development, the Contractor shall be required to submit, for approval, a detailed working method statement for the protection of trees prior to undertaking any works adjacent to all retained trees, including trees in contractor's works areas. A detailed tree survey will be carried out for the Tree Removal Application (TRA) process which will be carried out at the later detailed design stage of the Project. The detailed tree survey will propose which trees should be retained, transplanted or felled and will include details of tree protection measures for those trees to be retained.					No.10/2013. • Greening, Landscape and Tree Management Section (GLTM) of the Development Bureau, Guidelines on Tree Preservation during Development (April, 2015)
S11.7 MM4	LV4	Transplanting of Existing Trees – Trees unavoidably affected by the Project works should be transplanted where practical. Trees should be transplanted straight to their final receptor locations within the site and not held in a temporary nursery as far as possible. A detailed Tree Transplanting Specification shall be provided in the Contract Specification, where applicable. Sufficient time for necessary tree root and crown preparation periods shall be allowed in the project programme. A detailed transplanting proposal will be submitted to relevant government departments for approval in accordance with DEVB TCW 10/2013 and LAO PN 7/2007 and final locations of transplanted trees should be agreed prior to commencement of the work. For trees associated with highways e.g. roadside planting	Transplant Trees where suitable for transplantation	Relevant Government Departments / Private Sector	Onsite where possible, otherwise consider offsite locations	Prior to Construction & Construction Phase	 DEVB TC(W) No.10/2013 and LAO PN7/2007 HyD HQ/GN/13 Interim Guidelines for Tree Transplanting Works under Highways Department's Vegetation Maintenance

EIA Ref.	EM&A Log Ref	Recommended Mitigation Measures	Objectives of the Recommended Measures & Main Concerns to address	Implementati on Agent	Location	Implementation Stage	Requirements and / or standards to be achieved
		along highways, that are unavoidably affected and should be transplanted. HyD HQ/GN/13 'Interim Guidelines for Tree Transplanting Works under Highways Department's Vegetation Maintenance Ambit' should be referred to.					Ambit GLTM of the Development Bureau, Guidelines on Tree Preservation during Development (April, 2015)
S11.7 MM5	LV5	Screen hoarding — To reduce negative visual impact, construction site hoarding should be erected around the site to screen pedestrian level views into the construction area from visual sensitive receivers. Hoarding design should consider greening measures such as colour and form should be adopted to improve its visual appearance.	To screen undesirable views of the work site.	Relevant Government Departments / Private Sector	Through-out TCW and TCE areas	Construction Phase	
S11.7 MM6	LV6	Adopting Non-dredge Method for the Reclamation – In order to minimize the potential adverse impacts caused by the reclamation, a number of alternative construction methodologies has been critically examined. After considering all the options such as fully dredged, partially dredged and non-dredged methods for seawall construction and reclamation, non-dredged method for both the seawall construction and reclamation are recommended so as to minimize the generation of dredged sediment.	Minimize the potential adverse impacts caused by the reclamation	Relevant Government Departments / Private Sector	Through-out TCE area	Construction Phase	• Foreshore and Sea-bed (Reclamations) Ordinance (Cap.127)
S11.7 MM7	LV7	Protection of Natural Rivers and Streams – For all the natural rivers and streams inside the development area, in accordance with ETWB TCW 5/2005, consideration of protection measures should be made to minimize any impacts from the construction works, especially those	Protection of Natural Rivers and Streams Minimize the impacts from the construction works	Relevant Government Departments / Private Sector	Through-out TCW area	Prior to Construction & Construction Phase	 EPD ProPECC PN1/94 Construction Site Drainage. DSD Technical

EIA Ref.	EM&A Log Ref	Recommended Mitigation Measures	Objectives of the Recommended Measures & Main Concerns to address	Implementati on Agent	Location	Implementation Stage	Requirements and / or standards to be achieved
		development near Tung Chung Stream. According to the latest RODP, a 30m buffer zone will be zoned as "CA". Precast structures or other similar approaches will be used to prevent / minimise any construction works in river and thus to avoid any direct water quality impact. Good site management as stipulated in ProPECC PN1/94 will be fully implemented to avoid polluted liquid or solid wastes from falling into the river waters.					Circular No. 2/2004. • ETWB TC(W) No.5/2005 Protection of natural streams/rivers from adverse impacts arising from construction works
S11.7 MM8	LV8	Preservation of Natural Coastline – The natural coastline along the proposed "RO" of the RODP in TCW should be preserved. The remaining natural shorelines in Tung Chung Bay including sandy shores close to the Tung Chung old pier will be conserved as a Waterfront Park according to the latest RODP.	Preservation of Natural Coastline	Relevant Government Departments	Onsite where possible	Prior to Construction & Construction Phase	
S11.7 MM9	LV9	Providing Natural Rock Material/ Planting for Artificial Seawall – There would be inevitable permanent losses of marine waters (seabed and water column), and direct impacts on existing artificial seawalls due to the reclamation. To minimize the impacts, the design of the future seawall like 'eco-shoreline' could be improved to provide high ecological functions and mitigate the impact of the loss.	Mitigate the impacts on existing artificial seawalls	Relevant Government Departments	Onsite where possible	Prior to Construction & Construction Phase	
		An 'eco-shoreline' is any shoreline which provides beneficial functions to the local ecosystem through a range of active or passive solutions, whilst providing coastal protection. By means of using natural rock materials for artificial seawall and considering to introduce a native vegetation buffer directly behind the top of seawalls as appropriate to create habitat, shelter and a source of food					

EIA Ref.	EM&A Log Ref	Recommended Mitigation Measures	Objectives of the Recommended Measures & Main Concerns to address	Implementati on Agent	Location	Implementation Stage	Requirements and / or standards to be achieved
		for benefiting both terrestrial and aquatic species along the foreshore, these measures can help to enhance the ecological functions and 'natural-look' of the shoreline, and the potential impacts will be mitigated.					
Landscap	e and Visua	d (Operational Phase)					
S11.7 MM10	LV10	Compensatory Planting — Compensatory planting for felled trees shall be provided to the satisfaction of relevant Government departments. Required numbers and locations of compensatory trees shall be determined and agreed separately with Government during the Tree Removal Application process under DEVB TCW No. 10/2013 and LAO PN 7/2007. The location of compensatory planting is proposed at the potential open areas such as open spaces, amenity areas, open areas of the streetscapes including roadside planting, as well as the open areas within development lots. The species to be planted should be all native species, taken "Characteristics of Major Local Tree Species Propagated by AFCD" as a reference. A search of species to be planted will be conducted in a further detailed stage.	Compensate for trees and shrubs lost due to the Project	Relevant Government Departments / Private Sector	Onsite where possible, particular-ly for TCW area	Prior to Construction, Construction Phase & Maintenance in Operation Phase	DEVB TC(W) No.10/2013 and LAO PN 7/2007. GLTM of the Development Bureau, Guidelines on Tree Preservation during Development (April, 2015)
S11.7 MM11	LV11	Woodland Restoration – A search of area to mitigate the loss of woodland has been conducted. Priority has been given to the practicability of compensation of woodland within the boundary of RODP. Given the nature of the project is to provide development opportunities to satisfy the needs for the society in general and the aspirations of local communities, compensation of woodland is only possible for the areas beyond the RODP. It is considered that the areas adjoining the woodlands near the existing services reservoirs, and hillsides to the east of Tung Chung Road, would be suitable locations. The advantage of these locations is that there are existing woodlands immediately	Reprovide areas of woodland to compensate for those areas of quality woodland lost	CEDD/AFCD	In areas identified and as agreed with AFCD	Prior to Construction, Construction Phase & Maintenance in Operation Phase	DEVB Technical Circular Works 10/2013- Tree Preservation GLTM of the Development Bureau, Guidelines on Tree Preservation

EIA Ref.	EM&A Log Ref	Recommended Mitigation Measures	Objectives of the Recommended Measures & Main Concerns to address	Implementati on Agent	Location	Implementation Stage	Requirements and / or standards to be achieved
		downhill to the location and the Sheung Ling Pei Fung Shui Wood is further downhill behind Sheung Ling Pei Village, planting new woodland areas adjoining existing woodlands would form an ecological linkage and increase the overall habitat size, and hence would help to enhance the ecological and landscape values in the long run.					during Development (April, 2015)
		It is noted that the compensation trees for landscape impacts will also be planted near the future service reservoirs. The tree species to be planted should be all native species for woodland compensation, and the two areas uphill to Sheung Ling Pei should also make reference to the existing tree species reported in Fung Shui Woods habitat.					
S11.7 MM12	LV12	Screen Planting – Tall screen/buffer trees and shrubs should be planted to screen proposed structures such as roads and buildings. This measure will form part of the compensatory planting and will improve compatibility with the surrounding environment and create a pleasant pedestrian environment.	To screen proposed structures Improve compatibility with the surrounding environment	Relevant Government Departments	Through-out the working sites of the TCW and TCE areas	Prior to Construction, Construction Phase & Maintenance in Operation Phase	• HyD HQ/GN/15— Guidelines for Greening Works along Highways.
S11.7 MM13	LV13	Roadside Planting – Roadside greening is proposed alongside all roads within the possible developments. It will enhance local identity, if theme planting is used, and reduce visual impact through screening. At-grade road planting should be considered along central dividers and on road islands e.g. in the middle of roundabouts.	Soften the hard, straight edges and provide greening along the roads; Improve the visual amenity	Relevant Government Departments	Along new roads, and On appropriate viaducts	Prior to Construction, Construction Phase & Maintenance in Operation Phase	 HyD HQ/GN/15- Guidelines for Greening Works along Highways. Development Bureau Technical Circular Works No.2/2012 - Allocation of Space for Quality

EIA Ref.	EM&A Log Ref	Recommended Mitigation Measures	Objectives of the Recommended Measures & Main Concerns to address	-	Location	Implementation Stage	Requirements and / or standards to be achieved
							Greening on Roads

EIA Ref.	EM&A Log Ref	Recommended Mitigation Measures	Objectives of the Recommended Measures & Main Concerns to address	Implementati on Agent	Location	Implementation Stage	Requirements and / or standards to be achieved
S11.7 MM14	LV14	Aesthetic Design of Built Development – The planning of the revised RODP has considered reducing potential visual impacts, enhancing visual amenity and keeping visual corridors. The proposed development will ensure the building massing is compatible with its surroundings. To improve visual amenity, natural building materials could be used on building facades. For example, stone and timber should be considered for architectural features; light earthy tone colours such as shades of green, shades of grey, shades of brown and off-white should be considered for the façade treatment to reduce the visibility of the development components. The form, textures, finishes and colours of the proposed development components should aim to be compatible with the existing surroundings. It would only be implemented for public developments/projects.	Improve visual amenity of the new buildings, keep visual corridors and integrate as possible into the surrounding landscape	Relevant Government Departments	Through-out the TCW and TCE areas	Prior to Construction, Maintenance in Operation Phase	 Hong Kong Planning Standards and Guidelines (HKPSG) issued by the Planning Department (As at Aug 2011); PNAP APP- 152, Sustainable Building Design Guidelines
S11.7 MM15	LV15	Maximise Greening on Structures – The Government has been actively promoting greening in buildings and structures such as bridges to improve the environment. This includes actively implementing rooftop greening or vertical greening, as where practicable to enhance the cityscape and mitigate the heat island effect in urban areas. For the new built forms in TCW and TCE, it is considered the implementation of the following greening measures could alleviate the landscape and visual impacts of new development and help the development blend in with its surrounding landscape: • Sky Garden: Refuge floors or voids in building mass formed by partial removal of floor plates on certain building storeys or provision of freed up areas on certain building storeys provide opportunities for sky gardens for the proposed built development. It can allow views through the development to the background formed by the natural hillsides and	Maximise Greening coverage Enhance visual amenity, create visual corridors and integrate as possible into the surrounding landscape	Relevant Government Departments	On appropriate buildings and structures	Prior to Construction, Construction Phase & Maintenance in Operation Phase	Development Bureau Technical Circular (Works) No. 3/2012 Site Coverage of Greenery for Government Building Projects PNAP APP- 152, Sustainable Building Design Guidelines

EIA Ref.	EM&A Log Ref	Recommended Mitigation Measures	Objectives of the Recommended Measures & Main Concerns to address	Implementati on Agent	Location	Implementation Stage	Requirements and / or standards to be achieved
		enhance the visual amenity effectively. For public developments, relevant technical document Technical Circular (Works) No. 3/2012 Site Coverage of Greenery for Government Building Projects by Development Bureau in 2011 shall be referred to. For private developments, it is only applicable to sites with inadequate greening coverage and should be implemented in accordance with Sustainable Building Design Guidelines PNAP APP-152.					
		• Green Roof: The Architectural Services Department completed the Study on Green Roof Application in Hong Kong in 2007 which reviewed the latest concepts and design technology of green roof and recommended technical guidelines suitable for application in Hong Kong. The study will be taken into account to the new buildings to be built in TCW and TCE. Landscape and visual impact can be alleviated and the landscape and visual value can be enhanced. For private development, it is only applicable to sites with inadequate greening coverage and should be implemented in accordance with Sustainable Building Design Guidelines PNAP APP-152. Relevant technical document Technical Circular (Works) No. 3/2012 Site Coverage of Greenery for Government Building Projects by Development Bureau in 2011 shall be reference. For public developments, relevant technical document Technical Circular (Works) No. 3/2012 Site Coverage of Greenery for Government Building Projects by Development Bureau in 2011 shall be referred to. For private developments, it is only applicable to sites with inadequate greening coverage and should be implemented in accordance with Sustainable Building Design Guidelines PNAP APP-152.					
		Vertical Green: Planting of climbers to grow up					

EIA Ref.	EM&A Log Ref	Recommended Mitigation Measures	Objectives of the Recommended Measures & Main Concerns to address	Implementati on Agent	Location	Implementation Stage	Requirements and / or standards to be achieved
		vertical surfaces where appropriate (e.g. building edges), to soften hard structures and facilities. Relevant technical document Technical Circular (Works) No. 3/2012 Site Coverage of Greenery for Government Building Projects by Development Bureau in 2011 shall be observed. For public developments, relevant technical document Technical Circular (Works) No. 3/2012 Site Coverage of Greenery for Government Building Projects by Development Bureau in 2011 shall be reference. For private development, it is only applicable to sites with inadequate greening coverage and should be implemented in accordance with Sustainable Building Design Guidelines PNAP APP-152. • Greening on infrastructure: Planting could be provided on infrastructure such as bridges where appropriate to enhance greenery to soften its built edges. Screen planting could be provided near infrastructure to reduce any undesirable visual impacts.					
S11.7 MM16	LV16	Noise barrier design — The visual impact of noise mitigation measures will be mitigated by appropriate detailed design, including suitable combination of transparent and sound absorbent materials, appropriate colour selection of panels and supporting structures, or provision of at-grade planting of trees, shrubs and/or climbers camouflage to the barriers, as well as design of supporting structures to incorporate a high level of quality and aesthetics. A combination of transparent panels at top and solid panels at bottom would lighten the visual impact, and at the same time maintain the attractiveness by using colourful panels. The noise barriers would be implemented for District Distributor Roads and Local Distributor Roads at both TCE and TCW area.	Minimize the visual impact from the structures of noise barriers	HyD	Noise barriers within the TCW and TCE areas	Prior to Construction, Construction Phase & Maintenance in Operation Phase	 GLTM of the Development Bureau's Guidelines on Greening of Noise Barriers (April 2012). Guidelines on Design of Noise Barriers by HyD and EPD in 2003

EIA Ref.	EM&A Log Ref	Recommended Mitigation Measures	Objectives of the Recommended Measures & Main Concerns to address	Implementati on Agent	Location	Implementation Stage	Requirements and / or standards to be achieved
S11.7 MM17	LV17	Landscape Treatment for Polders & Attenuation Ponds – There would be polders and attenuation ponds in TCW. While they are primarily used for receiving and treating surface runoff and alleviating the flood risk during heavy rainfall, the design of those has provided an opportunity to have a synergy to enhance both the ecological and landscape values together.	Enhance the landscape and visual value	DSD	Polders & Attenuation Ponds where possible	Prior to Construction, Construction Phase & Maintenance in Operation Phase	
		Depending on detailed design, part of these attenuation ponds (mainly the biofiltration zone) could be refined in an appropriate manner, without compromising its primary functions of treating surface runoff and flood protection, to incorporate ecological and landscape design such as planting of aquatic plants and butterfly foodplant for providing the landscape and ecological enhancement.					
Landscape	e and Visua	l (Construction & Operational Phase)					
S11.7 MM18	LV18	Landscaping on Slopes – Hydro seeding of modified slopes should be done as soon as grading works are completed to prevent erosion and subsequent loss of landscape resources and character. Woodland tree seedlings and/ or shrubs should be planted where gradient and site conditions allow. In addition, landscape planting should be provided for the retaining structures associated with modified slopes where condition allow.	Enhance landscape value, plant diversity and their visual appearance	CEDD	Onsite, particularly in TCW area	Prior to Construction, Construction Phase & Maintenance in Operation Phase	• GEO Publication No.1/2011 Technical Guidelines on Landscape Treatment for Slopes by CEDD in 2011
S11.7 MM19	LV19	Landscape Treatment on Channelized Watercourses – For the channelized watercourses in Tung Chung Stream that will be dechannelized, the Drainage Services Department Practice Note No.1/2005 – Guidelines on Environmental Considerations for River Channel Design, should be considered and appropriate measures included ensuring the new watercourses match the existing as far as possible.	Avoid direct impacts on the watercourse Improve the visual amenity	CEDD	The channelized watercourses throughout the TCW area	Prior to Construction, Construction Phase & Maintenance in Operation Phase	• Drainage Services Department Practice Note No.1/2005 – Guidelines on Environmental

EIA Ref.	EM&A Log Ref	Recommended Mitigation Measures	Objectives of the Recommended Measures & Main Concerns to address	Implementati on Agent	Location	Implementation Stage	Requirements and / or standards to be achieved
		Measures can include enhancement planting to upgrade the channels as appropriate, including consideration of wetland planting along embankments where appropriate; as well as consideration of the best materials for the channel lining (e.g. gabion).					Considerations for River Channel Design
S11.7 MM20	LV20	Light Control – Construction day and night time lighting should be controlled to minimize glare impact to adjacent VSRs during the construction stage. Street and night time lighting shall also be controlled to minimize glare impact to adjacent VSRs during the operation phase.	Minimize negative glare impact to adjacent VSRs	Relevant Government Departments / Private Sector	Through-out the TCW and TCE areas	Construction Phase & Operation Phase	

EIA Ref.	EM&A Log Ref	Recommended Mitigation Measures	Objectives of the Recommended Measures & Main Concerns to address	Implementation Agent	Location / Timing	Implementation Stage	Requirements and / or standards to be achieved
Cultural 1	Heritage Im	pact (Construction and Operational Phase)					
S.12.5	СН1	Terrestrial Archaeology • Implement rescue excavations/ survey-cum-rescue excavations/ further surveys after land resumption and prior to any construction works (see Figure 14.1 for the locations of rescue excavations/survey-cum-rescue excavations/further survey)	Rescue excavations to salvage archaeological data and cultural materials Survey-cum-rescue excavations to better locate and design the follow up rescue excavations Further surveys to obtain sufficient data for formulation of appropriate mitigation measures	Future Private Developer	After land resumption and prior to any construction works	resumption and	 Guidelines for Cultural Heritage Impact Assessment TM-EIAO Annex 10 and Annex 19 Antiquities and Monuments Ordinance
S.12.5	CH2	Terrestrial Archaeology Implement watching brief during construction phase (see Figure 14.1 for the locations of watching brief)	To identify and record any archaeological material or features revealed during construction phase	Future Private	During construction phase	During construction phase	

EIA Ref.	EM&A Log Ref	Recommended Mitigation Measures	Objectives of the Recommended Measures & Main Concerns to address	Implementation Agent	Location / Timing	Implementation Stage	Requirements and / or standards to be achieved
EM&A P	roject						
S13.2	EM1	An Independent Environmental Checker needs to be employed as per the EM&A Manual.	Control EM&A Performance	Project Proponent	All constructi on sites	Construction stage	• EIAO Guidance Note No.4/2010 • TM-EIAO
S13.2 – 13.4	EM2	 An Environmental Team needs to be employed as per the EM&A Manual. Prepare a systematic Environmental Management Plan to ensure effective implementation of the mitigation measures. An environmental impact monitoring needs to be implementing by the Environmental Team to ensure all the requirements given in the EM&A Manual are fully complied with. 	Perform environmental monitoring & auditing	Project Proponent	All constructi on sites	Construction stage	• EIAO Guidance Note No.4/2010 • TM-EIAO

Docum ent Ref.	EM&A Log Ref	Recommended Mitigation Measures	Objectives of the Recommended Measures & Main Concerns to address	Implementation Agent	Location / Timing	Implementation Stage	Requirements and / or standards to be achieved
Works Ve	essel Travel	Routes (Extracted from Works Vessel Travel Route Plan subm	itted under Condition 2.13 of	the EP)			
S3.2	WVTR1	All works vessels shall be equipped with Global Positional System (GPS) or equivalent automatic identification system (AIS) for real time tracking and monitoring of their travel routing, speed and anchorage points. The system shall be capable to record and analyse the travel routing, speed and anchorage points.	Control EM&A Performance	Contractor	All marine constructi on sites	Construction stage	EIA Contractual requirements
S3.3.1	WVTR2	 Once approaching or leaving the entrance of the silt curtain, all vessels will travel at a speed no greater than 8 knots between the site and boundary of The Brothers Marine Park. The vessels can then navigate at normal speed (8-12 knots) after that distance unless other restrictions are imposed. If any dolphins are sighted within 250m of a vessel then the vessel will slow down to a speed no greater than 5 knots for at least 3 minutes after the last sighting. 	Protection of CWD	Contractor	All marine constructi on sites	Construction stage	• EIA • Contractual requirements
S3.3.2	WVTR3	All captains and the supervising staff should undergo training to learn about local dolphins and porpoises. They should be trained to be aware of the protocol for dolphin friendly" vessel operation (refer to the Code of Conduct for Dolphin Watching Activities from AFCD).	Protection of CWD	Contractor	All marine constructi on sites	Construction stage	• EIA • Contractual requirements
S3.3.2	WVTR4	Training on the requirements of the WVTRP would be provided for construction vessels' personnel to follow, which should include the details of the normal operational routings of the construction works vessels and reporting of deviations from the normal operational routings of the construction works vessels. The training course will be given to the licensed vessel captains by the trainers before commencement of work and refreshment course will be provided every quarter.	Protection of CWD	Contractor	All marine constructi on sites	Construction stage	EIA Contractual requirements

Docum ent Ref.	EM&A Log Ref	Recommended Mitigation Measures	Objectives of the Recommended Measures & Main Concerns to address	Implementation Agent	Location / Timing	Implementation Stage	Requirements and / or standards to be achieved
Deploym	ent of Silt C	urtain(s) (Extracted from Silt Curtain Deployment Plan submi	tted under Condition 2.16 of	the EP)			
S4	SCD1	Before the start of the installation work, Qualified Ecologists with dolphin monitoring experience shall scan the exclusion zone for at least 30 minutes. If dolphins are observed in the exclusion zone, the installation work shall be delayed until the dolphins left the area.	Protection of CWD	Contractor	All marine constructi on sites	Construction stage	• EIA • Contractual requirements
S4	SCD2	If dolphins are observed within the exclusion zone during the installation work, the relevant part of the work shall cease until the dolphins left the area.	Protection of CWD	Contractor	All marine constructi on sites	Construction stage	• EIA • Contractual requirements
S5	SCD3	On-board supervisors will be assigned to check the condition of the silt curtain before commencement of works every day. An inspection checklist will be kept on site for record purpose.	Silt Curtain Integrity	Contractor	All marine constructi on sites	Construction stage	• EIA • Contractual requirements
S5	SCD4	For the tentative arrangement of silt curtain under adverse weather, the silt curtain will not be temporary removed during adverse weather. However, related works will be suspended immediately if silt curtain is found any damaged.	Silt Curtain Integrity	Contractor	All marine constructi on sites	Construction stage	• EIA • Contractual requirements
S5	SCD5	Diver inspection shall be carried out if necessary to inspect the installation and decommission of silt curtain to ensure proper installation and functioning of the silt curtain according to the design drawings. Nearby marine works will resume after repairing of the damaged silt curtains.	Silt Curtain Integrity	Contractor	All marine constructi on sites	Construction stage	• EIA • Contractual requirements
S5	SCD6	Refuse around the silt curtain will be collected at regular intervals on a daily basis so that water behind the silt curtains will be kept free from floating debris.	Waste Management	Contractor	All marine constructi on sites	Construction stage	• EIA • Contractual requirements

EIA Ref.	EM&A Log Ref	Recommended Mitigation Measures	Objectives of the Recommended Measures & Main Concerns to address	Implementation Agent	Location / Timing	Implementation Stage	Requirements and / or standards to be achieved
-------------	-----------------	---------------------------------	---	-------------------------	----------------------	-------------------------	---

Post-planting Monitoring and Maintenance (Details to be provided after the submission of Detailed Compensatory Woodland Planting Plan as required under EP Condition 2.22)

EIA Ref.	EM&A Log Ref	Recommended Mitigation Measures	Objectives of the Recommended Measures & Main Concerns to address	Implementation Agent	Location / Timing	Implementation Stage	Requirements and / or standards to be achieved
-------------	-----------------	---------------------------------	---	-------------------------	----------------------	-------------------------	---

Use of New Low Noise Road Surfacing Material(s) (Details to be provided after the submission of Plan for Review of Use of New Low Noise Road Surfacing Material(s) as required under EP Condition 2.23)

EIA Ref.	EM&A Log Ref	Recommended Mitigation Measures	Objectives of the Recommended Measures & Main Concerns to address	Implementation Agent	Location / Timing	Implementation Stage	Requirements and / or standards to be achieved
	Follow-up actions to be taken by the Contractor and Dump Truck Drivers in case of Illegal Dumping and Landfilling of C&D Materials (Extracted from Waste Management Plan submitted under Condition 2.24 of the EP)						
S5.4	WM1	Investigation report will be prepared by the Contractor and submit to ER within 2 working days.	Control EM&A Performance		All constructi on sites		EP Contractual requirements
S5.4	WM2	The Contractor will discuss with ER for the follow up actions (e.g. warning letter, cease operation, etc.) if required.	Control EM&A Performance	Contractor	All constructi on sites		• EP • Contractual requirements

Annex C

Status of Submissions and Implementation Status of Mitigation Measures under EP

Annex C Status of Submissions and Implementation Status of Mitigation Measures under EP

EP	Submission / Implementation Status	Status
Condition	· -	
2.1	Set up of Community and Professional	Community and Professional Liaison
	Liaison Groups	Groups were set up.
2.1	Complaint Management Plan	Accepted by EPD
2.5	Employment of Qualified Ecologist(s)	Qualified Ecologists have been
		employed to carry out work relating to
		ecological aspects.
2.6	Employment of Surveillance Team	Surveillance Team has been employed
0.11	M 10 11	to conduct regular site inspection.
2.11	Management Organizations	Accepted by EPD
2.12	Construction Works Schedule and Location Plans	Accepted by EPD
2.13	Works Vessel Travel Route Plan	Assented by EPD
2.13	Eco-shoreline Implementation Plan	Accepted by EPD To be prepared no later than 3 months
2.14	Eco-shoremie implementation i fan	before the commencement of
		construction of the eco-shoreline at
		TCE
2.15	Dolphin Watching Plan	Updated Plan was submitted on 21
	1 0	September 2018 and accepted by EPD
		on 12 October 2018
2.16	Silt Curtain Deployment Plan	Updated Plan was submitted and
		accepted by EPD on 9 November 2018
		(1)
2.17	Spill Response Plan	Accepted by EPD
2.18	Plan on Provision of Buffer Zones	To be prepared no later than 3 months
		before the commencement of
		construction works at Tung Chung
2.10	D: D I DI	Valley
2.19	River Park Plan	To be prepared no later than 3 months
		before the commencement of
		construction works at Tung Chung
2.20	Habitat Enhancement and Translocation	Valley To be prepared no later than 3 months
2.20	Plan for Amphibian Species of	before the commencement of
	Conservation Importance	construction works at Tung Chung
	corpor varion importance	Valley
2.21	Detailed Preservation and/or	To be prepared no later than 3 months
	Translocation Plan for Plant Species of	before the commencement of
	Conservation Importance	construction works at Tung Chung
		Valley
2.22	Detailed Compensatory Woodland	To be prepared no later than 3 months
	Planting Plan	before the commencement of
		construction works at Tung Chung
		Valley
2.23	Plan for Review of Use of New Low Noise	To be prepared no later than 3 months
	Road Surfacing Material(s)	before the commencement of
2.24	Maria Managara Di	roadworks
2.24	Waste Management Plan	Accepted by EPD

EP Condition	Submission / Implementation Status	Status
2.25	(i) no dredging of marine sediment shall	Under implementation
	be carried out for the Project	
	(ii) all reclamation filling works shall be	Under implementation
	carried out within a leading seawall of	
	at least 200m; and	Under implementation
	(iii) silt curtains surrounding the reclamation area shall be deployed in	Onder implementation
	accordance with the Silt Curtain	
	Deployment Plan	
2.26	Implement Silt Curtain Deployment Plan	Under implementation
	and Spill Response Plan	
2.27	Implement dolphin exclusion zone of	Under implementation
	250m around the reclamation site at Tung	
	Chung East during the installation of the	
	perimeter silt curtains and any re- deployment of the perimeter silt curtains	
	by Qualified Ecologist(s)	
2.28	Once the perimeter silt curtains are	Under implementation
	installed or re-deployed, the Dolphin	•
	Watching Plan shall be implemented as	
	part of the EM&A programme	
2.29	(i) no underwater blasting and	Under implementation
	percussive piling shall be carried out for	
	the Project; and (ii) air compressors and other noisy	Under implementation
	equipment mounted on works vessels	Chaci implementation
	shall be acoustically-decoupled	
2.30	Implement Works Vessel Travel Route	Under implementation
	Plan	
	Implement Eco-shoreline Implementation	To be implemented
	Plan	I In dou implementation
2.31	Implement Dolphin Watching Plan Implement Plan on Provision of Buffer	Under implementation To be implemented
2.31	Zones, River Park Plan, Habitat	To be impendicated
	Enhancement and Translocation Plan for	
	Amphibian Species of Conservation	
	Importance, Detailed Preservation and/or	
	Translocation Plan for Plant Species of	
	Conservation Importance and Detailed	
2 22	Compensatory Woodland Planting Plan	To be implemented
2.32	Implement Plan for review of the use of new road surfacing material(s)	To be implemented
	Implement Waste Management Plan	Under implementation
2.33	Install noise barriers and low noise road	To be implemented
	surfacing at the extended Chung Mun	-
	Road and Road D3	
	All noise mitigation measures	
	implemented shall be properly	
	maintained during the operation of the	
	above roads	

EP	Submission/Implementation Status	Status
Condition	one micron, impromentation outline	
2.34	Implement a deodouriser with an odour	To be implemented
	removal efficiency of at least 95% shall be	r
	installed, operated and maintained within	
	each sewage pumping station. The	
	exhaust of the deodouriser shall be	
	oriented away from sensitive receivers;	
	and all odourous facilities of each	
	sewage pumping station shall be	
	enclosed and negative pressure shall be	
	maintained within the facilities.	
2.35	Enclose all the pumps inside a building	To be implemented
	structure	To be impremented
2.36	(i) a 100% standby pumping capacity	To be implemented
	shall be installed and maintained	To be impremented
	(ii) a 50% spare pumping capacity shall	To be implemented
	be installed and maintained	To be implemented
	(iii) dual-feed power supply shall be	To be implemented
	installed and maintained; and	To be implemented
	(iv) an emergency facility with a 6-hour	To be implemented
	storage capacity of average dry weather	10 be implemented
	flow shall be installed and maintained.	

Annex D

Status of Statutory Environmental Requirements

Annex D Status of Statutory Environmental Requirements

Contract No.	Description	Location	Ref No.	Status
General	Environmental	TCNTE Works	EP-519/2016	Granted on 9 Aug
Concret	Permit	Area	21 013, 2 010	2016
Contract No.	Waste Discharge	Area A58, near	WT00031100-2018	Validity from 19
NL/2017/03	License under Water Pollution Control	Man Tung Road, Tung Chung		Jun 2018 to 30 Jun 2023
	Ordinance	Area WA1, near Ying Tung Road, Tung Chung	WT00031099-2018	Validity from 19 Jun 2018 to 30 Jun 2023
		Area WA2, near Cheung Tung Road, Tung Chung	WT00031101-2018	Validity from 19 Jun 2018 to 30 Jun 2023
	Billing Account for Disposal of Construction Waste	-	Application No. RT01957	Approved on 22 January 2018
	Registration as Chemical Waste Producer	Site Office for TCE	WPN-5213-950- B2528-01	Issued on 28 Feb 2018
		TCE Site Area	WPN-5213-950- B2528-02	Issued on 20 Apr 2018
		Area WA3, near To Kau Wan, Tung Chung	WPN-5213-974- B2528-03	Issued on 9 April 2019
	Construction Noise Permit	TCE Site Area near Siu Ho Wan	GW-RS1035-18	Validity from 15 Nov to 12 May 2019
		Site Office for TCE	GW-RS1034-18	Validity from 18 Nov to 12 May 2019
		Area 58 near Man Tung Road, Tung Chung	GW-RS1272-18	Validity from 8 Jan to 3 Jul 2019
		Reclamation area	GW-RS0378-19 (1)	Validity from 30 Apr to 28 Oct 2019
			GW-RS0453-19	Validity from 28 May to 23 Nov 2019
		TCE Works Area near Lantau Toll Plaza	GW-RW0068-19	Validity from 27 Feb to 14 Aug 2019

Not

(1) GW-RS0378-19 was superseded by GW-RS0453-19 since 28 May 2019.

Annex E

Air Quality

Annex E1

Calibration Certificates for Air Quality

ALS Technichem (HK) Pty Ltd

ALS Laboratory Group

ANALYTICAL CHEMISTRY & TESTING SERVICES



SUB-CONTRACTING REPORT

CONTACT : MR K.W. FAN WORK ORDER HK1864495

CLIENT : ENVIROTECH SERVICES CO.

ADDRESS : RM113, 1/F, MY LOFT, 9 HOI WING ROAD, TUEN MUN, N.T. HONG SUB-BATCH : 1

KONG DATE RECEIVED : 11-DEC-2018

DATE OF ISSUE : 28-DEC-2018

PROJECT : --- NO. OF SAMPLES : 1

CLIENT ORDER : ---

General Comments

Sample(s) were received in ambient condition.

Sample(s) analysed and reported on as received basis.

Calibration was subcontracted to and analysed by Action United Enviro Services.

Signatories

This document has been signed by those names that appear on this report and are the authorised signatories

Signatories Position

Richard Fung General Manager

This is the Final Report and supersedes any preliminary report with this batch number.

Results apply to sample(s) as submitted. All pages of this report have been checked and approved for release.

ALS Technichem (HK) Pty Ltd Part of the ALS Laboratory Group

11/F. Chung Shun Knitting Centre 1 - 3 Wing Yip Street Kwai Chung N.T. Hong Kong Tel. +852 2610 1044 Fax. +852 2610 2021 www.alsglobal.com

WORK ORDER

: HK1864495

SUB-BATCH

CLIENT PROJECT

1 : ENVIROTECH SERVICES CO.



ALS Lab	Client's Sample ID	Sample Type	Sample Date	External Lab Report No.	
HK1864495-001	S/N: 235780	Equipments	11-Dec-2018	S/N: 235780	

Equipment Verification Report (TSP)

Equipment Calibrated:

Type:

Laser Dust monitor

Manufacturer:

Sibata LD-3B

Serial No.

235780

Equipment Ref:

Nil

Job Order

HK1864495

Standard Equipment:

Standard Equipment:

Higher Volume Sampler

Location & Location ID:

AUES office (calibration room)

Equipment Ref:

HVS 018

Last Calibration Date:

21 September 2018

Equipment Verification Results:

Testing Date:

17&18 December 2018

Hour	Time	Mean Temp °C	Mean Pressure (hPa)	Concentration in mg/m³ (Standard Equipment)	Total Count (Calibrated Equipment)	Count/Minute (Total Count/min)
2hr03min	12:20 ~ 14:23	18.0	1022.2	0.038	2557	20.9
2hr14min	09:11 ~ 11:25	18.1	1022.2	0.029	2891	21.6
2hr14min	11:33 ~ 13:47	18.1	1022.2	0.047	3379	25.3

0.045

0.035

0.025

0.02

0.015

0.01

y = 0.0017x - 0.0006

 $R^2 = 0.9366$

Linear Regression of Y or X

Slope (K-factor):

0.0017

Correlation Coefficient

0.9678

Date of Issue

28 December 2018

Remarks:

- 1. Strong Correlation (R>0.8)
- 2. Factor 0.0017 should be applied for TSP monitoring

*If R<0.5, repair or re-verification is required for the equipment

Operator : Fai So Signature : Date : 28 December 2018

QC Reviewer : Ben Tam Signature : Date : 28 December 2018

TSP SAMPLER CALIBRATION CALCULATION SPREADSHEET

Location: Gold King Industrial Building, Kwai Chung Date of Calibration: 21-Sep-18
Location ID: Calibration Room Next Calibration Date: 21-Dec-18

CONDITIONS

Sea Level Pressure (hPa)
Temperature (°C)

1011.6 29.2

Corrected Pressure (mm Hg)
Temperature (K)

758.7 302

CALIBRATION ORIFICE

Make-> TISCH
Model-> 5025A
Calibration Date-> 13-Feb-18

Qstd Slope -> Qstd Intercept -> Expiry Date-> 2.02017 -0.03691 13-Feb-19

CALIBRATION

Plate	H20 (L)	H2O (R)	H20	Qstd	I	IC	LINEAR
No.	(in)	(in)	(in)	(m3/min)	(chart)	corrected	REGRESSION
18	5.4	5.4	10.8	1.632	56	55.56	Slope = 37.2548
13	4.3	4.3	8.6	1.459	48	47.62	Intercept = -5.5606
10	3.3	3.3	6.6	1.280	43	42.66	Corr. coeff. = 0.9970
8	2.1	2.1	4.2	1.025	34	33.73	
5	1.3	1.3	2.6	0.810	24	23.81	

Calculations:

Qstd = 1/m[Sqrt(H20(Pa/Pstd)(Tstd/Ta))-b]

IC = I[Sqrt(Pa/Pstd)(Tstd/Ta)]

Qstd = standard flow rate

IC = corrected chart respones

I = actual chart response

m = calibrator Qstd slope

b = calibrator Qstd intercept

Ta = actual temperature during calibration (deg K)

Pstd = actual pressure during calibration (mm Hg)

For subsequent calculation of sampler flow:

1/m((I)[Sqrt(298/Tav)(Pav/760)]-b)

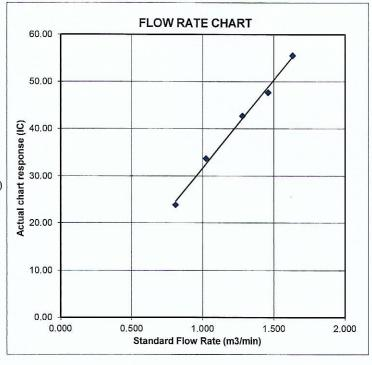
m = sampler slope

b = sampler intercept

I = chart response

Tav = daily average temperature

Pav = daily average pressure





RECALIBRATION **DUE DATE:**

February 13, 2019

ertificate of

Calibration Certification Information

Cal. Date: February 13, 2018 Rootsmeter S/N: 438320

Ta: 293

Pa: 763.3

°K

mm Hg

Operator: Jim Tisch

Calibration Model #: TE-5025A

Calibrator S/N: 1612

Run	Vol. Init (m3)	Vol. Final (m3)	ΔVol. (m3)	ΔTime (min)	ΔP (mm Hg)	ΔH (in H2O)
1	1	2	1	1.3970	3.2	2.00
2	3	4	1	1.0000	6.3	4.00
3	5	6	1	0.8900	7.9	5.00
4	7	8	1	0.8440	8.7	5.50
5	9	10	1	0.7010	12.6	8.00

		Data Tabula	tion		
Vstd	Qstd	$\sqrt{\Delta H \left(\frac{Pa}{Pstd}\right) \left(\frac{Tstd}{Ta}\right)}$		Qa	√∆H(Ta/Pa)
(m3)	(x-axis)	(y-axis)	Va	(x-axis)	(y-axis)
1.0172	0.7281	1.4293	0.9958	0.7128	0.8762
1.0130	1.0130	2.0213	0.9917	0.9917	1.2392
1.0109	1.1358	2.2599	0.9896	1.1120	1.3854
1.0098	1.1964	2.3702	0.9886	1.1713	1.4530
1.0046	1.4331	2.8586	0.9835	1.4030	1.7524
	m=	2.02017		m=	1.26500
QSTD	b=	-0.03691	QA	b=	-0.02263
	r=	0.99988		r=	0.99988

	Calculation	s	
Vstd=	ΔVoI((Pa-ΔP)/Pstd)(Tstd/Ta)	Va= /	ΔVol((Pa-ΔP)/Pa)
Qstd=	Vstd/∆Time	Qa= \	/a/ΔTime
	For subsequent flow rat	e calculation	s:
Qstd=	$1/m\left(\left(\sqrt{\Delta H\left(\frac{Pa}{Pstd}\right)\left(\frac{Tstd}{Ta}\right)}\right)-b\right)$	Qa=	$1/m\left(\left(\sqrt{\Delta H(Ta/Pa)}\right)-b\right)$

	Standard Conditions
Tstd:	298.15 °K
Pstd:	760 mm Hg
	Key
ΔH: calibrator	manometer reading (in H2O)
ΔP: rootsmet	er manometer reading (mm Hg)
Ta: actual abs	olute temperature (°K)
Pa: actual bar	ometric pressure (mm Hg)
b: intercept	
m: slope	

RECALIBRATION

US EPA recommends annual recalibration per 1998 40 Code of Federal Regulations Part 50 to 51, Appendix B to Part 50, Reference Method for the Determination of Suspended Particulate Matter in the Atmosphere, 9.2.17, page 30

Annex E2

Monitoring Schedule for Air Quality

Tung Chung New Town Extension (East)
Air Quality Monitoring Schedule (May 2019)

Sunday	Monday		Wednesday		Friday	Saturday
Outlday	INOTICAT	Tuesuay	1-May		3-May	4-May
				Z may	J INA	· Ma
5-May	6-May	7-May	8-May	9-May	10-May	11-May
	Air Quality Monitoring					Air Quality Monitoring
12-May	13-May	14-May	15-May	16-May	17-May	18-May
					Air Quality Monitoring	
19-May	20-May	21-May	22-May	23-May	24-May	25-May
				Air Quality Monitoring		
26-May	27-May	28-May	29-May	30-May	31-May	
			Air Quality Monitoring			

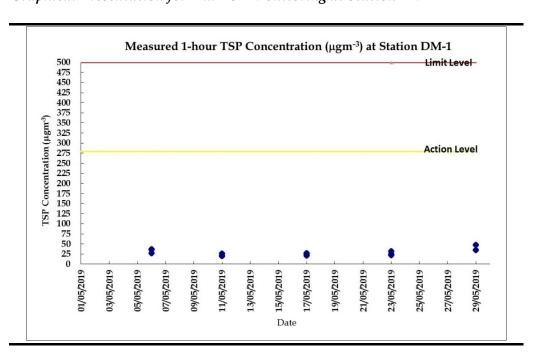
Annex E3

Monitoring Results for Air Quality

Table E3 Data for 1-hr TSP Monitoring at Station DM-1

Date	Start Time	Finish Time	Weather	1-hour TSP (μg/m³)
06-05-2019	8:29	9:29	Cloudy	26
06-05-2019	9:29	10:29	Cloudy	36
06-05-2019	10:29	11:29	Cloudy	37
11-05-2019	8:05	9:05	Sunny	27
11-05-2019	9:05	10:05	Sunny	20
11-05-2019	10:05	11:05	Sunny	20
17-05-2019	9:02	10:02	Sunny	26
17-05-2019	10:02	11:02	Sunny	25
17-05-2019	11:02	12:02	Sunny	21
23-05-2019	8:12	9:12	Cloudy	27
23-05-2019	9:12	10:12	Cloudy	25
23-05-2019	10:12	11:12	Cloudy	32
29-05-2019	8:01	9:01	Cloudy	22
29-05-2019	9:01	10:01	Cloudy	48
29-05-2019	10:01	11:01	Cloudy	35

Figure E3 Graphical Presentation for 1-hr TSP Monitoring at Station DM-1



Annex E4

Event and Action Plan for Air Quality

Annex E4 Event and Action Plan for Air Quality

Event		Action	1	
Event	ET	IEC	ER	Contractor
Action level exceedance for one sample	 Identify source, investigate the causes of exceedance and propose remedial measures; Inform IEC and ER; Repeat measurement to confirm finding; Increase monitoring frequency to daily. 	 Check monitoring data submitted by ET; Check Contractor's working method. 	1. Notify Contractor.	 Rectify any unacceptable practice; Amend working methods if appropriate.
Action level exceedance for two or more consecutive samples	 Identify source; Inform IEC and ER; Advise the ER on the effectiveness of the proposed remedial measures; Repeat measurements to confirm findings; Increase monitoring frequency to daily; Discuss with IEC and Contractor on remedial actions required; If exceedance continues, arrange meeting with IEC and ER; If exceedance stops, cease additional monitoring. 	 Check monitoring data submitted by ET; Check Contractor's working method; Discuss with ET and Contractor on possible remedial measures; Advise the ET on the effectiveness of the proposed remedial measures; Supervise Implementation of remedial measures. 	failure in writing; 2. Notify Contractor; 3. Ensure remedial measures properly implemented.	 Submit proposals for remedial to ER within 3 working days of notification; Implement the agreed proposals; Amend proposal if appropriate.

Frank	Action						
Event	ET	IEC	ER	Contractor			
Limit level exceedance for one sample	 Identify source, investigate the causes of exceedance and propose remedial measures; Inform ER, Contractor and EPD; Repeat measurement to confirm finding; Increase monitoring frequency to daily; Assess effectiveness of Contractor's remedial actions and keep IEC, EPD and ER informed of the results. 	 Check monitoring data submitted by ET; Check Contractor's working method; Discuss with ET and Contractor on possible remedial measures; Advise the ER on the effectiveness of the proposed remedial measures; Supervise implementation of remedial measures. 	failure in writing;2. Notify Contractor;3. Ensure remedial measures properly implemented.	 Take immediate action to avoid further exceedance; Submit proposals for remedial actions to IEC within 3 working days of notification; Implement the agreed proposals; Amend proposal if appropriate. 			
Limit level exceedance for two or more consecutive samples	 Notify IEC, ER, Contractor and EPD; Identify source; Repeat measurement to confirm findings; Increase monitoring frequency to daily; Carry out analysis of Contractor's working procedures to determine possible mitigation to be implemented; Arrange meeting with IEC and ER to discuss the remedial actions to be taken; Assess effectiveness of Contractor's remedial actions and keep IEC, EPD and ER informed of the results; If exceedance stops, cease additional monitoring. 	 Discuss amongst ER, ET, and Contractor on the potential remedial actions; Review Contractor's remedial actions whenever necessary to assure their effectiveness and advise the ER accordingly; Supervise the implementation of remedial measures. 	 Confirm receipt of notification of failure in writing; Notify Contractor; In consultation with the IEC, agree with the Contractor on the remedial measures to be implemented; Ensure remedial measures properly implemented; If exceedance continues, consider what portion of the work is responsible and instruct the Contractor to stop that portion of work until the exceedance is abated. 	 Take immediate action to avoid further exceedance; Submit proposals for remedial actions to IEC within 3 working days of notification; Implement the agreed proposals; Resubmit proposals if problem still not under control; Stop the relevant portion of works as determined by the ER until the exceedance is abated. 			

Annex F

Noise

Annex F1

Calibration Certificates for Noise



Sun Creation Engineering Limited Calibration & Testing Laboratory

Certificate of Calibration 校正證書

Certificate No.:

C183084

證書編號

ITEM TESTED / 送檢項目 (Job No. / 序引編號: IC18-1101)

Date of Receipt / 收件日期: 30 May 2018

Description / 儀器名稱

Precision Acoustic Calibrator

Manufacturer / 製造商

LARSON DAVIS

Model No. / 型號

CAL200

Serial No./編號

11333

Supplied By / 委託者

Envirotech Services Co.

Room 113, 1/F, My Loft, 9 Hoi Wing Road, Tuen Mun,

New Territories, Hong Kong

TEST CONDITIONS/測試條件

Temperature / 溫度

Relative Humidity / 相對濕度 :

 $(50 \pm 25)\%$

Line Voltage / 電壓 :

TEST SPECIFICATIONS / 測試規範

Calibration check

DATE OF TEST / 測試日期

9 June 2018

TEST RESULTS / 測試結果

The results apply to the particular unit-under-test only.

The results do not exceed manufacturer's specification.

The results are detailed in the subsequent page(s).

The test equipment used for calibration are traceable to National Standards via:

- The Government of The Hong Kong Special Administrative Region Standard & Calibration Laboratory
- Agilent Technologies / Keysight Technologies
- Rohde & Schwarz Laboratory, Germany
- Fluke Everett Service Center, USA

Tested By 測試

Certified By 核證

H C Chan

Date of Issue

Website/網址: www.suncreation.com

14 June 2018

The test equipment used for calibration are traceable to the Nation Standards as specified in this certificate. This certificate shall not be reproduced except in full, without the prior written approval of this laboratory.

本證書所載校正用之測試器材均可溯源至國際標準。局部複印本證書需先獲本實驗所書面批准。



Sun Creation Engineering Limited Calibration & Testing Laboratory

Certificate of Calibration 校正證書

Certificate No.:

C183084

證書編號

1. The unit-under-test (UUT) was allowed to stabilize in the laboratory for over 12 hours before the commencement of the test.

Measuring Amplifier

2. The results presented are the mean of 3 measurements at each calibration point.

3. Test equipment:

Equipment ID CL130 CL281 TST150A <u>Description</u>
Universal Counter
Multifunction Acoustic Calibrator

Certificate No. C173864 PA160023 C181288

Test procedure : MA100N.

5. Results:

5.1 Sound Level Accuracy

UUT Nominal Value	Measured Value (dB)	Mfr's Spec. (dB)	Uncertainty of Measured Value (dB)
94 dB, 1 kHz	93.8	± 0.2	± 0.2
114 dB, 1 kHz	113.8		

5.2 Frequency Accuracy

UUT Nominal Value (kHz)	Measured Value (kHz)	Mfr's Spec.	Uncertainty of Measured Value (Hz)
1	1.000	1 kHz ± 1 %	+1

Remark: The uncertainties are for a confidence probability of not less than 95 %.

Note:

Tel/電話: (852) 2927 2606

Only the original copy or the laboratory's certified true copy is valid.

The values given in this Certificate only relate to the values measured at the time of the test and any uncertainties quoted will not include allowance for the equipment long term drift, variations with environment changes, vibration and shock during transportation, overloading, mis-handling, or the capability of any other laboratory to repeat the measurement. Sun Creation Engineering Limited shall not be liable for any loss or damage resulting from the use of the equipment.

The test equipment used for calibration are traceable to the Nation Standards as specified in this certificate. This certificate shall not be reproduced except in full, without the prior written approval of this laboratory.

Website/網址: www.suncreation.com

E-mail/電郵: callab@suncreation.com

本證書所載校正用之測試器材均可溯源至國際標準。局部複印本證書需先獲本實驗所書面批准。

Fax/傳真: (852) 2744 8986



Sun Creation Engineering Limited

Calibration & Testing Laboratory

Certificate of Calibration 校正證書

證書編號

C183089

ITEM TESTED / 送檢項目 (Job No. / 序引編號: IC18-1132)

Date of Receipt / 收件日期: 31 May 2018

Certificate No.:

Description / 儀器名稱

Sound Level Meter

Manufacturer / 製造商

Rion

Model No. / 型號

NL-52

Serial No. / 編號

00331805

Supplied By / 委託者

Envirotech Services Co.

Room 113, 1/F, My Loft, 9 Hoi Wing Road, Tuen Mun,

New Territories, Hong Kong

TEST CONDITIONS/測試條件

Temperature / 溫度 :

 $(23 \pm 2)^{\circ}$ C

Relative Humidity / 相對濕度 :

 $(50 \pm 25)\%$

Line Voltage / 電壓 :

TEST SPECIFICATIONS / 測試規範

Calibration check

DATE OF TEST / 測試日期

10 June 2018

TEST RESULTS / 測試結果

The results apply to the particular unit-under-test only.

The results do not exceed manufacturer's specification.

The results are detailed in the subsequent page(s).

The test equipment used for calibration are traceable to National Standards via:

- The Government of The Hong Kong Special Administrative Region Standard & Calibration Laboratory
- Agilent Technologies / Keysight Technologies
- Rohde & Schwarz Laboratory, Germany
- Fluke Everett Service Center, USA

Tested By 測試

Certified By

H C Chan

Date of Issue 簽發日期

Website/網址: www.suncreation.com

14 June 2018

核證 Engineer

The test equipment used for calibration are traceable to the Nation Standards as specified in this certificate. This certificate shall not be reproduced except in full, without the prior written approval of this laboratory.

本證書所載校正用之測試器材均可溯源至國際標準。局部複印本證書需先獲本實驗所書面批准。



Sun Creation Engineering Limited Calibration & Testing Laboratory

Certificate of Calibration 校正證書

Certificate No.:

C183089

證書編號

1. The unit-under-test (UUT) was allowed to stabilize in the laboratory for over 12 hours, and switched on to warm up for over 10 minutes before the commencement of the test.

2. Self-calibration was performed before the test.

3. The results presented are the mean of 3 measurements at each calibration point.

4. Test equipment:

Equipment ID

Description

Certificate No.

CL280 CL281 40 MHz Arbitrary Waveform Generator

C180024

Multifunction Acoustic Calibrator

PA160023

5. Test procedure: MA101N.

6. Results:

6.1 Sound Pressure Level

6.1.1 Reference Sound Pressure Level

	UUT Setting			Applied Value		UUT	IEC 61672
Range (dB)	Function	Frequency Weighting	Time Weighting	Level (dB)	Freq. (kHz)	Reading (dB)	Class 1 Spec. (dB)
30 - 130	L _A	A	Fast	94.00	1	94.2	± 1.1

6.1.2 Linearity

UUT Setting				Applie	UUT	
Range (dB)	Function	Frequency Weighting	Time Weighting	Level (dB)	Freq. (kHz)	Reading (dB)
30 - 130	L_{A}	A	Fast	94.00	1	94.2 (Ref.)
				104.00		104.2
				114.00		114.2

IEC 61672 Class 1 Spec. : ± 0.6 dB per 10 dB step and ± 1.1 dB for overall different.

6.2 Time Weighting

	UUT Setting			Applied Value		UUT	IEC 61672
Range (dB)	Function	Frequency Weighting	Time Weighting	Level Freq. (dB) (kHz)		Reading (dB)	Class 1 Spec. (dB)
30 - 130	L_{A}	A	Fast	94.00	1	94.2	Ref.
			Slow			94.2	± 0.3

The test equipment used for calibration are traceable to the Nation Standards as specified in this certificate. This certificate shall not be reproduced except in full, without the prior written approval of this laboratory.

本證書所載校正用之測試器材均可溯源至國際標準。局部複印本證書需先獲本實驗所書面批准。



Sun Creation Engineering Limited Calibration & Testing Laboratory

Certificate of Calibration

校正證書

Certificate No.: C183089

證書編號

6.3 Frequency Weighting

6.3.1 A-Weighting

		Setting		Appl	Applied Value		IEC 61672
Range (dB)	Function	Frequency Weighting	Time Weighting	Level (dB)	Freq.	Reading (dB)	Class 1 Spec.
30 - 130	L_A	A	Fast	94.00	63 Hz	67.9	-26.2 ± 1.5
	3.47		MEDIVE		125 Hz	78.0	-16.1 ± 1.5
					250 Hz	85.5	-8.6 ± 1.4
					500 Hz	91.0	-3.2 ± 1.4
					1 kHz	94.2	Ref.
					2 kHz	95.4	$+1.2 \pm 1.6$
					4 kHz	95.2	$+1.0 \pm 1.6$
					8 kHz	93.2	-1.1 (+2.1; -3.
					12.5 kHz	89.8	-4.3 (+3.0 : -6.0

6.3.2 C-Weighting

	UUT	Setting		Applied Value		UUT	IEC 61672
Range (dB)	Function	Frequency Weighting	Time Weighting	Level (dB)	Freq.	Reading (dB)	Class 1 Spec.
30 - 130	L_{C}	C	Fast	94.00	63 Hz	93.3	-0.8 ± 1.5
					125 Hz	94.0	-0.2 ± 1.5
					250 Hz	94.2	0.0 ± 1.4
					500 Hz	94.2	0.0 ± 1.4
					1 kHz	94.2	Ref.
					2 kHz	94.1	-0.2 ± 1.6
					4 kHz	93.4	-0.8 ± 1.6
					8 kHz	91.3	-3.0 (+2.1; -3.1)
					12.5 kHz	87.9	-6.2 (+3.0; -6.0)

Remarks: - UUT Microphone Model No.: UC-59 & S/N: 04870

- Mfr's Spec. : IEC 61672 Class 1

- Uncertainties of Applied Value: 94 dB : 63 Hz - 125 Hz $: \pm 0.35 \text{ dB}$

250 Hz - 500 Hz : ± 0.30 dB : ± 0.20 dB 1 kHz 2 kHz - 4 kHz $: \pm 0.35 \text{ dB}$ 8 kHz $: \pm 0.70 \text{ dB}$

12.5 kHz 104 dB : 1 kHz 114 dB : 1 kHz

: ± 0.10 dB (Ref. 94 dB) : ± 0.10 dB (Ref. 94 dB)

- The uncertainties are for a confidence probability of not less than 95 %.

Only the original copy or the laboratory's certified true copy is valid.

The values given in this Certificate only relate to the values measured at the time of the test and any uncertainties quoted will not include allowance for the equipment long term drift, variations with environment changes, vibration and shock during transportation, overloading, mis-handling, or the capability of any other laboratory to repeat the measurement. Sun Creation Engineering Limited shall not be liable for any loss or damage resulting from the use of the equipment. damage resulting from the use of the equipment.

The test equipment used for calibration are traceable to the Nation Standards as specified in this certificate. This certificate shall not be reproduced except in full, without the prior written approval of this laboratory.

本證書所載校正用之測試器材均可溯源至國際標準。局部複印本證書需先獲本實驗所書面批准。

Page 3 of 3

Annex F2

Monitoring Schedule for Noise

Tung Chung New Town Extension (East) Noise Monitoring Schedule (May 2019)

Sunday	Monday		Wednesday		Friday	Saturday
Current	III O I I I I I I I I I I I I I I I I I	- a occary	1-May	2-May	3-May	4-May
5-May	6-May	7-May	8-May	9-May	10-May	11-May
	Noise Monitoring					Noise Monitoring
12-May	13-May	14-May	15-May	16-May	17-May	18-May
					Noise Monitoring	
19-May	20-May	21-May	22-May	23-May	24-May	25-May
				Noise Monitoring		
26-May	27-May	28-May	29-May	30-May	31-May	
			Noise Monitoring			

Annex F3

Monitoring Results for Noise

Table F3.1 Data for Noise Monitoring at Station NMS-CA-1A during Normal Working Hours (0700-1900 hours)

Date & Time	L _{eq (5min)}	L ₁₀	L ₉₀	L _{eq (30min)}
06-05-2019 9:13	65.5	68.3	59.2	
06-05-2019 9:18	67.2	71.1	58.4	
06-05-2019 9:23	65.3	68.9	58.9	67.0
06-05-2019 9:28	69.4	72.4	57.3	67.3
06-05-2019 9:33	69.1	71.3	58.4	
06-05-2019 9:38	65.3	68.7	57.0	
11-05-2019 9:24	65.4	68.7	57.1	
11-05-2019 9:29	69.2	70.4	57.7	
11-05-2019 9:34	65.5	69.2	57.2	68.1
11-05-2019 9:39	65.9	68.7	56.8	00.1
11-05-2019 9:44	70.9	73.1	58.4	
11-05-2019 9:49	68.8	71.0	58.3	
17-05-2019 10:58	61.7	65.1	56.5	
17-05-2019 11:03	68.7	73.0	58.3	
17-05-2019 11:08	63.7	65.2	56.5	65.3
17-05-2019 11:13	66.5	70.1	58.7	65.5
17-05-2019 11:18	63.9	67.2	58.1	
17-05-2019 11:23	63.7	66.2	58.5	
23-05-2019 9:25	68.4	70.4	60.6	
23-05-2019 9:30	66.3	69.2	61.0	
23-05-2019 9:35	65.4	69.3	60.1	67.4
23-05-2019 9:40	66.6	68.6	61.0	07.4
23-05-2019 9:45	66.6	70.0	59.9	
23-05-2019 9:50	69.8	74.1	59.3	
29-05-2019 9:33	64.6	68.2	57.5	
29-05-2019 9:38	66.6	70.3	58.8	
29-05-2019 9:43	64.8	68.2	57.5	65.2
29-05-2019 9:48	66.7	70.2	57.6	05.2
29-05-2019 9:53	60.2	63.2	55.6	
29-05-2019 9:58	65.8	69.1	58.6	

Figure F3.1 Graphical Presentation for Noise Monitoring at Station NMS-CA-1A

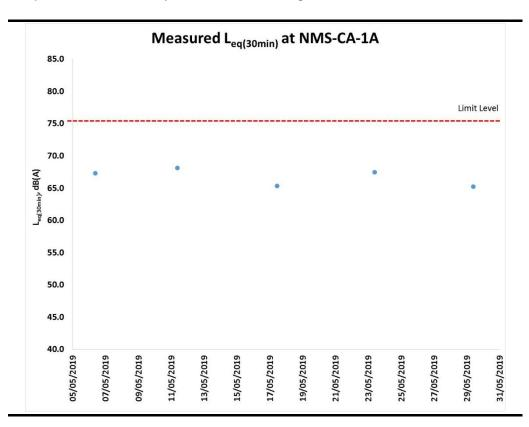
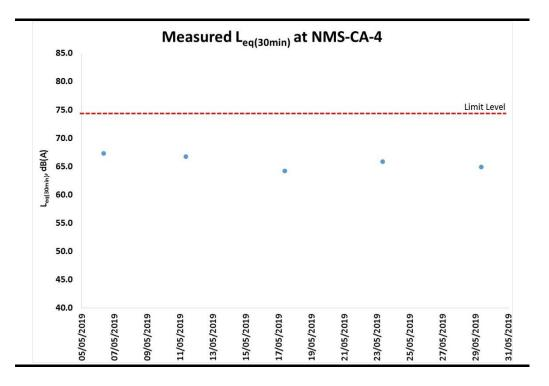


Table F3.2 Data for Noise Monitoring at Station NMS-CA-4 during Normal Working Hours (0700-1900 hours)

Date & Time	L _{eq (5min)}	L ₁₀	L ₉₀	L _{eq (30min)}
06-05-2019 8:33	66.7	68.2	65.0	
06-05-2019 8:38	68.4	70.3	66.0	
06-05-2019 8:43	67.1	68.8	64.3	67.0
06-05-2019 8:48	66.1	68.0	63.7	67.3
06-05-2019 8:53	67.4	69.3	63.5	
06-05-2019 8:58	67.8	71.1	62.4	
11-05-2019 8:47	65.8	69.5	60.6	
11-05-2019 8:52	65.7	68.9	60.3	
11-05-2019 8:57	67.3	69.7	61.1	00.7
11-05-2019 9:02	69.0	73.0	61.2	66.7
11-05-2019 9:07	65.0	67.6	61.5	
11-05-2019 9:12	66.3	69.4	60.9	
17-05-2019 9:33	64.9	67.5	60.6	
17-05-2019 9:38	62.0	63.1	60.1	
17-05-2019 9:43	64.6	67.4	59.7	64.2
17-05-2019 9:48	63.7	65.5	61.0	04.2
17-05-2019 9:53	64.3	67.3	60.3	
17-05-2019 9:58	65.2	68.1	59.9	
23-05-2019 8:46	66.1	69.2	61.6	
23-05-2019 8:51	64.8	67.3	61.2	
23-05-2019 8:56	65.8	68.9	61.9	65.8
23-05-2019 9:01	67.7	71.0	63.4	03.0
23-05-2019 9:06	64.2	66.0	62.1	
23-05-2019 9:11	65.6	67.7	63.0	
29-05-2019 8:46	65.9	68.9	61.0	_
29-05-2019 8:51	65.0	67.8	59.2	
29-05-2019 8:56	65.3	68.8	58.9	64.9
29-05-2019 9:01	63.9	66.8	59.1	04.3
29-05-2019 9:06	64.6	67.7	61.1	
29-05-2019 9:11	64.5	66.3	61.5	

Figure F3.2 Graphical Presentation for Noise Monitoring at Station NMS-CA-4



Annex F4

Event and Action Plan for Noise

Annex F4 Event and Action Plan for Construction Noise

Event		Actio	n	
Event	ET	IEC	ER	Contractor
Action Level Exceedance	Notify IEC, ER and Contractor; Carry out investigation;	1. Review the analysed results submitted by the ET;	Confirm receipt of notification of failure in writing;	1. Submit noise mitigation proposals to IEC and ER;
	3. Report the results of investigation to the IEC, ER and Contractor;4. Discuss with the Contractor and formulate remedial measures;5. Increase monitoring frequency to check mitigation effectiveness.	2. Review the proposed remedial measures by the Contractor and advise the ER accordingly;3. Supervise the implementation of remedial measures.	 Notify Contractor; Require Contractor to propose remedial measures for the analysed noise problem; Ensure remedial measures are properly implemented 	2. Implement noise mitigation proposals.
Limit Level Exceedance	 Identify source; Inform IEC, ER, EPD and Contractor; Repeat measurements to confirm findings; Increase monitoring frequency; Carry out analysis of Contractor's working procedures to determine possible mitigation to be implemented; Inform IEC, ER and EPD the causes and actions taken for the exceedances; Assess effectiveness of Contractor's remedial actions and keep IEC, EPD and ER informed of the results; If exceedance stops, cease additional monitoring. 	 Discuss amongst ER, ET, and Contractor on the potential remedial actions; Review Contractors remedial actions whenever necessary to assure their effectiveness and advise the ER accordingly; Supervise the implementation of remedial measures. 	 Confirm receipt of notification of failure in writing; Notify Contractor; Require Contractor to propose remedial measures for the analysed noise problem; Ensure remedial measures properly implemented; If exceedance continues, consider what portion of the work is responsible and instruct the Contractor to stop that portion of work until the exceedance is abated. 	 Take immediate action to avoid further exceedance; Submit proposals for remedial actions to IEC within 3 working days of notification; Implement the agreed proposals; Resubmit proposals if problem still not under control; Stop the relevant portion of works as determined by the ER until the exceedance is abated.

ENVIRONMENTAL RESOURCES MANAGEMENT

CIVIL ENGINEERING AND DEVELOPMENT DEPARTMENT

Annex G

Water Quality

Annex G1

Calibration Certificates for Water Quality



QUALITY PRO TEST-CONSULT LIMITED

Unit 10, 14/F, Wah Wai Centre, 38-40 Au Pui Wan St., Fotan, Hong Kong Email: info@qualityprotest.com; Website: www.qualityprotest.com Tel: (852) 3956 8717; Fax: (852) 3956 3928

REPORT OF EQUIPMENT PERFORMANCE CHECK/ CALIBRATION

Report No.

AI030103

Date of Issue

01 April, 2019

Page No.

1 of 2

PART A - CUSTOMER INFORMATION

Enovative Environmental Service Ltd. Flat 2207, Yu Fun House, Yu Chui Court, Shatin New Territories, Hong Kong

Attn: Mr. Thomas WONG

PART B - DESCRIPTION

Name of Equipment

: YSI ProDSS (Multi-Parameters)

Manufacturer

YSI (a xylem brand)

Serial Number

17E100747

Date of Received

Mar 27, 2019

Date of Calibration

Mar 27, 2019

Date of Next Calibration^(a)

Jun 27, 2019

PART C - REFERENCE METHODS/ DOCUMENTS FOR THE CALIBRATION

Parameter

Reference Method

pH at 25°C

APHA 21e 4500-H⁺ B APHA 21e 4500-O G

Dissolved Oxygen Conductivity at 25°C

APHA 21e 2510 B

Salinity

APHA 21e 2520 B

Turbidity

APHA 21e 2130 B

Temperature

Section 6 of international Accreditation New Zealand Technical

Guide no. 3 Second edition March 2008: Working Thermometer Calibration Procedure.

PART D - CALIBRATION RESULTS(b,c)

(1) pH at 25°C

Target (pH unit)	Displayed Reading(d) (pH Unit)	Tolerance(e)(pH Unit)	Results
4.00	3.97	-0.03	Satisfactory
7.42	7.41	-0.01	Satisfactory
10.01	10.01	0.00	Satisfactory

Tolerance of pH should be less than ± 0.20 (pH unit)

(2) Temperature

Reading of Ref. thermometer (°C)	Displayed Reading (°C)	Tolerance (°C)	Results
19.5	19.7	0.2	Satisfactory
41.0	41.9	0.9	Satisfactory
65.0	66.3	1.3	Satisfactory

Tolerance limit of temperature should be less than ±2.0 (°C)

~ CONTINUED ON NEXT PAGE ~

Remark(s): -

The "Date of Next Calibration" is recommended according to best practice principals as practiced by QPT or quoted form relevant international standards.

(b) The results relate only to the calibrated equipment as received

(c) The performance of the equipment stated in this report is checked with independent reference material and results compared against a calibrated secondary source.

(d) "Displayed Reading" denotes the figure shown on item under calibration/checking regardless of equipment precision or significant figures.

(e) The "Tolerance Limit" mentioned is referenced to YSI product specifications.

APPROVED SIGNATORY:

LAM Ho-yee, Emma Assistant Laboratory Manager



QUALITY PRO TEST-CONSULT LIMITED

Unit 10, 14/F, Wah Wai Centre, 38-40 Au Pui Wan St., Fotan, Hong Kong Email: info@qualityprotest.com; Website: www.qualityprotest.com Tel: (852) 3956 8717; Fax: (852) 3956 3928

REPORT OF EQUIPMENT PERFORMANCE CHECK/ CALIBRATION

Report No.

AI030103

Date of Issue

01 April, 2019

Page No.

2 of 2

PART D - CALIBRATION RESULTS (Cont'd)

(3) Dissolved Oxygen

Expected Reading (mg/L)	Displayed Reading (mg/L)	Tolerance (mg/L)	Results
1.76	1.68	-0.08	Satisfactory
4.51	4.32	-0.19	Satisfactory
6.26	6.31	0.05	Satisfactory
8.39	8.44	0.05	Satisfactory

Tolerance limit of dissolved oxygen should be less than ±0.20 (mg/L)

(4) Conductivity at 25°C

Conc. of KCl (M)	Expected Reading (µS/cm)	Displayed Reading (μS/cm)	Tolerance (%)	Results
0.001	146.9	140.0	-4.7	Satisfactory
0.01	1412	1404	-0.6	Satisfactory
0.1	12890	12825	-0.5	Satisfactory
0.5	58670	58940	0.5	Satisfactory
1.0	111900	111734	-0.1	Satisfactory

Tolerance limit of conductivity should be less than ± 10.0 (%)

(5) Salinity

Expected Reading (g/L)	Displayed Reading (g/L)	Tolerance (%)	Results
10	10.99	9.9	Satisfactory
20	20.82	4.1	Satisfactory
30	30.18	0.6	Satisfactory

Tolerance limit of salinity should be less than ±10.0 (%)

(6) Turbidity

Expected Reading (NTU)	Displayed Reading ^(f) (NTU)	Tolerance ^(g) (%)	Results
0	0.00		(1 <u>1000</u>)
10	10.00	0.0	Satisfactory
20	20.00	0.0	Satisfactory
100	101.77	1.8	Satisfactory
800	810.42	1.3	Satisfactory

Tolerance limit of turbidity should be less than ± 10.0 (%)

~ END OF REPORT ~

Remark(s): -

[&]quot;Displayed Reading" presents the figures shown on item under calibration/checking regardless of equipment precision or significant figures.

⁽w) The "Tolerance Limit" mentioned is the acceptance criteria applicable for similar equipment used by Quality Pro Test-Consult Ltd. or quoted form relevant international standards.



OUALITY PRO TEST-CONSULT LIMITED

Unit 10, 14/F, Wah Wai Centre, 38-40 Au Pui Wan St., Fotan, Hong Kong Email: info@qualityprotest.com; Website: www.qualityprotest.com

Tel: (852) 3956 8717; Fax: (852) 3956 3928

REPORT OF EQUIPMENT PERFORMANCE CHECK/ CALIBRATION

Report No.

AI040001

Date of Issue

01 April, 2019

Page No.

1 of 2

PART A - CUSTOMER INFORMATION

Enovative Environmental Service Ltd.

Flat 2207, Yu Fun House,

Yu Chui Court, Shatin

New Territories, Hong Kong

Attn: Mr. Thomas WONG

PART B - DESCRIPTION

Name of Equipment

YSI ProDSS (Multi-Parameters)

Manufacturer

YSI (a xylem brand)

Serial Number

00019CB2

Date of Received

Mar 27, 2019

Date of Calibration

Mar 27, 2019

Date of Next Calibration^(a)

Jun 27, 2019

PART C – REFERENCE METHODS/ DOCUMENTS FOR THE CALIBRATION

Parameter

Reference Method

pH at 25°C

APHA 21e 4500-H⁺ B

Dissolved Oxygen

APHA 21e 4500-O G APHA 21e 2510 B

Conductivity at 25°C Salinity

APHA 21e 2520 B

Turbidity

APHA 21e 2130 B

Temperature

Section 6 of international Accreditation New Zealand Technical

Guide no. 3 Second edition March 2008: Working Thermometer Calibration Procedure.

PART D - CALIBRATION RESULTS(b,c)

(1) pH at 25°C

Target (pH unit)	Displayed Reading(d) (pH Unit)	Tolerance(e)(pH Unit)	Results
4.00	4.06	0.06	Satisfactory
7.42	7.48	0.06	Satisfactory
10.01	10.05	0.04	Satisfactory

Tolerance of pH should be less than ±0.20 (pH unit)

(2) Temperature

Reading of Ref. thermometer (°C)	Displayed Reading (°C)	Tolerance (°C)	Results
19.5	18.9	-0.6	Satisfactory
41.0	41.3	0.3	Satisfactory
65.0	64.5	-0.5	Satisfactory

Tolerance limit of temperature should be less than ±2.0 (°C)

~ CONTINUED ON NEXT PAGE ~

Remark(s): -

The "Date of Next Calibration" is recommended according to best practice principals as practiced by QPT or quoted form relevant international standards.

(b) The results relate only to the calibrated equipment as received

(c) The performance of the equipment stated in this report is checked with independent reference material and results compared against a calibrated secondary source.

(d) "Displayed Reading" denotes the figure shown on item under calibration/checking regardless of equipment precision or significant figures.

(e) The "Tolerance Limit" mentioned is referenced to YSI product specifications.

APPROVED SIGNATORY:

LAM Ho-yee, Emma Assistant Laboratory Manager



QUALITY PRO TEST-CONSULT LIMITED

Unit 10, 14/F, Wah Wai Centre, 38-40 Au Pui Wan St., Fotan, Hong Kong Email: info@qualityprotest.com; Website: www.qualityprotest.com Tel: (852) 3956 8717; Fax: (852) 3956 3928

REPORT OF EQUIPMENT PERFORMANCE CHECK/ CALIBRATION

Report No.

AI040001

Date of Issue

01 April, 2019

Page No.

2 of 2

PART D - CALIBRATION RESULTS (Cont'd)

(3) Dissolved Oxygen

Expected Reading (mg/L)	Displayed Reading (mg/L)	Tolerance (mg/L)	Results
1.76	1.72	-0.04	Satisfactory
4.51	4.48	-0.03	Satisfactory
6.26	6.31	0.05	Satisfactory
8.39	8.50	0.11	Satisfactory

Tolerance limit of dissolved oxygen should be less than ±0.20 (mg/L)

(4) Conductivity at 25°C

Conc. of KCl (M)	Expected Reading (µS/cm)	Displayed Reading (μS/cm)	Tolerance (%)	Results
0.001	146.9	147.1	0.1	Satisfactory
0.01	1412	1477	4.6	Satisfactory
0.1	12890	12934	0.3	Satisfactory
0.5	58670	58414	-0.4	Satisfactory
1.0	111900	111746	-0.1	Satisfactory

Tolerance limit of conductivity should be less than ± 10.0 (%)

(5) Salinity

Expected Reading (g/L)	Displayed Reading (g/L)	Tolerance (%)	Results		
10	9.82	-1.8	Satisfactory		
20	19.91	-0.4	Satisfactory		
30	30.18	0.6	Satisfactory		

Tolerance limit of salinity should be less than ±10.0 (%)

(6) Turbidity

Expected Reading (NTU)	Displayed Reading ^(f) (NTU)	Tolerance ^(g) (%)	Results
0	0.00		
10	10.00	0.0	Satisfactory
20	20.18	0.9	Satisfactory
100	98.94	-1.1	Satisfactory
800	811.20	1.4	Satisfactory

Tolerance limit of turbidity should be less than ± 10.0 (%)

~ END OF REPORT ~

Remark(s): -

^{(9) &}quot;Displayed Reading" presents the figures shown on item under calibration/ checking regardless of equipment precision or significant figures.

⁽t) The "Tolerance Limit" mentioned is the acceptance criteria applicable for similar equipment used by Quality Pro Test-Consult Ltd. or quoted form relevant international standards.

Annex G2

Monitoring Schedule for Water Quality

Tung Chung New Town Extension (East) Impact Marine Water Quality Monitoring (WQM) Schedule (May 2019)

Sundav	Monday	Tuesdav	Wednesday	Thursday	Friday	Saturday
Juliuuy	MOTICAL Y	- uoouu y	1-May			
			ebb tide 9:48 - 13:18 flood tide 15:19 - 18:49		ebb tide 10:41 - 14:11 flood tide 16:45 - 20:15	
5-May	6-May	7-May	8-May	9-May	10-May	11-May
	ebb tide 12:10 - 15:40 flood tide 5:34 - 9:04		ebb tide 13:27 - 16:57 flood tide 6:34 - 10:04		ebb tide 15:04 - 18:34 flood tide 7:47 - 11:17	
12-May	13-May	14-May	15-May	16-May	17-May	18-May
	ebb tide 7:10 - 10:40 flood tide 12:05 - 15:35		ebb tide 8:58 - 12:28 flood tide 14:41 - 18:11		ebb tide 10:17 - 13:47 flood tide 16:40 - 20:10	
19-May	20-May	21-May	22-May	23-May	24-May	25-May
	ebb tide 12:13 - 15:43 flood tide 5:29 - 8:59		ebb tide 13:32 - 17:02 flood tide 6:33 - 10:03		ebb tide 14:55 - 18:25 flood tide 7:40 - 11:10	
26-May	27-May	28-May	29-May	30-May	31-May	
	ebb tide 6:54 - 10:12 flood tide 11:05 - 14:35		ebb tide 8:34 - 12:04 flood tide 13:49 - 17:19		ebb tide 9:39 - 13:09 flood tide 15:42 - 19:12	

Remark:

Pickup time and place of 1st tide: 15 min before tidal window at Sham Tseng pier Pickup time and place of 2nd tide: 15 min before tidal window at Tung Chung pier

Annex G3

Monitoring Results for Water Quality

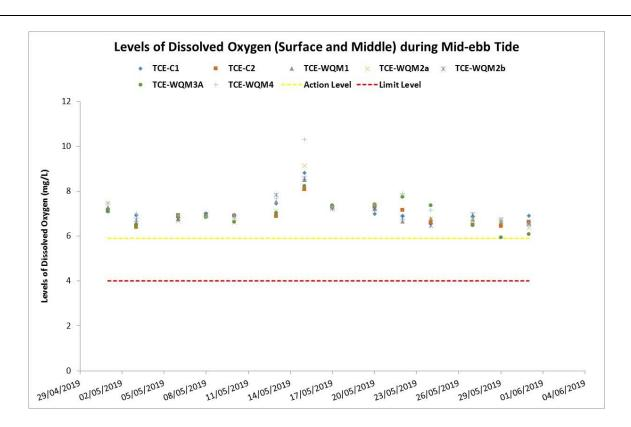


Figure 1: Levels of Dissolved Oxygen (Surface and Middle) (mg/L) recorded at Mid-ebb Tide during the Water Quality Monitoring between 1 and 31 May 2019

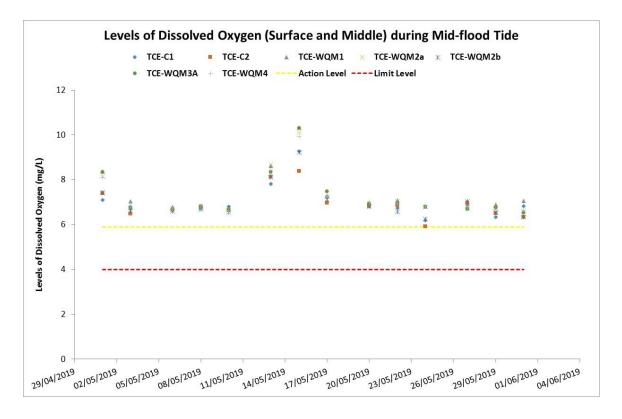


Figure 2: Levels of Dissolved Oxygen (Surface and Middle) (mg/L) recorded at Mid-flood Tide during the Water Quality Monitoring between 1 and 31 May 2019

Source: P:\Projects\0445700 CEDD ET for Tung Chung.JT\02_Deliverable\10 Monthly EM&A Report\

Date: May 2019

Environmental Resources Management

ERM

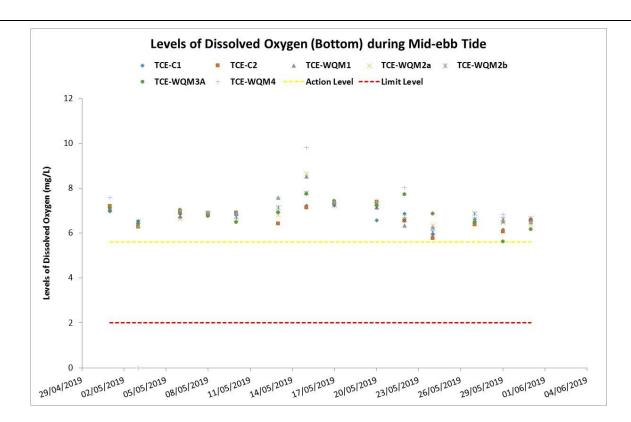


Figure 3: Levels of Dissolved Oxygen (Bottom) (mg/L) recorded at Mid-ebb Tide during the Water Quality Monitoring between 1 and 31 May 2019

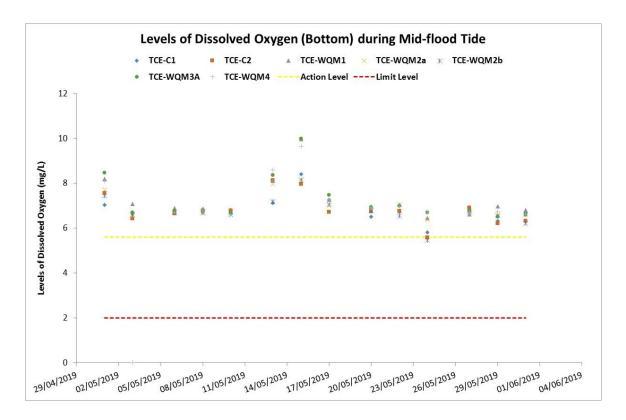


Figure 4: Levels of Dissolved Oxygen (Bottom) (mg/L) recorded at Mid-flood Tide during the Water Quality Monitoring between 1 and 31 May 2019

Source: P:\Projects\0445700 CEDD ET for Tung Chung.JT\02_Deliverable\10 Monthly

EM&A Report\

Date: May 2019 **Environmental** Resources Management



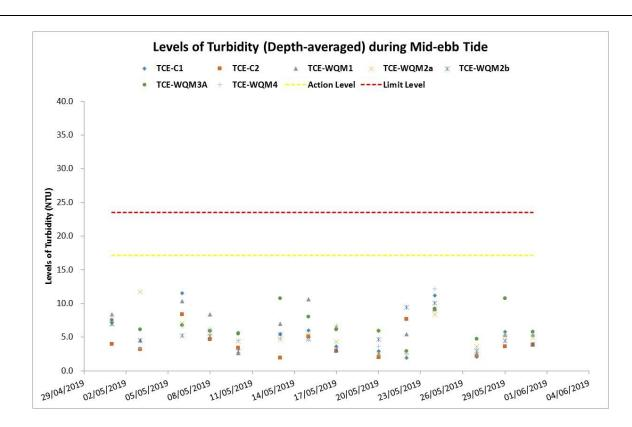


Figure 5: Levels of Turbidity (Depth-averaged) (NTU) recorded at Mid-ebb Tide during the Water Quality Monitoring between 1 and 31 May 2019

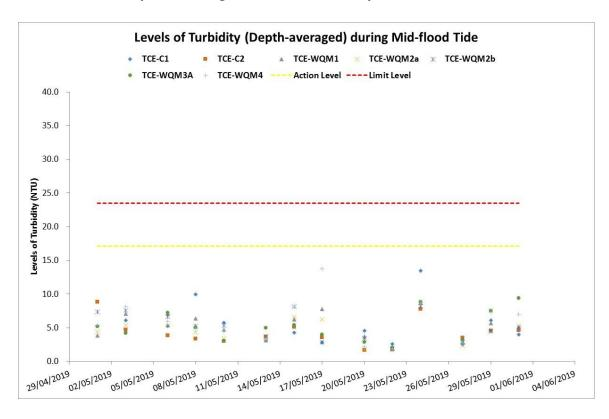


Figure 6: Levels of Turbidity (Depth-averaged) (NTU) recorded at Mid-flood Tide during the Water Quality Monitoring between 1 and 31 May 2019

Source: P:\Projects\0445700 CEDD ET for Tung Chung.JT\02_Deliverable\10 Monthly EM&A Report\

ricport (

Date: May 2019

Environmental Resources Management



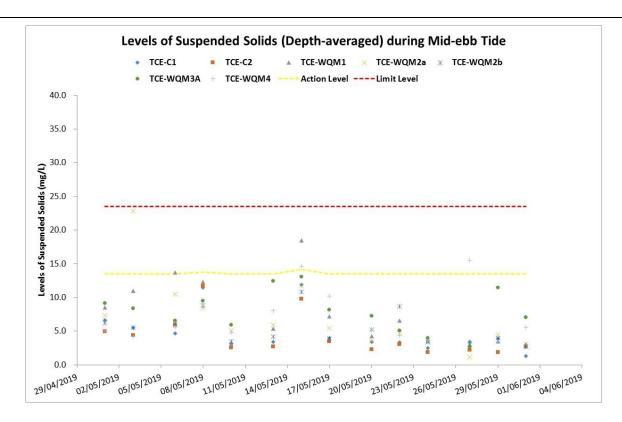


Figure 7: Levels of Suspended Solids (Depth-averaged) (mg/L) recorded at Mid-ebb Tide during the Water Quality Monitoring between 1 and 31 May 2019

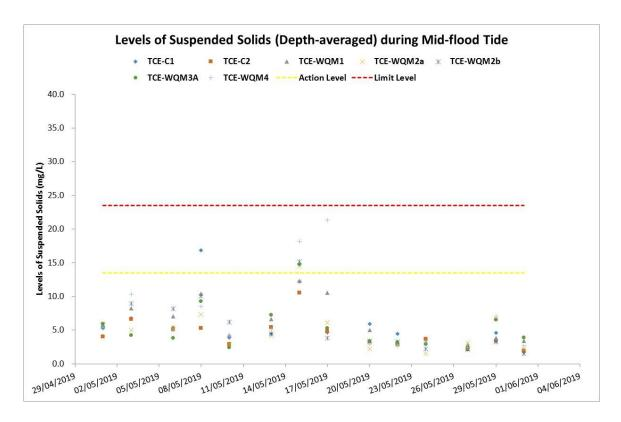


Figure 8: Levels of Suspended Solids (Depth-averaged) (mg/L) recorded at Mid-flood Tide during the Water Quality Monitoring between 1 and 31 May 2019

Source: P:\Projects\0445700 CEDD ET for Tung Chung.JT\02_Deliverable\10 Monthly EM&A Report\

Date: May 2019

Environmental Resources Management



										_						De	pth-averag	red			
Date	Tide	Station	Weather Condition	Sea Condition	Sampling Time	Water Depth (m)	Water Level	Sampling depth (m)	Replicate	Water Temperature ('C)	pН	Salinity (ppt)	Dissolved Oxygen (DO) (mg/L)	DO Saturation (%)	Turbidity (NTU)	Suspended Solids (SS) (mg/L)	DO (mg/L)	Turbidity	V		
01-05-2019	Mid-Ebb	TCE-C1	Cloudy	Rough	12:33	8.8	Surface	1.0	1	25.4	83	16.0	7.1	94.8	7.7	7.5	()	(NTU)	(
							2	25.5	8.3	16.0	7.1	94.8	7.5	7.1	1						
							Middle	4.4	1	25.5	8.3	16.1	7.1	94.7	9.6	6.3	7.1	7.1	6.6		
									2	25.5	8.3	16.1	7.1	94.6	9.4	7.0		7	0.0		
							Bottom	7.8	2	25.5 25.5	8.3	18.1	7.0 7.0	94.2 94.2	43	5.7	7.0				
	ł	TCE-C2	Cloudy	Rough	10:07	12.3	Surface	1.0	1	25.2	8.3	18.1 14.7	7.0	94.2	3.5	6.0 4.1			+		
		renez	Cioudy	nough	10.00	12	Junie	2.0	2	25.2	8.3	14.8	7.2	94.8	3.6	4.0					
							Middle	6.2	1	25.2	8.3	16.9	7.1	94.6	4.5	4.7	7.1	4.0	5.0		
									2	25.2	8.3	16.9	7.1	94.6	4.7	5.7		4.0	5.0		
							Bottom	11.3	1	25.3	8.3	16.2	7.2	96.0	3.8	5.6	7.2				
	-	TCE-WQM1	Cloudy	Moderate	11:46	8.3	Surface	1.0	2	25.3 25.5	8.3	16.2 15.8	7.2 7.3	96.1 97.8	3.9 4.9	5.6 7.3			+		
		ICE-WQMI	Cloudy	Noderate	11.40	0.3	Surface	1.0	2	25.5	8.2	15.8	7.3	97.8	5.0	65	+				
							Middle	4.2	1	25.4	8.2	16.3	7.2	96.8	13.7	9.2	7.3				
									2	25.4	8.2	16.3	7.2	96.9	13.6	8.4		8.4	8.5		
							Bottom	7.3	1	25.4	8.2	17.2	7.1	95.2	6.4	10.3	7.1				
	ļ	TOT INTO 18			44.05	70		4.0	2	25.4	8.2	17.2	7.1 7.5	95.3	6.5 7.9	9.4 7.3		+			
		TCE-WQM2a	Cloudy	Moderate	11:05	7.8	Surface	1.0	2	25.6 25.6	8.2	17.2 17.2	7.5	101.4 101.4	7.9	6.4					
							Middle	3.9	1	25.5	8.2	17.4	7.4	100.0	5.7	8.5	7.5				
									2	25.5	8.2	17.4	7.4	100.0	5.8	7.5		6.9	7.3		
							Bottom	6.8	1	25.4	8.2		7.1	97.0	7.0	6.6	7.1				
	ļ								2	25.4	8.2	19.5	7.1	97.1	6.9	7.6					
		TCE-WQM2b	Cloudy	Moderate	10:49	11.5	Surface	1.0	2	25.2 25.2	8.2	14.5 14.5	7.1 7.1	93.0 93.0	9.6 9.7	5.3 6.3	4				
							Middle	5.8	1	25.1	83	14.6	7.1	95.5	3.9	7.0	7.2				
								-	2	25.1	8.3	14.6	7.3	95.7	3.7	6.1	1	7.0	6.2		
							Bottom	10.5	1	25.2	8.3	15.1	7.0	93.2	7.5	6.8	7.0	1			
									2	25.2	8.3	15.1	7.1	93.3	7.5	5.8	7.0				
		TCE-WQM3A	Cloudy	Calm	11:20	3.8	Surface	1.0	2	25.8 25.8	8.2	16.6 16.6	7.1 7.1	96.0 95.9	6.6 6.6	8.6 8.5	7.1	7.1	7.1		
							Bottom	2.8	1	25.8	8.2	16.9	7.1	96.0	8.3	10.2		7.5	9.2		
						DOMONI	2.0	2	25.8	8.2	16.9	7.1	96.1	8.5	9.3	7.1					
		TCE-WQM4	Cloudy	Calm	11:33	3.2	Surface	1.0	1	25.6	8.3	15.9	7.5	100.2	7.1	6.5	7.5		1		
			i i						2	25.5	8.3	15.9	7.5	99.9	7.0	5.7	7.5	8.1	5.0		
							Bottom	2.2	1	25.6 25.6	8.2	16.2	7.6 7.6	101.8 101.6	9.1	4.4 3.5	7.6				
01-05-2019	NG J Tland	TCE-C1	Cloudy	Moderate	15:20	8.6	Surface	1.0	2	25.5	8.2	16.2 16.0	7.6	95.1	9.1	43		+	+		
01-03-2019	MIG-FIOOG	TCE-CI	Cloudy	Moderate	13.20	0.0	Surrace	1.0	2	25.5	83	16.0	7.1	95.0	4.4	5.3					
							Middle	4.3	1	25.4	8.3	16.0	7.1	94.6	5.1	5.5	7.1				
									2	25.4	8.3	16.0	7.1	94.6	5.2	6.2		5.3	5.3		
							Bottom	7.6	1	25.3	8.3	19.7	7.0	95.4	6.2	4.8	7.0				
	-	TCE-C2	OL 1		17:24	12.5		1.0	2	25.3	8.3	19.7	7.0 7.4	95.6 99.7	6.5	5.8 4.0			+		
		TCE-C2	Cloudy	Rough	17:24	12.5	Surface	1.0	2	25.4 25.4	8.3	17.3 17.3	7.4	99.7	13.2	4.0	+				
							Middle	6.3	1	25.3	8.3	18.1	7.4	99.4	9.2	4.0	7.4				
									2	25.3	8.3	18.0	7.4	99.4	10.0	3.7		8.8	4.0		
							Bottom	11.5	1	25.4	8.3	17.9	7.6	101.8	3.7	4.4	7.6	1			
	ļ								2	25.4	8.3	17.9	7.6	101.9	3.7	3.8					
		TCE-WQM1	Cloudy	Calm	16:03	8.1	Surface	1.0	1 2	26.3 26.2	8.3	16.0 16.0	8.3	112.3 112.2	3.8	6.5	4				
			1	1	1		Middle	4.1	1	26.3	8.3	16.0	8.4	114.0	3.7	6.0	8.4		1		
			1	1	1				2	26.2	8.3	16.0	8.4	114.0	3.7	5.0	1	3.8	5.7		
							Bottom	7.1	1	26.3	8.3	16.1	8.2	111.2	4.0	5.7	8.2	1			
	ļ			L					2		8.3	16.1	8.2	111.1	4.0	5.1			1		
		TCE-WQM2a	Cloudy	Moderate	16:41	7.6	Surface	1.0	1 2	25.7 25.7	8.4	15.9 15.9	8.2 8.2	109.7 109.7	4.6 4.6	6.0	4				
							Middle	3.8	1	25.7 25.7	8.4	15.9 16.1	8.2 8.1	109.7	4.6	6.8 5.6	8.2				
							Milduc	3.0	2	25.7	8.4	16.1	8.1	109.1	3.9	6.4		4.4	5.9		
			1		1		Bottom	6.6	1	25.5	8.4	16.8	7.7	103.7	4.7	5.3	7.7	i	1		
	Į			1					2	25.5	8.4	16.8	7.7	103.5	4.8	5.4	1.1				
	ĺ	TCE-WQM2b	Cloudy	Rough	16:54	11.3	Surface	1.0	1 2	25.5 25.5	8.3	17:1	7.5 7.5	100.6	6.5	4.8	1 _	_	1		
			1	1	1		Middle	5.7	1	25.5 25.4	8.3	17.1 17.6	7.5 7.4	100.6 99.6	6.5 8.6	5.8 5.5	7.4	l	1		
			1	1	1		Middle	3.7	2	25.4	8.3	17.6	7.4	99.6	8.6	5.6	†	7.3	5.8		
							Bottom	10.3	1	25.4	8.3	17.9	7.4	100.3	6.9	7.0	7.4	1	1		
			<u> </u>			<u> </u>			2	25.4	8.3	17.9	7.5	100.6	7.0	6.0	7.4	Щ.			
	Ī	TCE-WQM3A	Cloudy	Calm	16:27	3.7	Surface	1.0	1	26.0	8.3	15.0	8.4	111.9	6.4	5.7	8.3				
			1		1		Bottom	2.7	2	26.0 26.0	8.3	15.0 15.0	8.3 8.5	111.7 113.6	6.5 3.9	6.2 5.7		5.2	5.9		
			1		1		Bottom	2.7	2	26.0 26.0	8.3	15.0 15.0	8.5 8.5	113.6 113.4	3.9	5.7	8.5		1		
	1	TCE-WQM4	Cloudy	Calm	16:15	3.4	Surface	1.0	1	25.9	8.2	15.0	8.1	108.8	5.4	5.0			+		
				1					2	25.9	8.2	15.2	8.1	108.7	5.3	4.9	8.1	5.4	5.4		
							Bottom	2.4	1	25.9	8.2	15.4	8.1	108.6	5.3	5.4	8.1	5.4	5.4		
			l	1		1			2	25.9	8.2	15.4	8.1	108.5	5.5	6.2		1	1		

			107 -0		c "						- 1						De	ged	
Date	Tide	Station	Weather Condition	Sea Condition	Sampling Time	Water Depth (m)	Water Level	Sampling depth (m)	Replicate	Water Temperature ('C)	pН	Salinity (ppt)	Dissolved Oxygen (DO) (mg/L)	DO Saturation (%)	Turbidity (NTU)	Suspended Solids (SS) (mg/L)	DO (mg/L)	Turbidity (NTU)	00/ 00
03-05-2019	Mid-Ebb	TCE-C1	Fine	Moderate	13:37	7.9	Surface	1.0	1		8.0	24.7	7.0	98.3	2.8	4.5		(1410)	_
									2		8.0	24.7	7.0	98.3	2.8	4.1	6.9		
							Middle	4.0	1		8.0	25.4 25.4	6.9	96.5 96.5	2.7	7.5 8.5		3.2	5.5
							Bottom	6.9	2		8.0 7.9	25.4	6.9	96.5	4.0	8.5			
							DOUGH	0.9	2		7.9	27.0	6.5	93.2	4.1	4.8	6.5		
		TCE-C2	Fine	Moderate	11:25	12.5	Surface	1.0	1		7.8	24.2	6.5	89.7	3.6	3.4			+
									2		7.8	24.2	6.5	89.6	3.6	2.8	6.4		
							Middle	6.3	1	24.9	7.7	25.4	6.3	88.2	3.3	4.0	0.4	3.2	4.4
							_		2		7.7	25.4	6.3	88.1	3.3	3.0			
							Bottom	11.5	1 2		7.4	26.2 26.1	6.3	88.1 88.1	2.8	6.4	6.3		
		TCE-WQM1	Fine	Calm	12:50	9.1	Surface	1.0	1		8.0	21.5	6.7	92.2	2.5	8.3			+
									2		8.0	21.5	6.7	92.2	2.5	9.3	1		
							Middle	4.6	1		8.0	22.4	6.5	90.3	5.1	9.4	6.6	4.5	10.9
									2		8.0	22.5	6.5	90.2	5.0	8.4			10.9
							Bottom	8.1	1	25.1	8.0	23.4	6.3	87.4	6.1	15.6	6.3		
		TCE-WQM2a	Fine	Moderate	12:12	7.4	Surface	1.0	2	25.1 24.8	8.0	23.4 22.2	6.3	87.4 90.0	6.0 5.2	14.6 5.4			+
		TCE-WQM2a	rine	woderate	12.12	7.4	Surface	1.0	2	24.8	8.0	22.2	6.6	90.0	5.2	6.4	+		
							Middle	3.7	1		7.9	24.1	6.4	87.9	10.4	17.8	6.5		
		l				1			2	24.8	7.9	24.1	6.4	87.8	10.3	16.8	1	11.7	22.8
		l				1	Bottom	6.4	1	25.1	7.9	24.7	6.3	88.2	19.6	45.4	6.3	1	
									2		7.9	24.7	6.3	88.3	19.7	45.2	0.3	Ь—	
		TCE-WQM2b	Fine	Moderate	12:00	10.8	Surface	1.0	1	25.0 25.0	7.9	22.0 22.0	6.8	93.4 93.4	4.3	5.6	4		
							Middle	5.4	2		7.9	22.0	6.8	93.4 91.2	4.3	6.6	6.7		
							Middle	5.4	2		7.8	22.3	6.6	91.2	4.1	4.7	+	4.5	5.5
							Bottom	9.8	1	25.4	7.7	24.2	6.5	91.0	5.3	6.5			
									2	25.4	7.7	24.2	6.5	91.0	5.3	5.7	6.5		
		TCE-WQM3A	Fine	Calm	12:26	4.1	Surface	1.0	1		7.9	22.6	6.5	89.2	5.8	7.0	6.5		T
									2		7.9	22.6	6.5	89.2	5.8	8.0	0.3	6.1	8.4
							Bottom	3.1	1 2		7.9	23.0	6.4	88.5	6.5	8.9	6.4	ı '	
		TCE-WQM4	Fine	Calm	12:38	2.8	Middle	1.4	1		7.9 8.0	23.0	6.4 7.0	88.6 96.0	6.5	9.5 3.8		+	+
		TCE-WQM4	rine	Califi	12.30	2.0	Middle	1.4	2		8.0	21.7	7.0	95.9	3.4	4.6	7.0	3.4	4.2
03-05-2019	Mid-Flood	TCE-C1	Cloudy	Moderate	16:46	7.7	Surface	1.0	1		8.1	25.0	6.8	93.8	5.1	6.0			+
			,						2	24.8	8.1	25.0	6.8	93.8	5.1	5.0	6.7		
							Middle	3.9	1		8.1	26.1	6.7	93.1	6.0	6.4	0.7	6.1	6.8
							_		2		8.1	26.1	6.7	93.1	6.0	7.4		0.1	0.0
							Bottom	6.7	2		8.1	27.0 27.0	6.6	93.2 93.2	7.2 7.2	8.1 7.6	6.6		
		TCE-C2	Cloudy	Moderate	18:51	13.0	Surface	1.0	1		8.0	25.2	6.5	93.2 89.9	4.8	5.3			+
		101-02	Ciouny	Modernie	10.51	13.0	Junice		2		8.0	25.2	6.5	89.8	5.0	4.3	1		
							Middle	6.5	1		8.0	26.5	6.5	89.6	4.5	7.9	6.5		
									2		8.0	26.5	6.5	89.6	4.4	7.3		4.7	6.6
							Bottom	12.0	1		8.0	26.7	6.4	89.6	4.7	7.9	6.4		
		TOTE MICH.	G 1	6.1	47.00	0.4		4.0	2		8.0	26.7	6.4	89.6 95.5	4.8	7.0			
		TCE-WQM1	Cloudy	Calm	17:29	8.6	Surface	1.0	2		8.1	22.8 22.8	7.0 7.0	95.5 95.5	5.1 5.1	6.5 5.5	-		
		l				1	Middle	4.3	1	24.2	8.1	23.0	7.0	95.8	6.3	5.2	7.0		1
		l				1			2		8.1	23.0	7.1	95.9	6.7	5.5	1	7.1	8.2
					1	1	Bottom	7.6	1	24.1	8.1	23.6	7.1	96.4	9.6	14.0	7.1	1	1
									2		8.1	23.6	7.1	96.4	9.5	12.5	7.4		
		TCE-WQM2a	Cloudy	Moderate	18:07	7.5	Surface	1.0	1		8.0	23.7	6.8	92.5	4.1	4.9	4		
		l				1	Middle	3.8	2		8.0	23.7	6.8	92.5 91.4	4.1 5.5	4.6 5.4	6.7		1
		l				1	muuie	3.0	2		8.0	23.9	6.7	91.4	5.7	4.5	1	5.4	5.0
		l				1	Bottom	6.5	1		8.0	24.2	6.6	90.0	6.5	5.1		1	1
		l				1			2	24.3	8.0	24.2	6.6	90.1	6.5	5.6	6.6		1
		TCE-WQM2b	Cloudy	Moderate	18:18	11.1	Surface	1.0	1		8.0	24.3	6.7	91.3	5.0	6.3			
		l				1			2		8.0	24.3	6.7	91.3	4.8	5.3	6.6		1
		l				1	Middle	5.6	2		8.0	24.6 24.6	6.6	90.3 90.4	8.8 8.8	11.4 10.1	1	7.5	8.9
		l				1	Bottom	10.1	1		8.0	24.6	6.6	90.4	8.8 8.9	10.1 9.8	-	-	1
		l				1	DOMOIN	10.1	2	24.2	8.0	24.6	6.6	90.7	9.0	10.7	6.6		
		TCE-WQM3A	Cloudy	Calm	17:55	3.9	Surface	1.0	1	24.7	8.0	23.0	6.8	92.9	3.5	4.0			+
						1			2	24.7	8.0	23.0	6.8	92.9	3.5	3.4	6.8	4.2	4.2
					1	1	Bottom	2.9	1	24.4	8.0	23.7	6.7	91.7	4.8	4.6	6.7	4.2	4.3
									2		8.0	23.7	6.7	91.7	4.9	5.1	0.7		
		TCE-WQM4	Cloudy	Calm	17:43	2.7	Middle	1.4	1		8.0	23.7	6.8	93.2	8.1	10.0	6.8	8.1	10.4
		1	1		1	1			2	24.3	8.0	23.7	6.8	93.4	8.1	10.7	1		1

											-							Depth-averaged	_
Date	Tide	Station	Weather Condition	Sea Condition	Sampling Time	Water Depth (m)	Water Level	Sampling depth (m)	Replicate	Water Temperature (°C)	ptt	Salinity (ppt)	Dissolved Oxygen (DO) (mg/L)	DO Saturation (%)	Turbidity (NTU)	Suspended Solids (SS) (mg/L)	DO (mg/L)	Turbidity (NTU)	SS (mg/L)
06-05-2019	Mid-136	TCE-C1	Cloudy	Rough	12:11	7.5	Surface	1.0	1	23.9	5.2		6.8	93.3	11.0	4.5			_
									2	23.9	5.2		6.5	93.3	11.1	4.3	6.8		
							Middle	3.8	1 2	24.0 24.0	5.2 5.2		6.8	93.5 93.7	11.8 11.9	3.8 4.8	_	11.5	4.7
							Bettem	6.5	1	24.0	8.2		69	94.1	11.6	45	_		
							Detroit		2	24.0	5.2	25.5	6.9	943	11.6	5.8	6.9		
		TCE-C2	Cloudy	Moderate	14:01	14.8	Surface	1.0	1	24.0	5.1	23.8	7.0	94.7	10.2	6.5			+
									2	24.0	5.1	23.8	7.0	94.8	10.2	7.6	6.9		
							Middle	7.4	1	24.0	5.2	23.8	6.9	93.8	9.0	5.7	6.9	84	6.0
									2	24.0	5.2		6.9	93.8	9.0	4.7			
							Bottom	13.5	1	23.9 23.9	5.2 5.2	23.8 23.8	69	94.0 94.1	6.0	5.1 6.1	6.9		
		TCE-WQM1	Cloudy	Moderate	12:55	8.1	Surface	1.0	2	23.9	5.1	25.6	6.8	92.9	10.8	14.7			+
										71.9	51	75.6	68	92.8	10.9	15.7	-		
							Middle	4.1	1	23.9	5.1	25.6	6.5	92.8	10.6	10.8	6.8		
									2	23.9	5.1		6.8	92.5	10.7	11.7		10.3	13.7
							Sottom	7.1	1	24.0	5.1		6.8	92.5	9.5	15.1	6.7		
									2	24.0	5.1	25.5	6.7	92.7	9.5	14.2			
		TCE-WQM2a	Cloudy	Moderate	13:26	6.9	Surface	1.0	1	23.9	5.1	24.5	6.7	91.4	6.9	11.6	_		
							Middle	3.5	1	23.9 23.9	8.1 8.1		6.7	91.4 91.0	6.9	11.9	6.7		
							Middle	33	2	23.9	5.1		6.7	90.9	6.5	10.1	_	7.1	10.5
							Bettem	5.9	1	23.9	5.2		6.6	90.6	7.5	9.5	_		
							Detroit	2.9	2	23.9	5.2		6.6	90.7	7.6	95	6.6		
		TCE-WQM2b	Cloudy	Moderate	13:40	10	Surface	1.0	1	24.1	5.1	23.8	6.8	92.4	4.7	6.8			+
									2	24.1	5.1	23.9	6.8	92.4	4.5	5.8	6.8		
							Middle	5.0	1	24.1	5.1	23.9	6.8	92.2	4.7	6.4		5.2	6.1
									2	24.1	5.1		6.8	92.2	4.7	5.5		**	0.1
							Betteen	9,0	1	24.1	5.2		6.8	92.5	6.3	6.5	6.8		
		TCE-WQM5A	Cloudy	Moderate	13:16	3.3	Surface	1.0	2	24.1 23.7	5.2 5.2		6.8	92.6 92.9	6.3 8.2	5.4 8.2	_		
		ICE-WQMSA	Cionaly	Moderate	1330	3.3	Sunace	1.0	2	23.7	5.2	24.1	69	93.1	8.2 8.2	8.2 8.1	6.9		
							Sottom	2.3	1	23.7	83	25.5	70	94.9	5.4	34	_	6.8	6.5
							Detroit		2	23.6	5.3		7.0	95.0	5.4	44	7.0		
		TCE-WQM4	Cloudy	Moderate	1305	3.2	Surface	1.0	1	23.8	5.2	24.3	6.9	94.0	6.5	4.9	6.9		1
									2	23.8	5.2	24.3	6.9	94.1	6.5	5.8	6.9	6.6	5.6
							Settem	2.2	1	23.8	8.3	24.4	7.0	95.4	6.4	5.9	7.0	6.6	3.6
									2	23.8	5.3	24.4	7.0	95.5	6.5	5.7			
6-05-2019	Mid-Flood	TCE-C1	Cloudy	Rough	7:55	7.9	Surface	1.0	1 2	23.6 23.6	8.1 8.1		67	90.6 90.7	5.4 5.3	33 43			
							Middle	4.0	1	23.6 23.6	5.1 5.1		6.7 6.7	90.7 90.1	5.3	4.5	6.7		
							Middle	4.0	2	23.6	8.1		6.7	90.1	5.2	3.6	_	5.3	5.4
							Bottom	6.9	î	23.6	5.1		67	90.2	5.4	8.3			
									2	23.6	5.1	24.2	6.7	90.3	5.4	8.0	6.7		
		TCE-C2	Cloudy	Moderate	6:12	15.6	Surface	1.0	1	23.9	7.7	23.9	6.7	90.8	3.7	3.2			1
									2	23.9	7.7	23.9	6.7	90.7	3.7	4.0	6.7		
							Middle	7.5	1	24.0	7.7		6.6	90.5	4.0	5.6	4.7	3.9	5.1
									2	24.0	7.7		6.6	90.5	4.1	5.5			
							Settem	14.6	1	23.9 23.9	7.6		6.6	90.6 90.7	2.9	5.8	6.6		
		TCE-WOMI	Cloudy	Moderate	7:19	10.7	Surface	1.0	2	23.9	7.6 5.1	24.3 24.2	6.7	90.7	5.3	6.5			
		ICE-WQMI	Cionaly	Moderate	27.89	10.7	Sunace	1.0	- 1	23.6	5.2	24.2	6.5	92.2	5.3	6.9	-		
		1	l	1	1	1	Middle	5.4	1	23.6	5.2		68	92.1	7.9	8.0	6.8	l	1
		1	l	1	1	1	,		2	23.6	5.2	24.2	68	92.5	7.9	7.3	7	7.1	7.1
		1	l	1	1	1	Bottom	9.7	1	23.6	5.2		6.9	92.7	8.1	6.2	6.9	1	1
									2	23.4	5.2	24.4	6.9	93.3	8.1	7.2	6.9		
		TCE-WQM2a	Cloudy	Moderate	6:47	8.7	Surface	1.0	1	23.8	5.1	23.9	6.7	90.7	4.5	6.0			T
									2	23.8	5.1	23.9	6.7	90.7	4.5	5.1	6.7		
							Middle	4.4	1	23.9	5.1		6.7	90.9	4.6	5.7	_	5.3	5.3
							Bottom	7.7	2	23.8 23.8	5.1 5.1		6.7 6.7	91.3 91.3	4.6 6.5	55 44			
							notion	1.1	2	23.8	5.1	23.9	6.7	91.5	6.9	11	6.7		
		TCE-WQM25	Cloudy	Moderate	6:34	11.8	Surface	1.0	î	24.0	5.1	24.3	66	90.0	5.9	85	_		+-
						****			2	24.0	5.1	24.3	6.6	90.0	5.9	7.6	-		
		1	l	1	1	1	Middle	5.9	1	24.0	5.1	24.4	6.6	90.2	6.5	8.9	6.6	6.6	8.1
		1	l	1	1	1			2	24.0	5.1		6.6	90.3	6.4	8.3		6.6	8.5
		1	l	1	1	1	Bottom	10.8	1	24.0	5.2		6.7	91.0	7.6	7.3	6.7	l	1
									2	24.0	5.2		6.7	91.1	7.6	8.2	4.7		1
		TCE-WQM3A	Cloudy	Moderate	6:58	4.8	Surface	1.0	1	25.7	5.1		6.7	90.4	3.4	3.1	6.7	l	1
		1	l	1	1	1	—		2	23.7	5.1 5.1	24.1	6.7	90.5	3.4	4.5	_	7.2	3.8
		1	l	1	1	1	Bottom	3.8	2	23.7	5.1	24.1	6.8	91.6 91.7	11.0 11.0	4.0 3.9	6.5		
		TCE-WQM4	Cloudy	Moderate	7:09	4	Surface	1.0	1	23.7	8.1	24.0	6.7	90.8	4.2	42	+		+
		102-110304	Callidy	- AMADELINE	7.09	•	- AMERICA	0	2	23.7	5.1		6.7	90.8	4.2	4.2 5.2	6.7	l	
- 1]	l	1	1	1	Bottom	3.0	î	23.8	5.2	24.2	6.7	91.0	7.6	48	6.7	5.9	5.0
		1	l	1	1	1			2	23.8	5.2		6.7	91.0	7.6	5.8	6.7	l	1

																	De	pth-averag	ged
Date	Tide	Station	Weather Condition	Sea Condition	Sampling Time	Water Depth (m)	Water Level	Sampling depth (m)	Replicate	Water Temperature ('C)	pН	Salinity (ppt)	Dissolved Oxygen (DO) (mg/L)	DO Saturation (%)	Turbidity (NTU)	Suspended Solids (SS) (mg/L)	DO (mg/L)	Turbidity	tv
08-05-2019	Mid-Ebb	TCE-C1	Rainy	Moderate	13:27	9	Surface	1.0	1	22.8	8.0	27.0	7.1	95.9	5.3	10.7	((NTU)	
00-05-2017	MIG-LOD	icisci	Namey	Moderate	1.0.23		Juniece	1.0	2	22.8	8.0	27.0	7.1	95.8	5.2	9.8	1		
							Middle	4.5	1	22.8	8.0	27.2	7.0	94.7	5.1	8.2	7.0	6.0	11.5
									2	22.8	8.0	27.2	7.0	94.4	5.2	8.9		6.0	11.5
							Bottom	8.0	2	23.6	8.0	28.6	6.8	94.7	7.6	15.8	6.8		
	-	TCE-C2	Cloudy	Moderate	15:20	13.8	Surface	1.0	1	23.6 23.4	8.0	28.6	6.8	94.9 92.3	7.5 4.2	15.5 7.5			+
		ICE-C2	Cloudy	Moderate	15.20	13.8	Suriace	1.0	2	23.3	8.0	23.7	6.9	92.4	4.2	8.4	+		
							Middle	6.9	1	22.5	8.0	23.3	6.9	91.5	4.2	10.1	6.9	4.7	11.7
									2	22.5	8.0	23.3	6.9	91.5	4.2	11.1	1	4.7	11.7
							Bottom	12.8	1	22.6	8.0	23.7	6.9	91.3	5.6	16.7	6.9		
	-	TCE-WQM1	Rainy	Calm	14:11	8.4	Surface	1.0	2	22.6 22.5	8.0	23.7 25.2	6.9 7.0	91.4 92.8	5.6 7.3	16.2			+
		ICE-WQMI	Kainy	Caim	14:11	8.4	Surrace	1.0	2	22.5	8.0	25.2	7.0	92.8	7.3	11.7	4		
							Middle	4.2	1	22.4	8.0	25.3	6.9	92.4	7.3	10.6	6.9		
									2	22.4	8.0	25.3	6.9	92.4	7.3	11.0	1	8.4	12.3
							Bottom	7.4	1	22.8	8.0	25.4	6.9	93.1	10.6	14.4	6.9	1	
	Į								2	22.8	8.0	25.4	6.9	93.3	10.6	15.4	0.5		
		TCE-WQM2a	Rainy	Moderate	14:45	7	Surface	1.0	1 2	22.9 22.9	8.0	24.2 24.2	6.9	92.9 92.9	5.2 5.2	7.7			
							Middle	3.5	1	22.9	8.0	24.2	6.9	92.9	5.9	8.4 8.5	6.9		
							Militar		2	22.3	8.0	24.5	6.9	91.0	5.9	9.5	1	5.6	8.5
							Bottom	6.0	1	22.9	8.0	24.2	6.9	91.8	5.5	8.4	6.9	1	
									2	22.9	8.0	24.2	6.9	91.9	5.5	8.2	6.9		
	ĺ	TCE-WQM2b	Rainy	Moderate	14:58	12	Surface	1.0	1	23.3	8.0	22.4	7.0	93.2	3.4	7.1			
							Middle		2	23.2	8.0	22.4	7.0	93.2	3.6	7.4	7.0		
							Middle	6.0	2	22.8 22.8	8.0	23.1	6.9	92.0 92.0	4.3	6.0 7.0	4	5.2	8.8
							Bottom	11.0	1	22.9	8.0	23.9	6.9	91.4	7.8	12.1		1	
							DOMAII	22.0	2	22.9	8.0	23.9	6.9	91.6	7.7	13.1	6.9		
	İ	TCE-WQM3A	Rainy	Calm	14:34	4.8	Surface	1.0	1	23.1	8.0	23.4	6.8	91.4	5.6	9.1	6.8		1
		-							2	23.1	8.0	23.4	6.8	91.4	5.5	8.6	6.8	5.9	9.5
							Bottom	3.8	1	23.0	8.0	23.6	6.8	90.0	6.2	10.1	6.8	3.9	9.5
	ļ						Surface		2	23.0 22.8	8.0	23.6	6.8	90.2 91.9	6.2 5.6	10.2 7.8	-		
		TCE-WQM4	Rainy	Calm	14:15	4.5	Surface	1.0	2	22.8	8.0	24.1 24.1	6.9	91.9	5.6	7.8 8.3	6.9		
							Bottom	3.5	1	22.9	8.0	24.1	6.9	92.2	6.8	10.3		6.2	9.1
							DOMAII		2	22.9	8.0	24.0	6.9	92.4	6.8	9.9	6.9		
08-05-2019	Mid-Flood	TCE-C1	Cloudy	Moderate	9:07	8.8	Surface	1.0	1	23.2	8.0	26.7	6.8	93.1	6.9	13.4			_
									2	23.2	8.0	26.7	6.8	93.1	6.9	12.4	6.8		
							Middle	4.4	1	23.2	8.0	27.0	6.8	93.2	7.4	11.5		10.0	16.8
							Bottom	7.8	2	23.2 23.2	8.0	27.0 27.4	6.8	93.2 93.6	7.4 15.7	12.5 26.0		1	
							Dottom	7.8	2	23.2	8.0	27.4	6.8	93.6	15.6	25.2	6.8		
	t	TCE-C2	Cloudy	Moderate	7:15	13.8	Surface	1.0	1	23.3	7.7	23.9	6.8	91.1	3.4	5.8			+
									2	23.3	7.7	23.9	6.8	91.2	3.5	6.0	6.8		
							Middle	6.9	1	23.3	7.7	23.8	6.8	91.7	3.3	5.1	6.8	3.4	5.3
							Bottom		2	23.3	7.7	23.8	6.8	91.8	3.4	4.2			-
							Bottom	12.8	2	23.2 23.2	7.7	23.9	6.8	91.2 91.2	3.4	5.3 5.2	6.8		
	ł	TCE-WQM1	Cloudy	Calm	8:24	8.7	Surface	1.0	1	23.2	8.0	23.9	6.8	91.1	5.4	10.3			+
			Linus				- marke		2	23.0	8.0	23.9	6.8	91.1	5.4	9.9			
				l	l		Middle	4.4	1	22.8	8.0	23.9	6.8	91.0	5.2	9.4	6.8	6.4	10.4
				l	l				2	22.8	8.0	23.9	6.8	91.0	5.1	10.1		0.4	10.4
				l	1		Bottom	7.7	1	22.8	8.0	24.1	6.9	91.7	8.7	11.9	6.9	1	1
	ļ	TCE-WQM2a	Cloudy	Moderate	7:51	7.2	Surface	1.0	2	22.8 23.4	8.0	24.1 23.5	6.9	91.8 89.8	8.7 4.5	10.9 7.1		-	+
		rcE-wQM2a	Cloudy	Atoderate	7:51	7.2	Surrace	1.0	2	23.4	8.0	23.5	6.7	89.8 89.8	4.5	7.1 8.1	+	1	1
				l	l		Middle	3.6	1	23.3	8.0	23.5	6.7	89.8	4.0	7.9	6.7		
									2	23.3	8.0	23.5	6.7	89.8	4.1	6.9	1	4.3	7.4
							Bottom	6.2	1	23.4	8.0	23.6	6.7	90.4	4.4	7.5	6.7	1	
	Į								2	23.4	8.0	23.6	6.7	90.5	4.4	6.6	0.7		
		TCE-WQM2b	Cloudy	Moderate	7:39	11.2	Surface	1.0	1 2	23.3 23.3	7.9	23.9	6.7	89.9	4.8	9.3	4	1	1
				l	1		Middle	5.6	1	23.3 23.2	7.9	23.9	6.7	89.9 90.0	4.9 5.0	10.2 11.1	6.7	1	1
				l	1		Middle	3.0	2	23.2	7.9	23.9	6.7	90.0	5.0	10.1	1	5.2	10.1
				l	1		Bottom	10.2	1	23.4	7.9	24.3	6.7	90.0	5.8	10.2		1	1
				l	1				2	23.4	7.9	24.3	6.7	90.1	5.8	9.6	6.7	1	1
	İ	TCE-WQM3A	Cloudy	Calm	8:02	4.4	Surface	1.0	1	23.1	8.0	23.6	6.7	89.7	4.0	9.8	6.7		1
				l	1				2	23.1	8.0	23.6	6.7	89.7	4.0	8.8	6.7	5.0	9.3
				l	l		Bottom	3.4	1	23.1	8.0	23.7	6.7	90.0	6.1	9.7	6.7		
		TCE-WOM4	Claudy	Calm	8:12	42	Surface	1.0	2	23.1	8.0	23.7	6.7	90.0	6.0	8.9			+
		TCE-WQM4	Cloudy	Calm	8:13	4.2	Surface	1.0	1	23.1 23.3 23.3	8.0 8.0	23.7 23.6 23.6	6.7 6.7 6.7	90.0 89.5 89.5	4.8 4.8	8.9 8.6 9.1	6.7		+-
		TCE-WQM4	Cloudy	Calm	8:13	4.2	Surface	1.0		23.3	8.0 8.0 8.0	23.6	6.7	89.5	4.8	8.6		4.8	8.5

					_												Depth-averaged	
Date	Tide	Station	Weather Condition	Sea Condition	Sampling Time	Water Depth (m)	Water Level	Sampling depth (m)	Replicate	Water Temperature ('C)	pH Salinity (pp	t) Dissolved Oxygen (DO) (mg/L)	DO Saturation (%)	Turbidity (NTU)	Suspended Solids (SS) (mg/L)	DO (mg/L)	Turbidity (NTU)	SS (mg/L)
0-05-2019	Mid-Ebb	TCE-C1	Fine	Moderate	15:06	8.1	Surface	1.0	1	26.1	8.0 22.0	6.9	97.2	3.8	2.4			
									2	26.1	8.0 22.0	7.0	97.2	4.0	2.2	6.9		
							Middle	4.1	1 2	27.5 27.5	8.0 22.1 8.0 22.2	7.0 7.0	99.6 99.6	6.0	3.6		5.6	3.1
							Bottom	7.1	1	27.1	8.0 25.3	6.8	99.0	6.8	3.4		-	
									2	27.1	8.0 25.3	6.8	99.0	6.8	3.3	6.8		
		TCE-C2	Fine	Moderate	16:57	13	Surface	1.0	- 1	24.6	8.0 20.3	6.9	93.4	2.5	3.5			
									2	24.6	8.0 20.3	6.9	93.4	2.5	2.5	6.9		
							Middle	6.5	1	24.5	8.0 20.8 8.0 20.8	6.9	92.9	2.4	2.4		3.4	2.6
							Bottom	12.0	2	24.5	8.0 20.9	6.9	92.9	2.4 5.3	2.0	-		
									2	24.5	8.0 20.9	6.9	93.2	5.3	2.7	6.9		
		TCE-WQM1	Fine	Moderate	15:49	8.4	Surface	1.0	1	25.2	8.0 21.8	6.9	95.3	2.3	2.8			
									2	25.2	8.0 21.8	6.9	95.3	2.3	1.8	6.9		
							Middle	4.2	1	25.1	8.0 22.4	6.9	95.2	3.0	4.1		2.6	3.0
							Bottom	7.4	2	25.1 25.6	8.0 22.4 8.0 22.1	6.9	95.2 96.0	3.0 2.7	3.1 3.5		4	
							pottom	- //	2	25.6	8.0 22.1	6.9	96.0	2.6	2.8	6.9		
		TCE-WQM2a	Fine	Moderate	16:23	7.7	Surface	1.0	î	243	8.0 22.8	6.7	90.5	3.7	5.2	_		+
									2	24.3	8.0 22.8	6.7	90.5	3.7	4.4	6.6		
							Middle	3.9	1	24.5	8.0 23.1	6.6	89.9	4.4	5.2	6.6	4.4	5.1
							_		2	24.5	8.0 23.1	6.6	89.9	4.4	5.5			3.4
							Bottom	6.7	1 2	24.5 24.5	8.0 23.3 8.0 23.3	6.6	90.6 90.6	5.0 5.1	5.6 4.7	6.6		
		TCE-WQM2b	Fine	Moderate	16:35	11.2	Surface	1.0	1	24.7	7.9 20.3	6.9	92.7	2.1	2.9	_		+
		ici>nonio		Moderate	10.00	****	Juniace	1.0	2	24.7	7.9 20.3	69	92.7	2.1	1.9	-		
							Middle	5.6	- 1	24.5	7.9 20.6	6.8	91.8	2.0	2.7	6.8	2.9	3.5
									2	24.5	7.9 20.6	6.8	91.8	2.0	1.9			3.3
							Bottom	10.2	1	24.5	8.0 22.3	6.7	91.4	4.6	5.8	6.7		
		TCE-WQM3A	Fine	Calm	16:13	4.5	Surface	1.0	1	24.4 24.6	8.0 22.3 7.9 21.3	6.6	91.4 90.1	4.6 4.3	5.5 4.2			+
		ICL-HQADA		Cann	10.13	4.0	Juniace	1.0	,	24.6	7.9 21.3	6.6	90.1	43	5.2	6.6		
							Bottom	3.5	1	24.4	7.9 22.6	6.5	88.2	6.7	6.7		5.5	6.0
									2	24.4	7.9 22.6	6.5	88.2	6.7	7.7	6.5		
		TCE-WQM4	Fine	Calm	16:02	3.3	Surface	1.0	- 1	24.7	8.0 21.9	6.8	93.2	3.9	3.8	6.8		
									2	24.7	8.0 21.9	6.8	93.2	3.9	3.3		4.5	4.8
							Bottom	2.3	2	24.6 24.6	8.0 22.1 8.0 22.1	6.9	93.4 93.4	5.1 5.1	5.9 6.3	6.9		
10-05-2019	MidEland	TCE-C1	Cloudy	Moderate	11:00	7.9	Surface	1.0	1	243	8.0 21.5	6.8	91.9	4.1	3.1	-		+
									2	24.4	8.0 21.4	6.8	92.1	4.2	3.4	6.8		
							Middle	4.0	1	25.1	8.0 23.1	6.8	94.0	7.1	3.7	0.8	5.7	3.9
									2	25.1	8.0 23.1	6.8	94.1	7.2	4.2			
							Bottom	6.9	1 2	25.0 25.0	8.0 24.1 8.0 24.2	6.8	94.5 94.5	5.8 5.8	4.4 4.5	6.8		
		TCE-C2	Cloudy	Moderate	8.59	13.2	Surface	1.0	1	23.9	7.8 20.3	6.7	94.3 89.2	3.0	3.0	-		+
		renez	Canady	Moderate	0.37	10.2	Juniace	1.0	2	23.9	7.8 20.3	6.7	89.2	3.0	2.7	-		
							Middle	6.6	1	23.9	7.7 21.4	6.6	88.7	3.0	2.6	6.7	3.0	2.9
									2	23.9	7.7 21.4	6.6	88.8	3.1	3.3			2.9
							Bottom	12.2	1 2	24.0	7.7 20.4	6.8	90.3	3.0	3.1	6.8		
		TCE-WQM1	Cloudy	Moderate	10:10	8.6	Surface	1.0	1	23.9 24.0	7.7 20.4 7.9 22.2	6.8	90.6 90.0	4.2	2.8 3.9			+
		rea-regim	Canady	Moderate	20.20	0.0	Juniace	1.0	,	24.0	7.9 22.2	6.7	90.0	4.2	4.0	-		
							Middle	4.3	1	24.2	7.9 21.9	6.7	90.0	4.1	3.6	6.7	4.7	4.2
									2	24.2	7.9 21.9	6.7	90.1	4.1	4.6		4.7	4.2
							Bottom	7.6	1 2	24.2	7.9 22.3 7.9 22.3	6.7	90.8 90.9	5.9 5.9	5.1 4.2	6.7		
		TCE-WQM2a	Cloudy	Moderate	9:38	7.4	Surface	1.0	1	24.2 24.0	7.9 22.3	6.6	90.9 88.8	2.8	4.2			4
		ICE-WQM28	Caouay	Moderate	9:38	7.4	Surrace	1.0	2	24.0	7.9 20.7	6.6	88.8	2.8	3.1	-		
							Middle	3.7	1	24.0	7.9 20.9	6.6	88.7	3.1	2.2	6.6	3.4	2.9
									2	24.0	7.9 20.9	6.6	88.7	3.1	2.3		3.4	2.9
							Bottom	6.4	- 1	24.0	7.9 21.1	6.7	89.4	4.2	2.5	6.7		
		TCE-WQM2b	Cloudy	Moderate	9:23	10.8	Surface	1.0	2	23.9 24.0	7.9 21.1 7.9 22.5	6.7 6.5	89.5 88.0	4.5 6.5	3.3 7.9			
		ICE-WQSI2B	Ciouay	Moderate	923	10.5	Surrace	1.0	2	24.0	7.9 22.5	65	88.0	66	82	-		
							Middle	5.4	1	24.0	7.9 22.4	6.6	88.5	4.8	5.6	6.5		
	1 1		l	1	1	1			2	24.0	7.9 22.4	6.6	88.5	4.8	4.8		5.3	6.2
	1 1		l	1	1	1	Bottom	9.8	1	24.0	7.9 22.8	6.6	89.0	4.6	4.9	6.6	1	1
	1 1	TOTAL NAME OF CO.			0.00				2	24.0	7.9 22.8	6.6	89.2	4.7	5.9			
	1 1	TCE-WQM3A	Cloudy	Calm	9:49	4.3	Surface	1.0	1 2	24.0 24.0	7.9 20.2 7.9 20.2	6.6	88.6 88.6	2.9 2.9	3.3 2.5	6.6	1	1
	1 1		l	1	1	1	Bottom	3.3	1	24.0	7.9 20.2	6.6	88.6 89.4	3.0	2.5 2.0	+	3.0	2.4
	1 1		l	1	1	1			2	24.0	7.9 20.3	6.7	89.4	3.0	1.9	6.7	1	1
		TCE-WQM4	Cloudy	Calm	9:59	3.5	Surface	1.0	1	24.0	7.9 20.6	6.6	88.7	3.3	3.0	6.6		1
	1 1		l	1	1	1			2	24.0	7.9 20.6	6.6	88.7	3.3	2.2	0.0	4.4	4.2
	1 1		l	1	1	1	Bottom	2.5	1	24.0	7.9 21.5	6.6	88.5	5.5	6.2	6.6		
	1				1				2	24.0	7.9 21.5	6.6	88.5	5.5	5.3	1	1	

																	De	epth-averag	ged
Date	Tide	Station	Weather Condition	Sea Condition	Sampling Time	Water Depth (m)	Water Level	Sampling depth (m)	Replicate	Water Temperature ('C)	pН	Salinity (ppt)	Dissolved Oxygen (DO) (mg/L)	DO Saturation (%)	Turbidity (NTU)	Suspended Solids (SS) (mg/L)	DO (mg/L)	Turbidity	tv
13-05-2019	Mid-Ebb	TCE-C1	Fine	Moderate	9:59	8.4	Surface	1.0	1	25.8	8.1	21.7	7.7	107.0	2.4	2.9	,	(NTU)	
13-03-2017	MIG-LOD	icisci	1	Moderate	3.33	0.4	Juniec	1.0	2	25.8	8.1	21.7	7.7	107.0	2.5	23			
							Middle	4.2	1	24.6	8.1	25.8	7.2	100.1	4.7	3.8	7.5	5.4	3.4
									2	24.6	8.1	25.8	7.2	100.1	4.8	3.6		3.4	3.4
							Bottom	7.4	1	24.3	8.0	28.0	6.9	96.8	9.2	3.8	6.9		
	-	TCE-C2	Fine	Moderate	8:00	13.5	Surface	1.0	2	24.3 24.6	8.0	28.0 23.0	6.9 7.1	96.9 97.8	9.1 1.6	4.2 2.9			+
		ICE-C2	rine	Moderate	8:00	13.5	Surrace	1.0	2	24.6	8.0	23.0	7.1	97.7	1.6	24	-		
							Middle	6.8	1	24.4	7.9	25.9	6.6	92.1	1.7	2.9	6.9		
									2	24.4	7.9	25.9	6.6	92.0	1.7	2.1		1.9	2.7
							Bottom	12.5	1	24.2	7.9	27.5	6.4	89.6	2.4	3.3	6.4		
	Į								2	24.2	7.9	27.5	6.4	89.6	2.4	2.8	0.4		
		TCE-WQM1	Fine	Calm	9:18	8	Surface	1.0	1	25.4	8.1	21.1	7.5	103.4	3.6	5.2			
							Middle	4.0	2	25.4 25.3	8.1	21.1 21.2	7.5 7.6	103.4 103.6	3.6 12.6	5.3 5.6	7.5		
							Middle	4.0	2	25.3	8.1	21.2	7.6	103.5	12.6	5.6	-	7.0	5.4
							Bottom	7.0	1	25.3	8.1	21.2	7.6	104.1	4.6	5.1			
									2	25.3	8.1	21.2	7.6	104.0	4.7	5.3	7.6		
		TCE-WQM2a	Fine	Moderate	8:43	7	Surface	1.0	1	25.0	8.0	21.8	7.3	99.7	4.8	6.1			
									2	25.0	8.0	21.8	7.3	99.7	4.8	6.7	7.1		
							Middle	3.5	1	24.7	8.0	23.7	7.0	96.0	5.8	6.1		4.7	5.9
									2	24.7	8.0	23.7	7.0	95.9	5.9	6.4		1	
							Bottom	6.0	2	24.6 24.6	8.0	25.5 25.5	6.8	94.4 94.4	3.3	5.0 5.2	6.8		
	ł	TCE-WOM2b	Fine	Moderate	8:30	10.8	Surface	1.0	1	25.2	8.1	17.2	8.0	107.5	4.5	3.4		-	+
		rez-rrejitzb	1	Moderate	00	10.0	Junio	1.0	2	25.2	8.1	17.2	8.0	107.5	4.5	3.2	1		
							Middle	5.4	1	25.1	8.1	19.3	7.6	103.3	6.6	4.2	7.8		
									2	25.1	8.1	19.3	7.6	103.2	6.8	4.8		5.4	4.2
							Bottom	9.8	1	24.8	8.0	21.6	7.1	97.2	5.0	5.0	7.1		
									2	24.8	8.0	21.6	7.1	97.2	4.9	4.6	7		
		TCE-WQM3A	Fine	Calm	8:54	4	Surface	1.0	2	24.8 24.8	8.0	21.6 21.6	7.0 7.0	96.1 95.9	3.7	5.5 5.1	7.0		
							Bottom	3.0	1	24.8	8.0	22.0	6.9	94.7	17.9	19.3	_	10.7	12.5
							Dottom	3.0	2	24.8	8.0	22.0	6.9	94.7	17.6	19.3	6.9		
	t	TCE-WQM4	Fine	Calm	9:06	3.5	Surface	1.0	1	25.2	8.1	20.9	7.7	104.7	1.8	2.4			+
									2	25.2	8.1	20.9	7.7	104.7	1.9	3.0	7.7	4.8	
							Bottom	2.5	1	25.1	8.1	21.1	7.6	104.0	7.8	13.0	7.6	4.8	8.0
									2	25.1	8.1	21.1	7.6	103.9	7.8	13.6	7.0		
3-05-2019	Mid-Flood	TCE-C1	Fine	Moderate	12:05	8.6	Surface	1.0	1	26.1	8.1	23.0	8.0	113.0	2.9	5.0			
							Middle	4.3	2	26.0 25.5	8.1	23.0 25.3	8.1 7.6	112.9 107.0	2.9	4.5 4.6	7.8		
							Middle	4.3	2		8.1	25.3	7.6	106.9	2.9	4.8	-	3.1	4.5
							Bottom	7.6	1	25.2	8.1	27.4	7.1	101.0	3.4	4.1		1	
									2	25.2	8.1	27.4	7.1	101.0	3.4	3.8	7.1		
		TCE-C2	Fine	Moderate	14:15	13.2	Surface	1.0	1	25.5	8.2	21.9	8.2	113.5	3.5	5.6			T
									2	25.5	8.2	21.9	8.2	113.5	3.5	5.6	8.1		
							Middle	6.6	1	25.1	8.2	22.6	8.1	111.2	3.9	5.1	4	3.6	5.5
							Bottom	12.2	2	25.1 25.2	8.2	22.6 22.8	8.1 8.1	111.2 112.3	4.0 3.4	5.3 5.2		-	
							BOHOH	12.2	2	25.2	8.2	22.8	8.1	112.5	3.5	6.0	8.1		
	t	TCE-WQM1	Fine	Calm	12:58	8.5	Surface	1.0	1	26.9	8.2		8.6	120.7	2.6	3.9			+
									2	26.8	8.2	21.1	8.6	120.4	2.7	3.9			
				l			Middle	4.3	1	25.7	8.2	20.8	8.7	119.8	3.6	8.1	8.6	3.2	6.6
				l					2	25.7	8.2	20.8	8.7	119.5	3.8	8.1	1		0.0
				l			Bottom	7.5	2	26.5 26.5	8.2	22.5 22.5	8.1 8.1	114.4	3.1	8.1 7.6	8.1		
	-	TCE-WQM2a	Fine	Calm	13:34	7	Surface	1.0	1	26.5 25.8	8.2	22.5	8.1 8.7	114.6 119.6	3.1	7.6	-	-	+
		ICE-WQWIZE	rine	Califi	13.54	′	Surrace	1.0	2	25.8	8.3	20.9	8.7	119.6	3.5	4.2	-		
							Middle	3.5	1	25.6	8.2	21.2	8.7	120.1	3.4	4.4	8.7		
									2	25.6	8.2	21.1	8.7	119.7	3.5	4.9		3.6	4.2
							Bottom	6.0	1	25.3	8.2	22.8	8.0	110.2	3.9	3.6	8.0	1	
									2	25.3	8.2	22.8	8.0	110.4	4.0	3.6	8.0		
		TCE-WQM2b	Fine	Moderate	13:47	11.4	Surface	1.0	1	25.2	8.2	20.9	8.1	110.5	3.0	4.0	4		
				l			Middle	5.7	2	25.2 25.2	8.2 8.2	20.9 21.6	8.1 8.1	110.5 111.7	3.1 4.0	4.6 4.1	8.1		
				l			wiiddle	3.7	2	25.2	8.2		8.1	111.6	4.1	4.1	1	3.7	4.4
				l			Bottom	10.4	1	24.7	8.1	24.8	7.2	99.4	3.9	5.0	!	1	
				l	1				2	24.7	8.1	24.8	7.2	100.0	4.0	4.1	7.2	1	1
	İ	TCE-WQM3A	Fine	Calm	13:23	4.3	Surface	1.0	1	25.5	8.2	20.7	8.4	114.6	4.6	5.9	0.1	1	1
				l	1				2	25.5	8.2	20.7	8.4	114.6	4.7	6.0	8.4	5.0	7.3
				l	1		Bottom	3.3	1	25.5	8.2	21.1	8.4	114.9	5.3	8.7	8.4	3.0	1.3
									2	25.5	8.2	21.1	8.4 8.4	115.0 115.5	5.3 3.4	8.4		ļ	
	l	TCE-WQM4	Fine	Calm	13:12	3.7	Surface	1.0	1	25.4	8.2	20.8				5.1	8.4		
		TCE-WQM4	Fine	Calm	13:12	3.7	Surface	2.7	2	25.4 25.4 25.6	8.2	20.8 20.8 21.4	8.4 8.4 8.6	115.5 115.5 118.7	3.4 3.2	5.1 5.4 4.6	8.4	3.3	5.0

Date	Tide	Station	Weather Condition	Sea Condition	Sampling Time	Water Depth (m)	Water Level	Sampling depth (m)	Replicate	Water Temperature (°C)	pН	Salinity (ppt)	Dissolved Oxygen (DO) (mg/L)	DO Saturation (%)	Turbidity (NTU)	Suspended Solids (SS) (mg/L)		pth-average Turbidity (NTU)	y ee (//)
15-05-2019	Mid-Ebb	TCE-C1	Fine	Moderate	12:06	8.7	Surface	1.0	1	26.5	8.4	20.9	10.1	141.7	3.6	11.4		(.410)	_
									2	26.5	8.4	20.9	10.1	141.5	3.6	11.8	8.8		
							Middle	4.4	1	25.6	8.1	25.4	7.5	106.5	5.2	12.3	•••	6.0	11.9
									2	25.6	8.1	25.4	7.5	106.4	5.2	12.6			11.7
							Bottom	7.7	1	26.8	8.1	26.8	7.2	105.0	9.2	11.2	7.2		
		TCE-C2		Moderate	9:45	13.4		1.0	2	26.8 25.8	8.1	26.8 22.4	7.2 8.9	105.0 123.7	9.2 4.4	11.8			
		TCE-C2	Fine	Moderate	9:45	13.4	Surface	1.0	2	25.8	8.2	22.4	8.8	123.7	4.4	9.2 9.6	4		
							Middle	6.7	1	25.1	0.2	25.8	7.3	102.7	5.7	10.7	8.1		
							Middle	6.7	2	25.1	8.1	25.8	7.3	102.6	5.7	10.6	+	5.1	9.8
							Bottom	12.4	1	25.1	81	27.1	7.1	100.7	5.2	9.0	-	4	
							BOHOH	12.4	2	25.1	8.1	27.1	7.1	100.7	5.3	95	7.1		
		TCE-WQM1	Fine	Calm	11:09	8.5	Surface	1.0	1	26.1	8.2	21.1	8.5	118.1	10.5	18.9			+
									2	26.1	8.2		8.5	118.1	10.5	20.0	1		
							Middle	4.3	1	26.5	83	20.9	8.5	119.2	98	17.7	8.5		
									2	26.5	8.3	20.8	8.5	119.0	10.0	18.6	1	10.6	18.5
							Bottom	7.5	1	26.4	8.3	21.2	8.5	119.1	11.3	18.0		1	
									2	26.4	8.3	21.3	8.5	119.2	11.4	17.5	8.5		
		TCE-WQM2a	Fine	Moderate	10:33	7.0	Surface	1.0	1	26.3	8.3	21.3	9.4	131.6	4.6	11.1			+
									2	26.3	8.3	21.3	9.4	131.6	4.6	11.5	1		
							Middle	3.5	1	26.1	8.3	22.2	8.8	123.5	6.1	12.7	9.1		
									2	26.1	8.3	22.2	8.8	123.5	6.1	12.0	1	5.4	11.8
							Bottom	6.0	1	26.3	8.3	22.2	8.7	121.6	5.4	11.6	8.7	1	
									2	26.3	8.3	22.2	8.7	121.5	5.5	11.6	8.7		
		TCE-WQM2b	Fine	Moderate	10:20	11.0	Surface	1.0	1	26.4	8.3	16.2	9.3	126.6	3.9	9.3			
									2	26.4	8.3	16.2	9.3	126.5	3.9	8.3	8.6		
							Middle	5.5	1	25.9	8.2	20.2	7.9	108.9	4.6	11.9	8.0	4.7	10.8
									2	25.9	8.2	20.2	7.9	108.7	4.6	11.6		4.7	10.8
							Bottom	10.0	1	25.7	8.2	21.1	7.8	107.5	5.6	11.4	7.8		
									2	25.7	8.2	21.1	7.8	107.5	5.6	12.4	7.0		
		TCE-WQM3A	Fine	Calm	10:46	4.2	Surface	1.0	1	26.0	8.2	21.7	8.2	114.8	7.1	12.0	8.2		
									2	26.0	8.2	21.7	8.2	114.7	7.1	11.0	0.1	8.1	13.1
							Bottom	3.2	1	26.1	8.2	22.6	7.8	108.7	9.0	14.1	7.8	0.1	13.1
									2	26.1	8.2	22.6	7.8	108.9	9.1	15.1	7.0		
		TCE-WQM4	Fine	Calm	10:58	3.9	Surface	1.0	1	26.9	8.4	20.8	10.3	145.2	3.1	15.8	10.3		
									2	26.9	8.4	20.8	10.3	145.2	3.0	15.0		4.6	14.6
							Bottom	2.9	1	26.6	8.4	21.5	9.8	137.8	6.1	13.4	9.8		
									2	26.6	8.4	21.5	9.8	137.7	6.2	14.3			
15-05-2019	Mid-Flood	TCE-C1	Fine	Moderate	14:41	8.7	Surface	1.0	1	26.7	8.3	14.6	9.1	123.0	2.7	11.3	4		
									2	26.7	8.3	14.5	9.1	123.0	2.8	11.1	9.3		
							Middle	4.4	2	26.4	8.3	19.6	9.5	131.1	3.7	12.4		4.3	12.2
							D	7.7	1	26.4 25.9	8.3	19.6	9.4	130.9	3.7	12.2		4	
							Bottom	7.7		25.9 25.9	8.2	23.8 23.8	8.4 8.4	118.3 118.3	6.4	13.5 12.7	8.4		
		TCE-C2	Fine	Moderate	16:44	13.2		1.0	2	25.9 25.8	8.2	23.8	8.4 8.8	118.3 122.9	4.3	9.3			
		TCE-C2	rine	Moderate	16044	13.2	Surface	1.0	2	25.8 25.8	8.2	22.7	8.8	122.7	4.3 5.0	10.1	4		
							Middle	6.6	1	25.3	8.2	25.1	8.0	111.5	4.1	9.0	8.4		
							Middle	6.6	2	25.3	8.2	25.1	8.0	111.4	4.2	9.4	+	5.1	10.6
							Bottom	12.2	1	25.9	8.2	25.2	8.0	112.8	6.6	13.2	+	1	
							ionom	14.4	2	25.9	8.2	25.2	8.0	112.9	6.5	12.3	8.0		
		TCE-WQM1	Fine	Calm	15:27	8.3	Surface	1.0	1	27.4	84	19.7	10.4	147.0	5.5	12.5			+
		rea-monn	1	Cann	10.27	0.5	Surnice	1.0	2	27.3	8.4	19.7	10.4	146.9	5.6	12.0	+		
		l		l	1	1	Middle	4.2	1	27.1	8.4	20.6	10.2	144.3	5.9	11.4	10.3	1	1 '
	1	l		l	l	1			2	27.1	8.4	20.6	10.2	144.2	6.0	11.9	1	6.2	12.3
		l		l	l		Bottom	7.3	1	27.1	8.4	21.1	10.0	140.9	7.2	13.3	l	1	
		l		l	1	1			2	27.1	8.4	21.1	10.0	140.9	7.2	12.5	10.0	1	1 '
		TCE-WQM2a	Fine	Moderate	16:01	7.7	Surface	1.0	1	26.7	8.4	20.8	10.3	144.9	4.4	13.4			-
									2	26.7	8.4	20.8	10.3	144.9	4.4	13.1			
		l		l	1	1	Middle	3.9	1	26.5	8.4	21.1	9.9	139.2	6.0	13.3	10.1		
									2	26.5	8.4	21.1	9.9	138.8	6.0	12.9	1	6.6	14.4
							Bottom	6.7	1	25.7	8.3	23.3	8.2	114.6	9.4	16.8		1	
									2	25.7	8.3	23.3	8.2	114.8	9.4	17.1	8.2		
		TCE-WQM2b	Fine	Moderate	16:12	11.5	Surface	1.0	1	26.2	8.3	21.4	9.6	134.4	3.7	9.3			1
		l		l	l	1			2	26.2	8.3	21.4	9.6	134.3	3.8	9.4	9.2	1	1 '
		l		l	1	1	Middle	5.8	1	26.0	8.3	22.0	8.8	123.3	6.2	13.7	9.2	8.1	15.2
		l		l	1	1			2	26.0	8.3	22.0	8.8	123.0	6.3	13.3		8.1	15.2
		l		l	l	1	Bottom	10.5	1	25.7	8.3	23.7	8.1	114.0	14.4	22.6	8.1	1	1 '
									2	25.7	8.3	23.7	8.2	114.3	14.4	22.7	9.1	Ш_	
		TCE-WQM3A	Fine	Calm	15:50	4.7	Surface	1.0	1	26.9	8.5	20.9	10.3	145.2	4.7	13.3	10.3		
		l		l	1	1			2	26.9	8.5	20.9	10.3	145.2	4.7	12.4	10.5	5.4	14.8
	1	l		l	l	1	Bottom	3.7	1	26.3	8.4	21.4	10.0	139.7	6.1	17.0	10.0		14.0
		ļ							2	26.3	8.4	21.4	10.0	139.8	6.1	16.4	10.0		
		TCE-WQM4	Fine	Calm	15:39	4.4	Surface	1.0	1	26.6	8.4	20.8	9.9	138.9	6.1	14.6	9.9		
		l		l	1	1			2	26.5	8.4	20.8	9.9	138.9	6.1	16.3	~~	8.1	18.2
	1	l		l	l	1	Bottom	3.4	1	26.5 26.5	8.4	21.1 21.1	9.6 9.6	134.9 134.9	9.9 10.1	20.9 20.8	9.6	0.4	417.4
									2		8.4								

											_						De	pth-averag	red
Date	Tide	Station	Weather Condition	Sea Condition	Sampling Time	Water Depth (m)	Water Level	Sampling depth (m)	Replicate	Water Temperature ('C)	pН	Salinity (ppt)	Dissolved Oxygen (DO) (mg/L)	DO Saturation (%)	Turbidity (NTU)	Suspended Solids (SS) (mg/L)	DO (mg/L)	Turbidity	v
17-05-2019	Mid-Ebb	TCE-C1	Sunny	Moderate	13:43	8.7	Surface	1.0	1	27.2	8.1	19.5	7.4	103.6	2.6	2.9	((NTU)	(g)
17-03-2017	MIG-LUU	reixer	Juniy	Moderate	13343	0.7	Junior		2	27.2	8.1	19.5	7.4	103.6	3.1	3.3	1		
							Middle	4.4	1	28.0	8.1	19.7	7.3	104.3	4.6	4.9	7.3	3.6	3.9
									2	28.0	8.1	19.7	7.3	104.3	4.8	4.5		3.0	3.9
							Bottom	7.7	2	27.0	8.1	20.7	7.2	102.0	3.2	3.8	7.2		
		TCE-C2	Sunny	Moderate	11:30	13.4	Surface	1.0	1	27.0 26.9	8.1	20.7	7.2 7.3	101.9 103.0	3.2 2.9	4.2 4.1			+
		ICE-C2	Sunny	Noderate	11.50	13.4	Surface	1.0	2	26.9	8.1	20.7	7.3	103.0	2.7	3.6	+		
							Middle	6.7	1	26.5	8.1	21.3	7.3	102.6	2.6	3.4	7.3	2.9	3.5
									2	26.5	8.1	21.3	7.3	102.6	2.8	3.0	1	2.9	3.5
							Bottom	12.4	1	26.5	8.0	21.5	7.3	102.7	3.2	3.9	7.3		
		TCE-WQM1		Calm	12:59	8.5	Surface	1.0	2	26.5 27.3	8.0	21.5 18.1	73 73	102.7 102.3	3.3 4.7	3.0			+
		TCE-WQMI	Sunny	Caim	1239	8.5	Surrace	1.0	2	27.3	8.1	18.1	7.3	102.3	4.9	4.4			
							Middle	4.3	1	27.0	8.1	18.8	7.3	101.7	5.5	7.2	7.3		
									2	27.0	8.1	18.8	7.3	101.7	5.7	7.7		6.5	7.2
							Bottom	7.5	1	27.0	8.2	20.9	7.3	103.3	9.0	9.1	7.3	1	
									2	27.0	8.2	20.9	7.3	103.3	9.0	9.9	7.3		
		TCE-WQM2a	Sunny	Moderate	12:21	7.0	Surface	1.0	2	27.0 27.0	8.1	21.6	7.2 7.2	102.6	3.5 3.5	4.5			
							Middle	3.5	1	27.0	8.1	21.6	7.2	102.6 103.3	4.3	4.8 5.5	7.3		
							Milduc	3.5	2	27.0	8.1	21.7	7.3	103.3	4.4	5.3		4.3	5.4
							Bottom	6.0	1	27.0	8.1	21.9	7.3	103.4	5.2	6.5	7.3	1	
									2	27.0	8.1	21.9	7.3	103.3	5.2	5.8	7.3		
		TCE-WQM2b	Sunny	Moderate	12:08	11.0	Surface	1.0	1	26.7	8.1	19.7	7.2	100.5	2.5	3.6			
							Middle		2	26.7	8.1	19.7	7.2 7.2	100.5 100.5	2.7	3.9 3.8	7.2		
							Middle	5.5	2	26.7 26.6	8.1	19.8 19.8	7.2	100.5	3.5	3.8	-	3.1	3.9
							Bottom	10.0	1	26.8	8.1	19.9	7.2	101.3	3.3	4.3		1	
									2	26.8	8.1	19.9	7.3	101.3	3.3	4.2	7.2		
		TCE-WQM3A	Sunny	Calm	12:34	4.2	Surface	1.0	1	27.0	8.2	21.1	7.4	103.9	5.0	6.3	7.4		1
									2	27.0	8.2	21.1	7.4	104.0	5.0	6.7	7.4	6.2	8.2
							Bottom	3.2	1 2	26.9	8.2	21.2	7.4	104.7	7.3	9.7	7.4	_	_
		TCE-WQM4	Sunny	Calm	12:46	3.9	Surface	1.0	1	26.9 27.2	8.1	21.2 19.9	7.4 7.3	104.7 103.2	7.3 4.8	9.9			+
		TCE-WQM4	Sunny	Caim	12.40	3.9	Surface	1.0	2	27.2	8.1	19.9	7.3	103.2	4.8	9.1	7.3		
							Bottom	2.9	1	27.3	8.2	20.4	7.4	104.5	8.6	10.7	7.4	6.7	10.2
									2	27.3	8.2	20.4	7.4	104.5	8.7	11.2	7.4		
17-05-2019	Mid-Flood	TCE-C1	Sunny	Moderate	16:40	8.5	Surface	1.0	1	27.4	8.1	19.9	7.2	102.0	2.7	5.3			T
							Middle		2	27.4	8.1	19.9	7.2	102.0	2.7	4.6	7.2		
							Middle	4.3	2	27.5 27.5	8.1	19.9 19.9	7.2 7.2	102.3	2.8	4.7		2.8	4.7
							Bottom	7.5	1	27.6	8.1	20.2	7.2	103.1	2.8	4.6		1	
									2	27.6	8.1	20.2	7.3	103.0	2.7	4.9	7.3		
		TCE-C2	Sunny	Moderate	18:44	13.1	Surface	1.0	1	26.2	8.1	22.8	7.0	98.6	2.7	2.8			
									2	26.2	8.1	22.8	7.0	98.6	2.8	3.0	7.0		
							Middle	6.6	1 2	26.0	8.1	23.5	7.0	97.8 97.7	3.5	5.9 5.9		3.6	4.8
							Bottom	12.1	1	26.0 25.6	8.1	23.5 26.2	7.0 6.7	95.5	3.6	5.7		1	
							DOMONI	12.1	2	25.6	8.1	26.2	6.7	95.4	4.6	5.4	6.7		
		TCE-WQM1	Sunny	Calm	17:22	8.2	Surface	1.0	1	27.8	8.1	20.6	7.3	103.6	7.1	9.5			1
									2	27.8	8.1	20.6	7.3	103.7	7.0	9.4	7.3		
							Middle	4.1	1	27.4	8.1	20.8	7.3	103.5	7.8	11.3	1	7.7	10.5
							D	7.0	2	27.4	8.1	20.8	7.3	103.5	7.9	10.8		4	
		1	1	1	1	1	Bottom	7.2	1 2	27.6 27.6	8.1	20.9	73 73	103.4	8.4	11.4	7.3	1	1
		TCE-WQM2a	Sunny	Moderate	18:00	7.4	Surface	1.0	1	27.3	8.1	21.1	7.3	103.0	5.9	5.6			+
					1				2	27.3	8.1	21.1	7.3	103.0	5.9	5.7	7.2	1	1
							Middle	3.7	1	26.8	8.1	21.2	7.2	101.8	5.7	5.2	/-2	6.3	6.2
									2	26.8	8.1	21.2	7.2	101.8	6.3	5.4			
		1	1	1	1	1	Bottom	6.4	1 2	26.5 26.5	8.1	21.6 21.6	7.0 7.0	98.4 98.4	6.8 6.8	7.1 8.0	7.0	1	1
		TCE-WQM2b	Sunny	Moderate	18:10	11.3	Surface	1.0	1	26.5 26.5	8.1	21.6	7.0 7.1	98.4 99.9	6.8 2.5	3.4	 	-	+
			,			1			2	26.5	8.1	21.2	7.1	99.9	2.6	3.7	1	1	1
		1	1	1	1	1	Middle	5.7	1	26.5	8.1	21.2	7.1	99.9	2.7	3.8	7.1	2.8	3.8
									2	26.5	8.1	21.2	7.1	99.8	2.7	4.0		28	3.8
		1	1	1	1	1	Bottom	10.3	1	26.7	8.1	21.4	7.1	99.2	3.3	4.3	7.0	1	1
		TCE-WQM3A	Sunny	Calm	17:48	4.5	Surface	1.0	2	26.7 27.4	8.1	21.4 21.1	7.0 7.5	99.0 106.3	3.3 2.6	3.7 4.9		-	+
		rce-wQM3A	Sunny	Caim	17:48	4.0	Surrace	1.0	2	27.4	8.2	21.1	7.5 7.5	106.3	2.6	4.9 5.2	7.5	1	1
		1	1	1	1	1	Bottom	3.5	1	27.2	8.2	21.1	7.5	106.1	5.4	5.8	+	4.0	5.3
		1	1	1	1	1			2	27.2	8.2	21.2	7.5	106.0	5.5	5.2	7.5	1	1
		TCE-WQM4	Sunny	Calm	17:36	4.2	Surface	1.0	1	27.5	8.1	21.2	73	103.9	11.4	18.4	7.3		
		1	1	1	1	1			2	27.5	8.1	21.2	7.3	103.9	11.4	19.0		13.7	21.3
		1	1	1	1	1	Bottom	3.2	1	27.4	8.1	21.4	7.3	103.6	16.0	23.7	7.3		
				1	1	1		1	2	27.4	8.1	21.4	7.3	103.5	16.1	24.2	1	1	1

																	Depth-averaged	_
Date Tide	Station	Weather Condition	Sea Condition	Sampling Time	Water Depth (m)	Water Level	Sampling depth (m)	Replicate	Water Temperature ('C)	pH S	ialinity (ppt)	Dissolved Oxygen (DO) (mg/L)	DO Saturation (%)	Turbidity (NTU)	Suspended Solids (SS) (mg/L)	DO (mg/L)		SS (mg/
05-2019 Mid-Eb	b TCE-C1	Cloudy	Moderate	12:13	7.7	Surface	1.0	1		8.1	19.9	7.0	103.2	2.1	2.6			_
								2		8.1	19.9	7.0	103.2 102.0	2.1	1.8	7.0		
						Middle	3.9	2		8.1	21.1 21.1	7.0 6.9	102.0 101.8	2.3 2.3	2.6 2.9	-	2.9	3.4
						Bottom	6.7	1		8.1	25.8	6.6	98.9	43	5.6	_	-	
								2		8.1	25.8	6.6	99.0	4.3	5.1	6.6		
	TCE-C2	Cloudy	Moderate	14:08	12.8	Surface	1.0	1		8.1	21.1	7.3	103.6	2.0	23			1
								2		8.1	21.1	7.3	103.7	2.0	2.4	7.3		
						Middle	6.4	1 2		8.1	21.1	7.3 7.3	104.2	2.0	2.6 2.2		2.0	2.3
						Bottom	11.8	1		8.2	21.1	7.4	104.2	1.9	1.9	_	-	
								2		8.2	21.2	7.4	105.7	1.9	2.4	7.4		
	TCE-WQM1	Cloudy	Calm	13:01	9.0	Surface	1.0	1	28.1	8.1	20.8	7.2	103.3	2.4	3.7			1
								2		8.1	20.8	7.2	103.3	2.3	4.6	7.2		
						Middle	4.5	1		8.1	20.8	7.2	103.8	2.5	4.0		2.5	4.2
						Bottom	8.0	2		8.1	20.8 21.6	7.2 7.2	103.8 106.1	2.5 2.6	4.3 4.6	_		
						poesons	8.0	2		8.2	21.7	7.2	106.2	2.6	4.0	7.2		
	TCE-WQM2a	Cloudy	Moderate	13:35	7.1	Surface	1.0	1	27.8	8.2	21.6	7.4	106.4	2.1	3.8			+-
								2		8.2	21.6	7.4	106.4	2.1	2.8	7.4		
						Middle	3.6	1		8.2	22.1	7.4	105.7	2.5	3.9		2.4	3.5
								2		8.2	22.1	7.4	105.7	2.6	2.9			-
						Bottom	6.1	1 2	27.8 27.8	8.2	22.3 22.3	7.4 7.4	105.9	2.6 2.5	3.4 4.4	7.4		
	TCE-WQM26	Cloudy	Moderate	13:47	10.5	Surface	1.0	1	27.8	81	20.3	7.3	104.3	2.1	3.2			+
	TCD-TTQ/IIZD	Cionay	AND CARLES OF	1,040	10.0	Junace	1.0	2		8.1	20.3	73	104.1	2.3	3.1	-		
						Middle	5.3	1	27.7	8.1	20.8	7.2	102.9	3.7	4.1	7.3	4.7	5.
								2		8.1	20.8	7.2	102.7	3.7	4.5		4.7	3.
						Bottom	9.5	1		8.1	21.4	7.1	102.3	8.2	7.8	7.1	1	
								2		8.1	21.4	7.1	102.3	8.2	8.8			_
	TCE-WQM3A	Cloudy	Calm	13:24	3.9	Surface	1.0	1 2	28.0 28.0	8.1	21.2 21.2	7.4 7.4	106.3 106.2	3.6 3.6	5.0 5.4	7.4		
						Bottom	2.9	1		81	21.6	7.2	104.2	8.1	9.3		5.9	
						10000011	2.7	2		8.1	21.6	7.3	104.3	8.2	9.2	7.2		
	TCE-WQM4	Cloudy	Calm	13:12	3.2	Surface	1.0	1		8.2	21.3	7.4	107.1	4.8	7.4			+-
								2		8.2	21.3	7.4	107.1	4.8	7.6	7.4	3.6	5
						Bottom	2.2	- 1		8.2	21.4	7.4	109.2	2.4	3.3	7.4	3.0	
								2		8.2	21.4	7.4	109.2	2.4	2.3	7.4		
-2019 Mid-Floo	ed TCE-C1	Cloudy	Moderate	8:34	7.8	Surface	1.0	2		8.0	18.6	6.9	96.4 96.4	2.0	28 23	_		
						Middle	3.9	1		8.0	19.9	6.8	94.9	3.4	49	6.8		
						MINNIN	3.9	2		8.0	19.9	6.8	94.9	3.4	42	-	4.5	5
						Bottom	6.8	1	26.5	8.0	23.8	6.5	92.6	8.2	10.2	6.5	1	
								2	26.5	8.0	23.8	6.5	92.6	8.2	11.2	0.5		
	TCE-C2	Cloudy	Moderate	6:38	13.4	Surface	1.0	1	27.1	7.8	21.1	6.8	96.8	1.5	2.0			
						Middle	6.7	2	27.1 27.0	7.8	21.1	6.8	96.8 96.5	1.5	3.0 3.8	6.8		
						Middle	6.7	2		7.7	21.5	6.8	96.5	1.9	2.8	_	1.7	- 1
						Bottom	12.4	1	26.9	7.7	22.5	6.7	95.8	1.7	42	+	-	
								2		7.7	22.5	6.7	95.8	1.7	3.7	6.7		
	TCE-WQM1	Cloudy	Calm	7:48	9.6	Surface	1.0	1	27.6	8.1	21.1	7.0	99.6	2.8	5.0			-
								2	27.6	8.1	21.1	7.0	99.6	2.8	4.4	7.0		
						Middle	4.8	1		8.1	21.2	7.0	99.8	3.6	5.6		3.7	5
						Bottom	8.6	2		8.1	21.2 21.2	7.0 7.0	99.8 99.7	3.6 4.7	4.5 5.8		4	
						Bottom	8.6	2		8.0	21.2	7.0	99.7	4.7	4.8	7.0		
	TCE-WQM2a	Cloudy	Moderate	7:14	7.2	Surface	1.0	1		8.0	20.2	7.0	98.4	1.0	15	+		+
						020.000		2	27.4	8.0	20.2	7.0	98.4	1.0	13	-		
						Middle	3.6	1		8.0	21.4	6.8	96.8	2.2	2.9	6.9	1.8	
								2		8.0	21.4	6.8	96.8	2.2	3.6		*.0	
						Bottom	6.2	1		8.0	21.9	6.8	96.2	2.3	1.5	6.8		
	TCE-WQM26	Cloudy	Moderate	7:01	10.7	Surface	1.0	2		8.0	21.9 21.0	6.8	96.2 96.5	2.3 2.5	2.5 1.4			+
	TCE-WQM28	Cloudy	Nooderane	7301	10.7	Surrace	1.0	2		8.0	21.0	6.8	96.5	2.7	2.1	-		
						Middle	5.4	î	27.1	8.0	21.5	6.8	96.3	3.7	3.4	6.8		
	1	1	l	1	l			2	27.1	8.0	21.5	6.8	96.3	3.7	4.4	7	3.5	
1	1	1	l	1	l	Bottom	9.7	1	27.1	8.0	21.7	6.8	96.0	4.1	4.2	6.8	7	1
			1	1				2		8.0	21.7	6.8	%.0	4.1	5.0	0.8	1	1_
	TCE-WQM3A	Cloudy	Calm	7:26	4.1	Surface	1.0	1		8.0	20.5	6.9	98.0	1.6	2.8	6.9	1	1 -
1	1	1	l	1	l	Bottom	3.1	2	27.3 27.4	8.0	20.5	6.9	98.0 98.2	1.6 4.1	1.8 4.7		2.8	
	1	1	l	l	l	poetom	3.1	2		8.0	20.7	6.9	98.2 98.2	4.1	4.1	6.9		
	TCE-WQM4	Cloudy	Calm	7:37	3.3	Surface	1.0	1		8.0	20.2	7.0	99.2	1.1	1.4	+	1	+
		,	1	1				2	27.4	8.0	20.2	7.0	99.2	1.1	2.4	7.0	1	1 .
		1	1	1	1	Bottom	2.3	- 1	27.3	8.0	20.9	6.9	98.2	3.3	3.8		2.2	- 2
								2		8.0	20.9	6.9	98.2	3.3	4.0	6.9		

Date	Tide	Station	Weather Condition	Sea Condition	Sampling Time	Water Depth (m)	Water Level	Sampling depth (m)	Replicate	Water Temperature (°C)	pН	Salinity (ppt)	Dissolved Oxygen (DO) (mg/L)	DO Saturation (%)	Turbidity (NTU)	Suspended Solids (SS) (mg/L)		Turbidity (NTU)	
22-05-2019	Mid-Ebb	TCE-C1	Fine	Moderate	13:32	9.1	Surface	1.0	1	28.1	7.8	23.8	6.9	100.5	2.0	3.2		(1410)	
									2	28.2	7.8	23.8	6.9	100.6	2.0	3.4	6.9		
							Middle	4.6	1	28.6	7.8	23.7	6.9	101.9	1.8	3.4		1.9	3.3
									2	28.6	7.8	23.7	6.9	101.9	1.8	3.7			
							Bottom	8.1	1	26.6	7.8	26.0	6.9	99.0	1.9	3.0	6.9		
		TCE-C2	Fine	Moderate	15:29	13.7	Surface	1.0	2	26.7 27.0	8.1	26.0 22.1	6.9 7.5	99.0 106.9	1.9 1.4	3.2 2.1	_	-	_
		ICE-C2	Fine	Moderate	15:29	13.7	Surrace	1.0	2	27.0	8.1	22.1	7.5	106.9	1.4	22	-		
							Middle	6.9	1	26.2	8.1	24.3	6.8	96.1	4.2	2.8	7.2		
							Mildie	0.7	2	26.2	8.1	24.3	6.8	96.1	4.2	2.4	1	7.7	3.1
							Bottom	12.7	1	26.0	81	25.5	6.6	93.1	16.6	4.7		1	
							Lenen		2	26.0	8.0	25.5	6.5	93.1	18.2	4.3	6.5		
		TCE-WQM1	Fine	Calm	14:16	9.6	Surface	1.0	1	26.1	7.9	24.3	6.7	94.9	3.0	6.1			
		-							2	26.1	7.9	24.3	6.7	94.9	3.0	7.1	1		
							Middle	4.8	1	26.0	7.9	24.4	6.6	93.3	4.7	6.3	6.6	5.5	6.5
									2	26.0	7.9	24.4	6.6	93.4	4.6	6.4		3.3	0.5
							Bottom	8.6	1	25.9	7.9	24.8	6.3	89.7	8.7	6.4	6.3		
									2	25.9	7.9	24.8	6.3	89.7	8.7	6.9	0.3		
		TCE-WQM2a	Fine	Moderate	14:52	8.1	Surface	1.0	1	26.4	8.1	24.6	7.9	112.3	2.0	6.0			
									2	26.4	8.1	24.6	7.9	112.3	2.0	5.0	7.8		
							Middle	4.1	1	26.2	8.1	24.9	7.7	109.7	2.3	4.5		2.2	4.6
							_		2	26.2	8.1	24.9	7.7	109.5	2.3	4.9			
							Bottom	7.1	1	25.8	8.0	26.3	6.7	95.8	2.5	3.9	6.7		
		THE THEORY	W1		45.07	11.8		4.0	2	25.8	8.0	26.4	6.7	95.9 98.7	2.3 3.9	3.5			
		TCE-WQM2b	Fine	Moderate	15:06	11.8	Surface	1.0	1	26.3	8.0	24.2 24.2	7.0	98.7 98.5	3.9	3.6	4		
							Middle	5.9	2	26.2	8.0	24.2	6.6	94.3	7.4	7.7	6.8		
							Middle	3.9	2	26.2	8.0	24.5	6.6	94.3	7.6	4.2	4	9.4	8.7
							Bottom	10.8	1	26.2	8.0	24.6	6.6	93.9	16.7	17.2			
							ionom	10.0	2	26.2	8.0	24.6	6.6	93.9	16.9	16.1	6.6		
		TCE-WQM3A	Fine	Calm	14:41	3.6	Surface	1.0	1	26.6	8.1	23.2	7.8	110.1	2.7	5.0			
		TCL-HQHDIT	****	Cann	14.41	3.0	Junice	1.0	2	26.6	81	23.2	7.8	109.9	2.7	6.0	7.8		
							Bottom	2.6	1	26.6	81	23.2	7.7	109.7	3.2	4.5		2.9	5.1
							Lenen		2	26.6	8.1	23.2	7.7	109.7	3.2	4.8	7.7		
		TCE-WQM4	Fine	Calm	14:29	4.3	Surface	1.0	1	26.8	8.1	22.9	7.9	112.3	1.8	4.4			
									2	26.8	8.1	22.9	7.9	112.4	1.8	3.8	7.9		
							Bottom	3.3	1	26.4	8.1	23.5	8.0	113.6	3.3	4.1	8.0	2.6	4.4
									2	26.4	8.0	23.5	8.0	113.5	3.3	5.1	8.0		
22-05-2019	Mid-Flood	TCE-C1	Fine	Moderate	9:37	8.8	Surface	1.0	1	26.2	8.1	22.5	6.7	94.8	2.2	4.1			
									2	26.2	8.1	22.5	6.7	94.8	2.2	5.1	6.7		
							Middle	4.4	1	26.5	8.1	23.2	6.7	95.2	2.7	3.8	6.7	2.6	4.5
									2	26.5	8.1	23.2	6.7	95.2	2.7	4.5		2.0	*
							Bottom	7.8	1	26.4	8.1	23.6	6.7	95.0	2.9	5.0	6.7		
									2	26.4	8.1	23.6	6.7	95.1	2.8	4.4			
		TCE-C2	Fine	Moderate	7:40	13.6	Surface	1.0	1	26.1	8.0	22.0	6.8	95.5	1.7	3.5	4		
							Middle		2	26.1 26.0	8.0	22.0 21.6	6.8	95.5 95.8	1.7	2.6 3.2	6.9		
							Middle	6.8	2	26.0 26.0	8.0	21.6	6.9	95.8 95.8	1.6 1.6	3.2 2.5	4	1.8	2.9
							Bottom	12.6	1	26.0	8.0	22.7	6.8	94.8	2.0	2.4		4	
							ionom	12.0	2	26.1	8.0	22.7	68	94.8	19	2.9	6.8		
		TCE-WQM1	Fine	Calm	8:49	7.7	Surface	1.0	1	26.3	8.1	22.6	7.1	99.7	1.9	2.5			
		rea-regim	****	Cann	0.45	*.*	Surnice	1.0	2	26.3	81	22.6	7.1	99.7	1.9	2.9	+		
		1		1	1		Middle	3.9	1	26.3	8.1	22.6	7.1	99.6	2.0	2.6	7.1		1 .
		1		1	1				2	26.3	8.1	22.6	7.1	99.5	2.0	2.5	1	2.0	3.1
		1	l	1	1	1	Bottom	6.7	1	26.4	8.1	22.6	7.0	99.0	2.0	4.2	7.0	1	1
									2	26.4	8.1	22.6	7.0	99.0	2.0	3.8	7.0		
		TCE-WQM2a	Fine	Moderate	8:16	7.9	Surface	1.0	1	26.2	8.1	22.6	7.0	98.6	1.6	3.0			
									2	26.2	8.1		7.0	98.6	1.6	3.3	7.0		
		1		1	1		Middle	4.0	1	26.1	8.1	22.6	7.0	98.7	1.6	3.3		1.9	2.9
		1	1	1	1	1			2	26.1	8.1	22.6	7.0	98.8	1.6	3.1			
		1	1	1	1	1	Bottom	6.9	1	26.2	8.1	22.7	7.1	99.3	2.4	2.3	7.1		
									2	26.2	8.1	22.7	7.1	99.3	2.4	2.6			1
		TCE-WQM2b	Fine	Moderate	8:04	12.1	Surface	1.0	1	26.3	8.0	23.5	6.6	92.9	1.8	3.2	4		1
		1	l	1	1	1	L		2	26.3	8.0	23.5	6.6	92.9	1.8	3.1	6.6		1
		1	1	1	1	1	Middle	6.1	1	26.2	8.0	23.4	6.6	92.9	1.9	3.4	4	1.9	3.3
		1	1	1	1	1	h	***	2	26.2	8.0	23.4	6.6	92.9	1.9	3.6	-	4	
		1	l	1	1	1	Bottom	11.1	1	26.3	8.1	23.9	6.5	92.6	2.0	3.1	6.5		1
		THESE MARCH CO.			0.00			4.0	2	26.3		23.9	6.5	92.6	2.0	3.3		-	-
		TCE-WQM3A	Fine	Calm	8:27	4.1	Surface	1.0	2	26.3 26.3	8.1	22.9 22.9	7.0 7.0	98.5 98.5	1.8 1.9	3.3 3.7	7.0		
		1		1	1		Bottom	2.1	1	26.3 26.2	8.1	23.0	7.0	98.5 98.6	1.9	3.7	-	2.0	3.2
		1	1	1	1	1	nottom	3.1	2	26.2	8.1	23.0	7.0	98.6 98.7	2.2	2.9	7.0		
		TCE-WQM4	Fine	Calm	8:37	3.2	Surface	1.0	1	26.2 26.1	8.1	23.0	7.0 6.9	98.7 97.7	1.6	2.8	-	 	-
		. CE-WQM4	rine	Cann	0:37	3.2	Surrace	1.0	2	26.1	8.1	23.1	6.9	97.7	1.6	2.1	6.9		
		1	1	1	1	1	Bottom	2.2	1	26.2	81	23.1	7.0	98.2	2.0	3.6		1.8	2.7
		1	l	1	1	1	- commit		2	26.2	8.1	23.1	7.0	98.2	2.1	2.9	7.0		
				1	1	1	1			40.4	10.1	407.4	1	74.4			1	1	

Date	Tide	Station	Weather Condition	Sea Condition	Sampling Time	Water Depth (m)	Water Level	Sampling depth (m)	Replicate	Water Temperature ('C)		Salinity (ppt)	Dissolved Oxygen (DO) (mg/L)	DO Saturation (%)	Turbidity (NTU)	Suspended Solids (SS) (mg/L)		Depth-averaged	
						water Depth (m)					per						DO (mg/L)	Turbidity (NTU)) SS (mg/I
24-05-2019	Mid-Ebb	TCE-C1	Cloudy	Moderate	14:55	8.9	Surface	1.0	1 2	26.4 26.4	7.8	25.7 25.7	7.0 7.0	100.3	8.3 8.4	23 24			T
							Middle	4.5	1	25.8	7.8	29.0	6.1	88.4	10.6	2.1	6.5	11.2	
									2	25.8	7.8	29.0	6.1	88.3	10.7	2.4		11.2	2.5
							Bottom	7.9	1 2	25.7 25.7	7.8	29.6 29.6	5.9 5.9	85.9 85.9	14.5 14.7	2.8	5.9		
	1	TCE-C2	Cloudy	Moderate	16:55	14.8	Surface	1.0	1	26.5	7.9	24.6	6.9	98.3	7.8	15			+
									2		7.9	24.6	6.9	98.3	7.8	1.9	6.6		
							Middle	7.4	1 2		7.8	26.3	63	90.2	9.3 9.4	17	-	9.1	1.9
							Bottom	13.8	1	25.4	7.8	30.4	5.8	83.4	10.1	2.1	5.8		
		TCE-WQM1			15:38			1.0	2	25.4 26.7	7.8	30.4 24.5	5.8 7.0	83.6 99.9	10.1 7.9	23 28	3.8		
		TCE-WQMI	Cloudy	Calm	15:38	8.7	Surface	1.0	2		7.9	24.5	7.0	99.9	7.9	28	+		
							Middle	4.4	1	26.4	7.9	25.3	6.6	94.5	8.5	4.0	6.8	9.2	3.5
									2	26.4	7.9	25.4	6.6	94.6 90.3	8.5	3.7		9.2	3.5
							Bottom	7.7	1 2	26.1 26.1	8.0	27.6 27.6	6.3	90.4	11.2	4.1	6.3		
	ŀ	TCE-WQM2a	Cloudy	Moderate	16:16	7.7	Surface	1.0	1	26.4	7.9	24.2	7.0	99.0	8.2	2.8			+
									2		7.9	24.2	7.0	99.0	8.2	2.7	6.8		
							Middle	3.9	1 2		7.9	24.5 24.5	6.6 6.6	94.2 94.2	8.4 8.4	2.9 3.4	-	8.4	3.3
							Bottom	6.7	1		7.8	25.8	6.3	90.5	8.6	4.4	6.3		
									2	26.2	7.8	25.8	6.3	90.6	8.6	3.8	0.3		
		TCE-WQM26	Cloudy	Moderate	16:30	12.2	Surface	1.0	1 2	26.6 26.6	7.9	23.9 23.9	6.8	97.0 97.0	8.1 8.2	23 20			
							Middle	6.1	1		7.8	25.4	61	87.6	10.2	2.9	6.5		
									2		7.8	25.4	6.1	87.5	10.1	3.1		10.0	3.4
							Bottom	11.2	1	26.3 26.3	7.8	25.6 25.6	6.0	86.5 86.5	11.8 11.8	5.2 4.8	6.0		
	1	TCE-WQM3A	Cloudy	Calm	16:04	4.5	Surface	1.0	1	26.7	7.9	23.5	7.4	105.1	8.3	3.1			+
									2	26.7	7.9	23.5	7.4	104.8	8.3	3.3	7.4	9.2	4.0
							Bottom	3.5	1 2		7.9	25.0 25.0	6.9	98.1 98.3	10.1	4.6 4.8	6.9		-
	ł	TCE-WQM4	Cloudy	Calm	15:52	4.6	Surface	1.0	1		7.9	23.8	7.2	98.3 101.7	10.1	4.8 3.7			+-
			,						2	26.6	7.9	23.8	7.2	101.7	11.0	3.7	7.2	12.1	3.5
							Bottom	3.6	2	26.4 26.4	7.8	24.9 24.9	6.3	89.8 89.9	13.4 13.2	3.3 3.2	6.3		-
24-05-2019	Mid-Flood	TCE-C1	Cloudy	Moderate	10:45	8.6	Surface	1.0	1	26.2	7.9	25.7	6.5	92.7	8.7	2.9			+-
			,						2	26.2	7.9	25.7	6.5	92.7	8.4	3.2	6.2		
							Middle	43	1 2		7.9 7.9	28.8 28.8	5.9 5.9	85.4 85.4	11.9 12.0	3.9 3.5		13.4	3.6
							Bottom	7.6	1		7.9	29.8	5.8	84.0	19.7	4.1	5.8		
									2	25.7	7.9	29.8	5.8	84.1	19.9	4.2	5.8		
		TCE-C2	Cloudy	Moderate	8:39	13.7	Surface	1.0	1 2	26.1 26.1	7.8	25.9 25.9	6.2	88.1 88.1	7.5 7.5	3.6 3.9	4		
							Middle	6.9	1	26.0	7.7	27.6	5.7	81.6	7.8	3.5	5.9		
									2		7.7	27.6	5.7	81.6	7.8	3.8		7.8	3.7
							Bottom	12.7	2		7.8	29.4 29.4	5.6 5.6	80.7 80.7	8.0 8.0	3.8 3.5	5.6		
	1	TCE-WQM1	Cloudy	Calm	9:57	8.0	Surface	1.0	1		7.9	23.7	6.9	97.9	8.9	3.2			+
									2	26.5	7.9	23.7	6.9	97.9	8.9	2.9	6.8		
							Middle	4.0	1 2		7.9 7.9	23.8 23.8	6.7 6.7	95.3 95.3	8.7 8.7	32 33		8.7	3.2
							Bottom	7.0	1		7.9	24.2	6.4	90.5 91.6	8.4	3.2		+	
									2	26.4	7.8	24.2	6.4	91.5	8.4	3.4	6.4		
		TCE-WQM2a	Cloudy	Moderate	9:20	7.0	Surface	1.0	1 2	26.5 26.5	7.9	22.6 22.6	6.9 6.9	96.6 96.6	7.8 7.8	1.1 1.0			T
							Middle	3.5	1	26.4	7.9	23.8	6.7	95.3	8.0	1.6	6.8		
									2	26.4	7.9	23.8	6.7	95.4	8.0	1.9		8.2	1.5
							Bottom	6.0	1 2	26.4 26.4	7.9	24.4 24.4	6.4	90.9 90.8	8.9 8.9	1.7 1.6	6.4		
	1	TCE-WQM26	Cloudy	Moderate	9:06	11.7	Surface	1.0	1		7.8	23.2	6.4	90.5	7.7	1.5			+
									2		7.8	23.2	6.4	90.5	7.7	1.7	6.3		
							Middle	5.9	1 2	26.5	7.8	23.9	6.1	87.0	8.0	21	0.3	8.2	2.2
			1	1	1	1	Bottom	10.7	2		7.8	23.9 28.9	6.1 5.5	87.0 78.6	8.0 8.8	23 26	+	1	1
									2	25.7	7.8	28.9	5.5	78.6	8.8	2.9	5.5		
	ļ	TCE-WQM3A	Cloudy	Calm	9.34	4.4	Surface	1.0	1		7.9	23.7	6.8	96.9	8.4	2.8	6.8		
							Bottom	3.4	2		7.9	23.7 24.5	6.8	97.0 95.6	8.5 9.2	3.3 2.6		8.8	2.9
			l	1	1	1			2	26.5	7.8	24.5	6.7	95.8	9.2	3.0	6.7	1	1
	}	TCE-WQM4	Cloudy	Calm	9:45	4.5	Surface	1.0	1	26.4	7.9	23.6	6.8	96.5	8.0	2.4	6.8		
		TCE-WQM4	Cloudy	Calm	9.45	4.5	Surface	3.5	1 2 1	26.4	7.9 7.9	23.6 23.6 24.2	6.8 6.8 6.7	96.5 96.4 95.2	8.0 8.1 9.3	2.4 2.4 4.1	6.8	8.7	3.3

																1		Depth-averaged	
Date	Tide	Station	Weather Condition	Sea Condition	Sampling Time	Water Depth (m)	Water Level	Sampling depth (m)	Replicate	Water Temperature (°C)	ptt	Salinity (ppt)	Dissolved Oxygen (DO) (mg/L)	DO Saturation (%)	Turbidity (NTU)	Suspended Solids (SS) (mg/L)	DO (mg/L)	Turbidity (NTU)	SS (mg/L)
27-05-2019	Mid-116	TCE-C1	Rainy	Rough	9.21	8.0	Surface	1.0	1 2	26.2	5.0 5.0	20.0	7.0 7.0	96.8	1.8	3.0 2.9			
							Middle	4.0	î	26.1	5.0	22.6	6.7	94.3	2.7	2.8	6.9		2.4
									2	26.1	5.0	22.6	6.7	94.3	2.7	3.4		2.1	4.4
							Settem	7.0	1 2	25.9 25.9	7.9	23.8	6.6	93.2 93.1	2.2 1.2	43	6.6		
	ŀ	TCE-C2	Rainy	Rough	6:58	14.5	Surface	1.0	1	26.5	7.9	23.8	6.6	93.4	1.4	3.8 2.1	_		+
									2	26.5	7.9	22.9	6.6	93.0	1.4	2.4	6.5		
							Middle	7.3	1	26.4	7.9	24.7	6.4	91.7	2.2	2.2	6.5	2.2	2.2
									2	26.4	7.9 7.8	24.7	6.4	91.7	2.2	2.2		-	
							Bottom	13.5	1 2	26.3 26.3	7.8	25.2 25.2	6.4	91.2 91.3	3.1 3.1	2.0 2.3	6.4		
	1	TCE-WQM1	Rainy	Rough	817	9.5	Surface	1.0	î	26.7	5.0	21.1	6.8	95.6	2.2	2.0			+
				_					2	26.6	5.0	21.1	6.5	95.5	2.3	23	6.7		
							Middle	4.9	1	26.6 26.6	7.9	21.9	67	93.9 93.8	2.2	3.0	-	2.6	3.0
							Bottom	8.8	2	26.6	7.9	21.9	6.7	93.8 92.6	2.2 3.3	3.1 3.7			
							pottom	8.8	2	26.6	7.9	22.6	6.6	92.6	3.3	3.8	6.6		
	Ì	TCE-WQM2a	Rainy	Rough	7.41	7.2	Surface	1.0	1	26.7	5.0	21.7	6.9	96.6	2.4	0.8			+
									2	26.7	5.0	21.7	6.9	96.6	2.4	1.0	6.8		
							Middle	3.6	1 2	26.6	5.0	23.1	67	94.9 94.9	3.2 3.3	13 14	_	3.6	1.2
							Betteen	6.2	1	26.5	7.9	24.6	65	92.1	5.2	1.2	_		
									2	26.5	7.9	24.6	6.5	92.0	5.2	1.3	6.5		
	Ī	TCE-WQM2b	Rainy	Rough	7:28	9.5	Surface	1.0	1	26.7	5.0	19.6	7.0	97.4	1.0	23			
									2	26.7	5.0	19.6	7.0	97.4	1.1	2.1	7.0		
							Middle	4.9	1 2	26.7	5.0	19.8 19.8	6.9	96.7 96.7	2.4 2.5	2.9 3.2	_	3.0	3.0
							Bettem	8.8	1	26.7	7.9	70.3	69	96.1	5.4	3.9	6.9		
									2	26.7	7.9	20.3	6.9	96.1	5.5	3.6	6.9		
	Ì	TCE-WQM5A	Rainy	Rough	7:52	4.6	Surface	1.0	1	26.6	7.9	22.8	6.5	91.9	3.8	1.8	6.5		1
							Bottom	3.6	2	26.6 26.6	7.9	22.8	65	91.9 91.0	3.9 5.6	23 32	_	4.7	2.7
							notion	3.6	2	26.6	7.9	22.6	65	91.9	5.6	34	6.5		
	ŀ	TCE-WQM4	Rainy	Rough	8:04	4.0	Surface	1.0	1	26.5	5.0	21.9	6.8	95.4	2.9	7.5	6.8		+
				_					2	26.5	5.0	21.9	6.5	95.4	2.0	6.7	6.8	3.2	15.5
							Bottom	3.0	1	26.5	7.9	23.0	67	94.7	3.4	23.7	6.7	***	13.3
27-05-2019	Mid-Flood	TCE-C1	Rainy	Rough	11:06	7.5	Surface	1.0	2	26.5 26.1	7.9 8.0	20.2	7.0	94.6 96.3	3.4 1.2	24.2 2.5	_		+
22-00-0019	ALL PILLE	icirci	Name y	Acade .	11.00	1.5	Janace	1.0	2	26.1	5.0	20.2	6.9	96.1	1.2	21	7		
							Middle	3.8	1	26.1	5.0	22.5	6.5	95.0	3.0	2.2	6.9	2.6	2.2
									2	26.1	5.0	22.5	6.5	95.0	2.0	2.0		2.0	
							Bottom	6.5	1 2	25.9 25.9	5.0	23.3	67	945 945	3.4 3.5	2.2	6.7		
	ŀ	TCE-C2	Rainy	Rough	13:10	15.6	Surface	1.0	1	26.5	5.0	19.7	7.0	97.1	3.7	22	_		+
									2	26.5	5.0	19.7	7.0	97.1	3.7	1.9	7.0		
							Middle	7.8	1	26.3	5.0	20.7	6.9	96.6	3.1	2.2	7.0	3.5	2.1
							Bottom	14.6	2	26.3 26.3	5.0 5.0	20.8	69	96.6 96.5	3.1 3.7	2.0 2.0			
							notion	14.0	2	26.3	5.0	21.1	69	965 965	3.7	2.0	6.9		
	ŀ	TCE-WQM1	Rainy	Rough	11:53	8.9	Surface	1.0	1	26.4	5.0	21.3	67	94.0	3.8	2.3			+
1									2	26.4	5.0	21.3	6.7	94.0	3.8	2.1	6.7		1
1 1					1		Middle	4.5	1	26.3	7.9	21.9	67	94.1	1.7	2.7		2.9	2.8
1					1		Betteen	7.9	2	26.3 26.3	7.9	21.9 22.6	6.6	94.0 93.2	1.7	2.9 3.4	+		1
1					1				2	26.3	7.9	22.6	6.6	93.2	3.3	32	6.6		1
1	İ	TCE-WQM2a	Rainy	Rough	12:29	7.5	Surface	1.0	1	26.5	8.0	21.8	6.9	96.5	2.2	3.1			1
1					1		Middle	3.9	2	26.5 26.3	5.0 5.0	21.8	6.9	965 953	2.2 3.3	2.8 3.2	6.8		1
							Middle	.59	7	26.3	5.0	22.3	6.5	95.2	3.4	3.2	-	2.3	3.1
							Bottom	6.5	î	263	5.0	22.5	6.5	95.1	1.4	3.2	6.8		
1 1									2	26.3	7.9	22.5	6.5	95.1	1.5	3.4	6.8		1
1	Ì	TCE-WQM2b	Rainy	Rough	12:42	10.4	Surface	1.0	1	26.6	5.0	17.3	7.2	98.6	2.0	1.8	4		1
					1		Middle	5.2	2	26.6 26.4	5.0 7.9	17.3	7.2 6.9	98.6 94.9	2.0 2.5	22	7.0		1
					1				2	26.4	7.9	18.7	6.9	94.6	2.5	2.4	-1	2.9	2.2
ı I					1		Betteen	9.4	1	26.3	7.9	21.2	6.7	93.9	4.2	2.1	6.7		1
									2	263	7.9	21.2	6.7	93.9	4.2	2.3	6.7		
		TCE-WQM3A	Rainy	Rough	12:15	3.2	Surface	1.0	1	263	5.0	21.9	6.7	94.1	2.5	1.8	6.7		1
1					1		Bottom	22	1	26.3 26.3	5.0 7.9	21.9	6.7 6.8	94.1 95.1	2.5 3.9	2.2 2.9	+	3.2	2.4
					1				2	26.3	7.9	21.5	6.8	95.2	2.9	27	6.5		1
	İ	TCE-WQM4	Rainy	Rough	12:05	3.6	Surface	1.0	1	26.3	8.0	21.5	6.5	94.7	2.9	1.9	6.5		1
			-	_	1				2	26.3	5.0	21.5	6.5	947	2.0	2.0		2.8	2.4
					1		Settem	2.6	1 7	26.2 26.2	7.9	22.3 22.3	67	943	2.5 2.6	2.8	6.7		1

	Tide	Station	Weather Condition	Sea Condition	Sampling Time	Water Depth (m)	Water Level	Sampling depth (m)	Replicate	Water Temperature (°C)	ptt	Salinity (ppt)	Dissolved Oxygen (DO) (mg/L)	DO Saturation (%)	Turbidity (NTU)	Suspended Solids (SS) (mg/L)	DO (mg/L)	Depth-averaged Turbidity (NTU)	SS (mg/L)
29-05-2019	Mid-Ebb	TCE-C1	Cloudy	Moderate	11:37	8.6	Surface	1.0	1	26.8	5.0		6.5	92.9	4.5	2.1			
							Middle	43	2	26.8 26.8	5.0 5.0	24.1 24.4	6.5 6.5	92.9 92.6	4.7 4.5	2.3 3.6	6.5		
							Middle	4.3	2	26.8	5.0		63	92.6	4.5	3.6	_	5.8	3.9
							Settem	7.6	1	26.6	5.0	26.7	6.2	89.1	7.8	5.4			
									2	26.6	5.0		6.2	89.1	7.8	6.1	6.2		
	ſ	TCE-C2	Cloudy	Moderate	9:31	13.6	Surface	1.0	1	26.4	7.9		6.5	91.1	3.5	2.0			
							Middle	6.8	2	26.4 26.4	7.9	22.6 22.6	6.5 6.4	91.2 90.5	3.5 3.5	2.5 1.8	6.4		
							Middle	0.5	2	26.4	7.9	22.6	64	90.5	3.5	1.5	_	3.6	1.9
							Settem	12.6	1	26.2	7.9		6.1	86.7	2.9	1.6			
									2	26.2	7.9		6.1	86.8	2.9	1.8	6.1		
	- 1	TCE-WQM1	Cloudy	Calm	10:50	8.4	Surface	1.0	1	26.4	7.9		6.7	91.2	5.1	3.2			
							Middle	4.2	2	26.4 26.4	7.9	17.1 17.5	6.7	92.2 90.6	5.1 5.3	3.4 3.4	6.6		
							Middle	4.2	2	26.4	7.9	17.5	6.6	90.5	5.3	3.4	_	5.3	3.5
							Bottom	7.4	î	26.4	5.0	18.1	63	80.9	5.3	43	_		
									2	26.4	5.0	18.1	6.5	90.0	5.3	3.8	6.5		
	ì	TCE-WQM2a	Cloudy	Moderate	10:14	6.5	Surface	1.0	1	26.5	7.9		6.7	92.6	5.0	4.0			
									2	26.5	7.9		6.7	92.6	5.0	3.8	6.6		
							Middle	3.4	1 2	26.5 26.5	7.9	19.7 19.7	6.6 6.6	91.6 91.5	5.0 5.1	42 44		5.2	4.4
							Betteen	5.8	1	265	7.9		63	915	5.5	4.9	_		
							Detroit	3.0	2	26.5	7.9	20.9	65	90.5	5.5	5.3	6.5		
	ŀ	TCE-WQM2b	Cloudy	Moderate	10:01	10.6	Surface	1.0	1	26.7	7.9		6.8	94.0	4.6	4.4			
									2	26.7	7.9	18.8	6.5	94.0	4.6	3.9	6.7		
							Middle	5.3	1	26.8	7.9	20.0	6.7	955	4.3	4.1	4.7	4.4	4.0
							Settem		2	26.8	7.9	20.0	6.7	93.5 93.0	4.3	3.6			
							Bottom	9.6	2	26.8	7.9	20.8	6.6	93.0 93.1	4.4	3.8	6.6		
	ŀ	TCE-WQM3A	Cloudy	Calm	10:26	4.2	Surface	1.0	1	26.6	7.9		5.9	93.1 82.7	8.4	9.2	_		_
		100.00							2	26.6	7.9		5.9	82.7	8.4	8.9	5.9		
							Bottom	3.2	1	26.5	7.9	22.7	5.6	79.3	13.0	14.0	5.6	10.7	11.5
									2	26.5	7.9	22.6	5.6	79.4	13.1	13.8	5.6		
		TCE-WQM4	Cloudy	Calm	10:37	3.9	Surface	1.0	1	26.4	7.9		6.8	93.0	5.3	3.6	6.8		
							Bottom	2.9	1	26.4 26.5	7.9 7.9		6.5	93.0 94.4	5.3 5.1	3.9 3.2	_	5.2	3.4
							noticen	29	2	265	7.9		6.5	94.4	5.1	3.2	6.8		
29-05-2019	boothists	TCE-C1	Cloudy	Moderate	13:49	8.8	Surface	1.0	î	26.4	5.0	26.7	63	91.4	6.0	42	_		_
									2	26.4	5.0	26.7	6.3	91.4	6.0	4.1	6.3		
							Middle	4.4	1	26.3	5.0	26.8	6.3	92.0	6.1	4.9	6.1	6.1	4.6
									2	26.3	5.0	26.8	6.3	92.0	6.1	4.7			
							Betteen	7.8	1 2	26.3 26.3	5.0		63	91.0 91.1	6.3	47	6.3		
	ŀ	TCE-C2	Cloudy	Moderate	16:01	13.8	Surface	1.0	1	26.1	5.0	24.7	64	90.8	4.7	19	_		_
		ICIACI	Consuly	- ALLOWA	200.004	1309	Juliace	1.0	2	26.1	5.0	24.7	6.4	90.8	4.7	3.6	-		
							Middle	6.9	1	26.2	5.0	23.4	6.6	93.4	2.9	2.7	6.5	4.5	3.4
									2	26.2	5.0		6.6	93.3	4.0	2.9		4.3	2.4
							Settem	12.8	1	26.0	5.0	25.6	6.2	38.6	4.9	3.6	6.2		
		mor		Calm	1436	8.3		1.0	2	26.0 26.1	5.0	25.6	6.2	88.7 95.6	4.9 5.5	3.6 3.6			
		TCE-WQM1	Cloudy	Carm	1436	8.3	Surface	1.0	2	26.1	5.0	20.1	69	95.6	5.5	4.0	-		
							Middle	4.2	î	26.1	5.0	20.3	69	95.3	5.6	19	6.9		
	- 1		1	l	l	1			2	26.1	5.0	20.3	6.9	95.3	5.7	3.6		5.7	3.8
			1	1	1	1	Bottom	7.3	1	263	5.0	18.5	7.0	95.8	5.9	4.1	7.0		1
	ļ								2	26.3	5.0		7.0	95.9	5.9	3.8	7.0		1
	- 1	TCE-WQM2a	Cloudy	Moderate	15:13	7.0	Surface	1.0	1 2	26.2 26.2	5.0 5.0	20.7	6.7	93.0	6.6	4.8	-1		
	- 1		1	l	l	1	Middle	3.5	1	26.3	5.0	20.8	6.7	92.8	6.7	5.1	6.7		
			1	1	1	1		T -	2	26.3	5.0	20.8	6.7	92.8	6.7	6.2	-1	7.5	6.6
							Bottom	6.0	1	26.3	5.0	21.4	6.6	92.2	9.4	8.6	6.6		
									2	26.3	5.0	21.4	6.6	92.6	9.5	9.0	0.0		
		TCE-WQM2b	Cloudy	Moderate	15:25	11.5	Surface	1.0	1	26.2	5.0	22.5	6.6	92.5	4.2	2.6			1 -
					l	1	Middle	5.9	2	26.2 26.3	5.0	22.5 22.6	6.6 6.5	92.5 92.7	4.2 4.2	3.2 2.8	6.6		
						1	Middle	27A	1 2	26.3	7.0		63	917 917	4.2	2.8	-1	4.5	3.2
							Bottom	10.8	î	26.2	5.0		63	91.8	5.2	3.6	+		1
							notion		2	26.2	5.0	22.5	6.5	91.8	5.2	4.1	6.5		
		TCE-WQM5A	Goody	Calm	15.02	4.7	Surface	1.0	1	26.3	5.0	16.4	6.5	91.9	8.1	6.5	_		-
		TCE-WQM3A	Goody	Calm	15/02	47	Surface	1.0	1 2	26.3 26.3	5.0 5.0	16.4 16.4	6.5 6.5	91.9 91.8	8.1 8.1	6.5 6.8	6.5	75	66
	•	TCE-WQM3A	Goody	Calen	1542	47			1 2 1	263 263 263	5.0 5.0	16.4 16.4 20.8	6.5 6.5	91.9 91.8 90.7	8.1 8.1 6.9	65 68 63	_	7.5	6.6
							Surface Bottom	1.0	1 2 1 2	263 263 263 263	5.0 5.0 5.0	16.4 16.4 20.5 20.5	6.5 6.5 6.5	91.9 91.8 90.7 90.8	8.1 8.1 6.9 6.9	65 68 65 65	6.5	7.5	6.6
		TCE-WQMIA TCE-WQMI	Cloudy	Calm	15:02	47	Surface	1.0	1 2 1 2	263 263 263 263 263 262	5.0 5.0 5.0 5.0	16.4 20.8 20.8 20.2	6.5 6.5 6.5 6.5 6.7	91.9 91.8 90.7 90.8 92.7	8.1 8.1 6.9 6.9 7.6	6.5 6.8 6.5 6.5	6.5		
							Surface Bottom	1.0	1 2 1 2	263 263 263 263	5.0 5.0 5.0	16.4 16.4 20.5 20.5	6.5 6.5 6.5	91.9 91.8 90.7 90.8	8.1 8.1 6.9 6.9	65 68 65 65	6.5	7.5 7.3	6.6

Date																	_	Dark	
	Tide	Station	Weather Condition	Sea Condition	Sampling Time	Water Depth (m)	Water Level	Sampling depth (m)	Replicate		pH S	ialinity (ppt)	Dissolved Oxygen (DO) (mg/L)	DO Saturation (%)	Turbidity (NTU)	Suspended Solids (SS) (mg/L)	DO (mg/L)	Depth-averaged Turbidity (NTU)	SS (mg/L
31-05-2019	Mid-Ebb	TCE-C1	Raimy	Moderate	12:49	8.5	Surface	1.0	1		8.0	21.0	6.9	96.4	3.5	1.1			T
							Middle	4.3	1		8.0	21.0 21.1	6.9	96.4 96.0	3.5 3.5	1.4	6.9		
									2	26.2	8.0	21.1	6.9	95.9	3.5	1.5		3.9	1.3
							Bottom	7.5	- 1		7.9	23.1	6.6	92.3	4.8	1.2	6.6		
		TCE-C2	Cloudy	Moderate	10:40	13.4	Surface	1.0	2		7.9	23.1 23.1	6.6	92.4 93.5	4.9 4.1	1.5 2.9			
		ICE-C2	Cionay	MOGETARE	10540	13.4	Surrace	1.0	2		7.9	23.1	6.6	93.5	4.1	2.7			
							Middle	6.7	1		7.9	23.1	6.7	93.7	4.1	2.3	6.6	3.8	2.7
									2	263	7.9	23.1	6.7	93.7	4.0	2.2		3.8	2.7
							Bottom	12.4	1 2		7.9	23.8 23.8	6.6	92.9 92.9	3.2 3.2	3.1 2.8	6.6		
	1	TCE-WQM1	Cloudy	Calm	12:00	8.2	Seeface	1.0	1		8.0	22.8	6.5	92.6	5.0	3.0			+-
									2		8.0	22.8	6.5	92.6	5.0	2.6	6.6		
							Middle	4.1	1		8.0	22.8	6.6	93.1	4.7	2.9	6.6	5.4	3.1
							Bottom	7.2	1		8.0	22.8 23.2	6.6	93.1 91.8	4.7 6.5	3.3		-	
							bonom	7.2	2	26.6	8.0	23.2	6.5	91.9	6.5	3.2	6.5		
	ŀ	TCE-WQM2a	Cloudy	Moderate	11:25	6.5	Surface	1.0	1		7.9	23.0	6.4	90.6	43	2.8			+
									2		7.9	23.0	6.4	90.6	4.3	3.2	6.4		
							Middle	3.3	1		7.9	23.1	6.4	90.0	4.2	2.9	1	4.9	3.1
							Bottom	5.5	2		7.9	23.1 22.6	6.4	90.0 89.9	4.2 6.2	3.4			
							DOMONI	3.3	2		7.9	22.6	6.4	89.9	6.3	3.0	6.4		
	Ì	TCE-WQM2b	Cloudy	Moderate	11:13	10.3	Surface	1.0	1	26.6	7.9	18.4	6.5	90.1	3.8	2.0			_
									2	26.6	7.9	18.3	6.5	90.1	3.8	2.3	6.5		
							Middle	5.2	1 2		7.9	18.4 18.4	6.5	90.5 90.5	3.9 3.9	2.3 2.1		3.9	2.7
							Bottom	9.3	1		8.0	18.6	6.7	92.0	4.2	3.4			
									2	26.6	8.0	18.6	6.7	92.1	4.2	4.2	6.7		
	Ì	TCE-WQM3A	Cloudy	Calm	11:37	4.0	Surface	1.0	1		7.9	23.0	6.1	86.0	5.3	3.4	6.1		
							_		2	26.4	7.9	23.0	6.1	86.1	5.3	3.6		5.8	7.1
							Bottom	3.0	1 2	26.4	7.9	23.1	62	87.1 87.2	6.3	10.6	6.2		
	ŀ	TCE-WQM4	Cloudy	Calm	11:48	3.8	Surface	1.0	1		7.9	23.1	6.5	92.4	4.9	3.2			+
									2		7.9	23.1	6.5	92.4	4.9	2.9	6.5	5.4	5.6
							Bottom	2.8	1		7.9	23.1	6.5	91.8	5.8	8.2	6.5	3.4	3.0
31-05-2019	Mid-Flood	TCE-C1	Rainy	Moderate	15:42	8.7	Surface	1.0	2		7.9 8.0	23.1 22.0	6.5	91.9 95.8	5.8 3.7	8.1 1.4			+
31-03-2019	MINI-T NOU	rener	Namy	Moderate	13742	6.5	- June 1800	1.00	2	26.5	8.0	22.0	6.8	95.8	3.7	1.8	-		
							Middle	4.4	1	26.6	8.0	22.1	6.8	96.3	4.3	1.6	6.8	4.0	1.7
									2		8.0	22.1	6.8	96.3	4.3	1.1		4.0	1.7
							Bottom	7.7	1 2		7.9	22.4 22.4	6.7 6.7	94.6 94.6	4.0	2.4 2.1	6.7		
	-	TCE-C2	Cloudy	Moderate	17:41	13.5	Surface	1.0	1		7.9	23.4	6.3	94.6 89.0	4.0	2.1	-		+-
									2		7.9	23.4	6.3	89.0	4.4	2.6	6.3		
							Middle	6.8	1	26.0	7.9	23.4	6.4	89.3	4.3	1.5	6.3	4.6	1.9
								12.5	2		7.9	23.4	6.4	89.3 89.0	4.3 5.2	1.9		4	
							Bottom	12.5	2		7.9	24.3	63	89.0 89.3	5.2	1.8	6.3		
	1	TCE-WQM1	Cloudy	Calm	16:24	8.3	Surface	1.0	1		8.0	20.4	7.1	98.5	4.7	3.0			+
									2	26.5	8.0	20.4	7.1	98.5	4.7	3.1	7.1		
							Middle	4.2	2		8.0	20.1	7.0	98.0 98.0	4.5	3.0	4	5.1	3.4
						1	Bottom	7.3	2		8.0	20.1	7.0 6.8	98.0 95.5	4.6 6.1	3.4 4.0	+	1	1
									2	26.3	8.0	22.2	6.8	95.5	6.1	3.8	6.8	1	
	ı	TCE-WQM2a	Cloudy	Moderate	17:00	6.8	Surface	1.0	1		7.9	21.5	6.6	92.2	4.2	2.2			1
						1			2		7.9	21.5	6.6	92.2	4.2	2.1	6.6	1	1
						1	Middle	3.4	2		7.9	21.6 21.6	6.6	92.5 92.5	4.5 4.6	2.5 2.1	4	5.3	2.3
							Bottom	5.8	1		7.9	21.7	6.6	92.1 92.1	7.2	2.1	+	1	1
						1			2	26.3	7.9	21.7	6.6	92.1	7.1	2.8	6.6	1	1
	i	TCE-WQM2b	Cloudy	Moderate	17:11	10.8	Surface	1.0	1 2		7.9	21.7	63	87.7 87.7	4.6 4.7	1.6 1.3	4		
							Middle	5.4	1		7.9	21.7	6.3	87.7 89.5	4.7	1.3	6.3	1	
							malche	3.4	2		7.9	21.7	6.4	89.5	4.4	1.5	+	5.0	1.5
						1	Bottom	9.8	1	26.2	7.9	22.6	6.2	87.1	6.0	1.8	6.2	1	1
	Į.								2		7.9	22.6	6.2	87.1	6.0	1.3	0.2		
		TCE-WQM3A	Cloudy	Moderate	16:48	4.5	Surface	1.0	1 2	26.2	7.9	21.7	6.5	91.3	5.7	3.6	6.5	1	
						1	Bottom	3.5	2	26.2 26.2	7.9	21.7	6.5	91.3 92.2	5.6	3.2 4.8		9.4	3.9
						1			2		8.0	21.7	6.6	92.2	13.1	4.0	6.6	1	1
	ı	TCE-WQM4	Cloudy	Calm	16:37	4.3	Surface	1.0	1		8.0	21.4	6.6	92.6	5.3	3.2	6.6		1
		l			1	1	Bottom	3.3	2		8.0	21.4	6.6	92.6 92.0	5.3 8.7	2.6 2.4	0.0	7.0	2.7

Annex G4

Event and Action Plan for Water Quality

Annex G4 Event and Action Plan for Water Quality

Erront	Action						
Event	ET	IEC	ER	Contractor			
Action level exceedance for	1. Inform IEC, Contractor and ER;	1. Discuss with ET, ER and	1. Discuss with IEC, ET and	1. Identify source(s) of impact;			
one sampling day	Check monitoring data, all plant, equipment and	Contractor on the implemented mitigation measures;	Contractor on the implemented mitigation measures;	2. Inform the ER and confirm notification of the non-compliance in writing:			
	Contractor's working methods;	2. Review proposals on remedial	2. Make agreement on the remedial	3. Rectify unacceptable practice;			
	and	measures submitted by Contractor	-	4.Check all plant and equipment;			
	3. Discuss remedial measures	and advise the ER accordingly;	3. Supervise the implementation of	Consider changes of working methods;			
	with IEC and Contractor and ER.	and 3. Review and advise the ET and ER	agreed remedial measures.	6. Discuss with ER, ET and IEC and purpose remedial measures to IEC and ER; and			
	LK.	on the effectiveness of the		7. Implement the agreed mitigation			
		implemented mitigation measures.		measures.			
Action level exceedance for more than one consecutive	Repeat in-situ measurement on next day of exceedance to	1. Discuss with ET, Contractor and ER on the implemented mitigation		 Identify source(s) of impact; Inform the ER and confirm notification of 			
sampling days	confirm findings;	measures;	mitigation measures;	the non-compliance in writing;			
	2. Inform IEC, contractor and ER;3. Check monitoring data, all plant, equipment and	Review the proposed remedial measures submitted by Contractor and advise the ER accordingly;	3. Discuss with ET, IEC and	consider changes of working methods;			
	Contractor's working methods; 4. Discuss remedial measures with IEC, contractor and ER 5. Ensure remedial measures are implemented	and 3. Review and advise the ET and ER on the effectiveness of the implemented mitigation measures.	Contractor on the effectiveness of the implemented remedial measures.	5. Discuss with ET, IEC and ER and submit proposal of remedial measures to ER and IEC within 3 working days of notification; and6. Implement the agreed mitigation measures.			

ENVIRONMENTAL RESOURCES MANAGEMENT

CIVIL ENGINEERING AND DEVELOPMENT DEPARTMENT

Event			Action	
Event	ET	IEC	ER	Contractor
Limit level exceedance for one sampling day	 Repeat measurement on next day of exceedance to confirm findings; Inform IEC, contractor and ER; Rectify unacceptable practice; Check monitoring data, all plant, equipment and Contractor's working methods; Consider changes of working methods; Discuss mitigation measures 	1. Discuss with ET, Contractor and ER on the implemented mitigation measures; 2. Review the proposed remedial measures submitted by Contractor and advise the ER accordingly; and 3. Review and advise the ET and ER on the effectiveness of the implemented mitigation measures.	remedial measures; 2. Request Contractor to critically	 Identify source(s) of impact; Inform the ER and confirm notification of the non-compliance in writing; Rectify unacceptable practice; Check all plant and equipment and consider changes of working methods; Discuss with ET, IEC and ER and submit proposal of additional mitigation measures to ER and IEC within 3 working days of notification; and Implement the agreed remedial measures.
Limit level exceedance for more than one consecutive sampling days	3. Discuss mitigation measures with IEC, ER and Contractor; and	 Discuss with ET, Contractor and ER on the implemented mitigation measures; Review the proposed remedial measures submitted by Contractor and advise the ER accordingly; and Review and advise the ET and ER on the effectiveness of the implemented mitigation measures. 	remedial measures; 2. Request Contractor to critically	 Identify source(s) of impact; Inform the ER and confirm notification of the non-compliance in writing; Rectify unacceptable practice; Check all plant and equipment and consider changes of working methods; Discuss with ET, IEC and ER and submit proposal of additional mitigation measures to ER and IEC within 3 working days of notification; and Implement the agreed remedial measures. As directed by the ER, to slow down or stop all or part of the dredging activities until no exceedance of Limit level.

ENVIRONMENTAL RESOURCES MANAGEMENT

CIVIL ENGINEERING AND DEVELOPMENT DEPARTMENT

Annex H

Cumulative Statistics on Exceedances, Environmental Complaints, Notification of Summons and Status of Prosecutions

 Table H1
 Cumulative Statistics on Exceedances

		Total No. recorded in this reporting period	Total No. recorded since project commencement
Air Quality (1-hr TSP)	Action	0	0
	Limit	0	0
Noise	Action	1	22
	Limit	0	0
Water Quality	Action	0	0
	Limit	0	0
Marine Ecology	Action	0	0
	Limit	0	0

Remark:

Table H2 Cumulative Statistics on Complaints, Notifications of Summons and Successful Prosecutions

Reporting Period	Cumulative Statistics					
_	Complaints	Notifications of	Prosecutions			
		Summons				
This Reporting Period (1 – 31 May 2019)	2	0	0			
Total no. received since project commencement	32	0	0			

⁽¹⁾ Exceedances, which are not project related, are not shown in this table.

Annex I

Monitoring Schedule for the Next Reporting Period

Tung Chung New Town Extension (East) Air Quality and Noise Monitoring Schedule (June 2019)

All Quality and Noise Monitoring Ochedule (Julie 2013)						
Sunday	Monday	Tuesdav	Wednesday	Thursday	Fridav	Saturday
						1-Jun
2-Jun	3-Jun	4-Jun	5-Jun	6-Jun	7-Jun	8-Jun
		Air Ossalitas and Naiss				
		Air Quality and Noise				
		Monitoring				
9-Jun	10-Jun	11-Jun	12-Jun	13-Jun	14-Jun	15-Jun
<u>9-Juli</u>	10-3411	TT-JUII	12-Juil	13-3411	14-Juli	13-3011
	Air Quality and Noise					Air Quality and Noise
	Monitoring					Monitoring
16-Jun	17-Jun	18-Jun	19-Jun	20-Jun	21-Jun	22-Jun
	55					
				Air Quality and Noise		
				Monitoring		
				Monitoring		
23-Jun	24-Jun	25-Jun	26-Jun	27-Jun	28-Jun	29-Jun
			Air Quality and Noise			
			Monitoring			
			J			
30-Jun						

Tung Chung New Town Extension (East) Impact Marine Water Quality Monitoring (WQM) Schedule (June 2019)

Sunday	Monday	Tuesday	Wednesday	Thursday	Friday	Saturday
						1-Jun
	1					
2-Jun	3-Jun	4-Jun	5-Jun	6-Jun	7-Jun	8-Jun
	ebb tide 11:15 - 14:45 flood tide 4:27 - 7:57		ebb tide 12:34 - 16:04 flood tide 5:36 - 9:06		ebb tide 14:07 - 17:37 flood tide 6:57 - 10:27	
9-Jun	10-Jun	11-Jun	12-Jun	13-Jun	14-Jun	15-Jun
	ebb tide 5:10 - 8:40 flood tide 10:15 - 13:45		ebb tide 7:38 - 11:08 flood tide 13:23 - 16:53		ebb tide 9:16 - 12:46 flood tide 15:46 - 19:16	
16-Jun	17-Jun	18-Jun	19-Jun	20-Jun	21-Jun	22-Jun
	ebb tide 11:18 - 14:48 flood tide 4:24 - 7:54		ebb tide 12:35 - 16:05 flood tide 5:33 - 9:03		ebb tide 13:51 - 17:21 flood tide 6:45 - 10:15	
23-Jun	24-Jun	25-Jun	26-Jun	27-Jun	28-Jun	29-Jun
	ebb tide 15:49 - 19:00 flood tide 9:02 - 12:32		ebb tide 7:00 - 10:11 flood tide 11:40 - 15:10		ebb tide 8:23 - 11:53 flood tide 14:22 - 17:52	
30-Jun						

Remark:

Pickup time and place of 1st tide: 15 min before tidal window at Sham Tseng pier Pickup time and place of 2nd tide: 15 min before tidal window at Tung Chung pier

Tung Chung New Town Extension (East) Soft Shore Ecological Monitoring Schedule (June 2019)

Cont office Ecological Monitoring Concadic (Gane 2013)						
Sunday	Monday	Tuesday	Wednesday	Thursday	Friday	Saturday
						1-Jun
2-Jun	3-Jun	4-Jun	5-Jun	6-Jun	7-Jun	8-Jun
9-Jun	10-Jun	11-Jun	12-Jun	13-Jun	14-Jun	15-Jun
o dan	10 0411	11 6411	12 5411	10 0011	110011	10 0011
					Soft Shore Monitoring at	
					Tung Chung Bay	
					rung Chung Bay	
16-Jun	17-Jun	18-Jun	19-Jun	20-Jun	21-Jun	22-Jun
10 0411	17 0011	10 0011	10 0411	20 0011	21 0011	22 0dil
	Soft Shore Monitoring at	Soft Shore Monitoring at	Soft Shore Monitoring at			
	Tai Ho Bay	Tung Chung Bay	Tung Chung Bay			
	lai 110 Bay	rung Chung Bay	rung Chung Bay			
23-Jun	24-Jun	25-Jun	26-Jun	27-Jun	28-Jun	29-Jun
20 0011	210011	20 0011	20 0411	27 0011	20 0411	20 0011
30-Jun						